NORTH YORKSHIRE COUNCIL

Polling Districts and Polling Places Review October / November 2023



Recommendations for Polling Districts, Polling Places and Polling Stations – Skipton and Ripon Constituency

Contents

Polling Districts and Polling Places Review	2
Background	2
Polling District and Polling Station Review 2023/24: Including (Acting) Return	~
Aire Valley	
Bentham and Ingleton	5
Boroughbridge and Claro (part of)	7
Gargrave and Malhamdale	9
Glusburn and Sutton-in-Craven	12
Masham and Fountains (Part of)	14
Pateley Bridge and Nidderdale	20
Ripon Minster and Moorside	25
Ripon Ure Bank and Spa	27
Settle and Penyghent	29
Skipton East and South	31
Skipton North and Embsay with Eastby	33
Skipton West and West Craven	35
Washburn and Birstwith	37
Wathvale and Bishop Monkton	40
Wharfedale	44

Polling Districts and Polling Places Review

Background

Within each local authority area, legislation requires councils to carry out reviews of the Polling Districts and Polling Places in that area.

The North Yorkshire Council area is divided into polling districts, with one or more polling districts making up a division, and with a polling place being an area or building within a polling district in which a polling station is situated.

The last full statutory review was held in 2018 with a separate review being carried out by each of the seven former district and borough councils within what is now the North Yorkshire Council area. The Electoral Registration and Administration Act 2013 governs the timings of compulsory reviews. The next compulsory review is due to commence in the 16 month period beginning on 1 October 2023. A council can conduct a review at any time, but it will still have to conduct a full review during the compulsory timeframe.

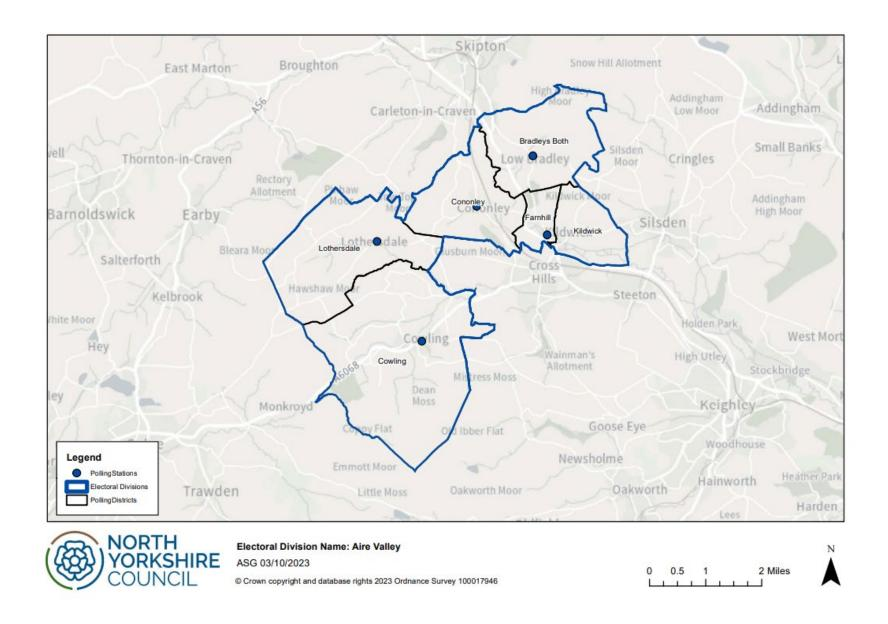
This document has been distributed to local community groups, action groups, disability groups, charities, political parties, Division Councillors, Parish Councils and County Councillors.

The proposals within this document will be consulted on, and comments received will be considered, before final recommendations are made. This process will lead to the publishing of the revised Register of Electors on 1 February 2024.

Polling District and Polling Station Review 2023/24: Including (Acting) Returning Officer's Proposals

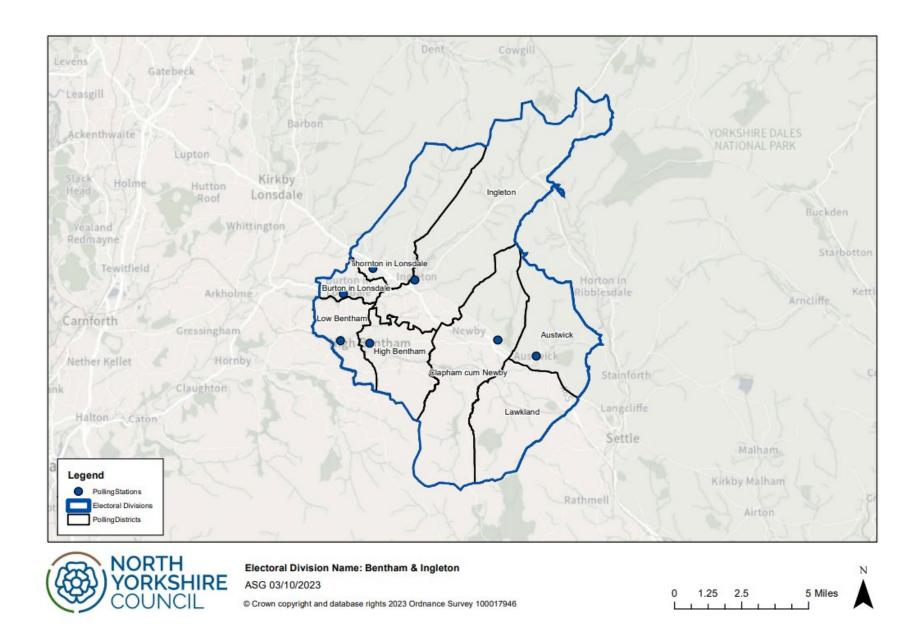
Divisio	Division Name		Aire Valley	/							
Parliamentary Constituency (pre- boundary review)		Skipton and	Skipton and Ripon								
Future P	arliamentary	Constituency	Skipton and	Ripon							
Proposed Polling District 1 February 2024	Polling District at 1 December 2022	Proposed Polling District Name 1 February 2024	Parish (if any)	Polling Place	Disabled access	No of electors	No of Postal voters	Voting in person	(Acting) Returning Officer Recommendation		
SRAA	CRAVL1SR	Bradleys Both	Bradleys Both	Bradley Village Hall	Yes	969	176	793	No change to polling station		
SRAB	CRAVL2SR	Cononley	Cononley	Cononley Village Institute	Yes	1111	187	924	No change to polling station		
SRAC	CRAVL3SR	Farnhill	Farnhill	Kildwick and Farnhill Institute	Yes	374	60	314	No change to polling station		
SRAD	CRAVL4SR	Kildwick	Kildwick	Kildwick and Farnhill Institute	Yes	178	39	139	No change to polling station		
SRAE	CRAVL5SR	Lothersdale	Lothersdale	Lothersdale Village Hall	Yes	453	75	378	No change to polling station		
SRAF	CRCOW1SR	Cowling	Cowling	Cowling Village Hall	Yes	1890	322	1568	No change to polling station		

The arrangements for Aire Valley division are considered to be satisfactory for electors and no changes to the boundaries or polling places are proposed.



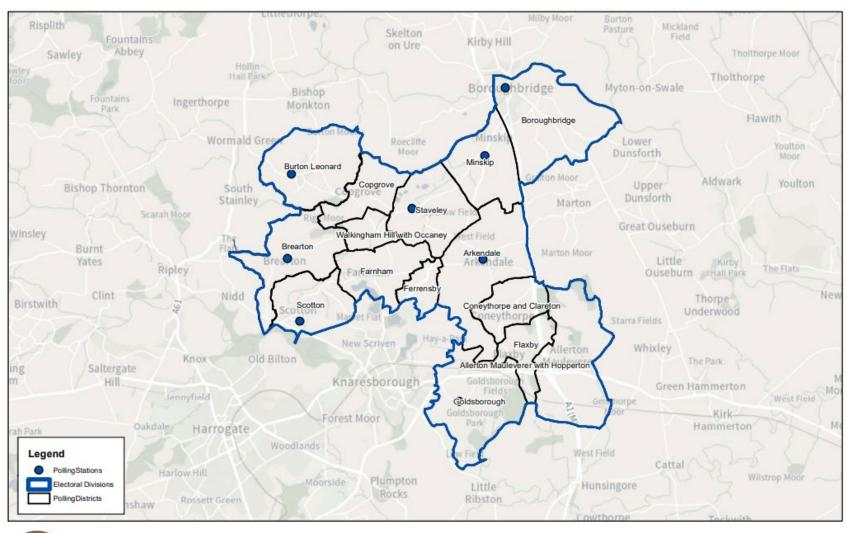
Divisio	Division Name		Benthan	n and Ingleton					
	entary Const y review)	ituency (pre-	Skipton and	Ripon					
Future P	arliamentary	/ Constituency	Skipton and	Ripon					
Proposed Polling District 1 February 2024	Polling District at 1 December 2022	Proposed Polling District Name 1 February 2024	Parish (if any)	Polling Place	Disabled access	No of electors	No of Postal voters	Voting in person	(Acting) Returning Officer Recommendation
SRBA	CRBEN1SR	Burton-In-Lonsdale	Burton-In- Lonsdale	Burton-in-Lonsdale Village Hall	Yes	463	68	395	No change to polling station
SRBB	CRBEN2SR	Bentham (High Bentham Ward)	Bentham	Bentham Town Hall	Yes	1780	233	1547	No change to polling station
SRBC	CRBEN3SR	Bentham (Low Bentham Ward)	Bentham	Low Bentham Victoria Institute	Yes	736	132	604	No change to polling station
SRBD	CRIAC1SR	Austwick	Austwick	Austwick Parish Hall	Yes	407	52	355	No change to polling station
SRBE	CRIAC2SR	Clapham-Cum- Newby	Clapham- Cum-Newby	Clapham Village Hall	Yes	529	103	426	No change to polling station
SRBF	CRIAC3SR	Ingleton	Ingleton	Ingleborough Community Centre	Yes	1726	251	1475	No change to polling station
SRBG	CRIAC4SR	Lawkland	Lawkland	Austwick Parish Hall	Yes	248	65	183	No change to polling station
SRBH	CRIAC5SR	Thornton-In-Lonsdale	Thornton-In- Lonsdale	Westhouse Methodist Church	Yes	268	51	217	Change polling station as building no longer available.

CRIAC5SR - Westhouse Methodist Church is no longer available to be used as a polling station. Suggestions for alternative venues with the parish of Thornton-in-Lonsdale. Alternatives outside of the parish would be Ingleborough Community Centre, Ingleton or Burton-in-Lonsdale Village Hall if no suitable venue within the parish is available.



Division Name			Boroughbridge and Claro (part of)						
Parliamentary Constituency (pre- boundary review)		Skipton and Ripon							
Future Parliamentary Constituency			Harrogate and Knaresborough						
Proposed Polling District 1 February 2024	Polling District at 1 December 2022	Proposed Polling District Name 1 February 2024	Parish (if any)	Polling Place	Disabled access	No of electors	No of Postal voters	Voting in person	(Acting) Returning Officer Recommendation
HKCM	HRWLSSR	Burton Leonard	Burton Leonard	St Leonards Hall	Yes	645	96	549	No change to polling station


The arrangements for this part of Boroughbridge and Claro division are considered to be satisfactory for electors and no changes to the boundaries or polling places are proposed.





Electoral Division Name: Boroughbridge & Claro
ASG 03/10/2023

© Crown copyright and database rights 2023 Ordnance Survey 100017946

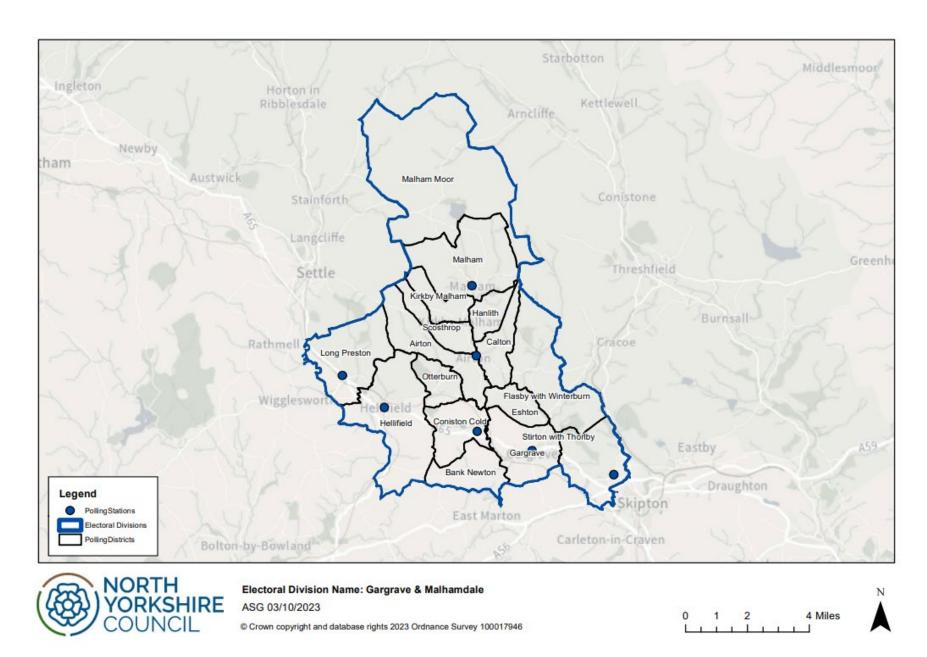


Divisio	Division Name		Gargrave	and Malhamdale					
Parliame: boundary	ntary Constitu v review)	uency (pre-	Skipton and R	lipon					
Future Pa	arliamentary (Constituency	Skipton and R	ipon					
Proposed Polling District 1 February 2024	Polling District at 1 December 2022	Proposed Polling District Name 1 February 2024	Parish (if any)	Polling Place	Disabled access	No of electors	No of Postal voters	Voting in person	(Acting) Returning Officer Recommendation
SRDF	CRGAM1SR	Airton	Airton	Airton Friends Meeting House	Yes	161	35	126	No change to polling station
SRDG	CRGAM2SR	Bank Newton	Bank Newton	Gargrave Village Hall	Yes	43	6	37	No change to polling station
SRDH	CRGAM3SR	Calton	Calton	Airton Friends Meeting House	Yes	54	11	43	No change to polling station
SRDI	CRGAM4SR	Coniston Cold	Coniston Cold	Richard Tottie Memorial Hall	Yes	163	50	113	No change to polling station
SRDJ	CRGAM5SR	Eshton	Eshton	Gargrave Village Hall	Yes	52	12	40	No change to polling station
SRDK	CRGAM6SR	Flasby with Winterburn	Flasby with Winterburn	Gargrave Village Hall	Yes	84	16	68	No change to polling station
SRDL	CRGAM7SR	Gargrave	Gargrave	Gargrave Village Hall	Yes	1448	251	1197	No change to polling station
SRDM	CRGAM8SR	Kirkby Malhamdale (Hanlith)	Hanlith	Malham Village Hall	Yes	26	8	18	No change to polling station
SRDO	CRHLP1SR	Hellifield	Hellifield	The Institute, Hellifield	Yes	1181	191	990	No change to polling station
SRDN	CRGAM9SR	Kirkby Malhamdale	Kirkby Malham	Malham Village Hall	Yes	79	15	64	No change to polling station

		(Kirkby Malham)							
SRDP	CRHLP2SR	Long Preston	Long Preston	Long Preston Village Hall	Yes	615	115	500	No change to polling station
SRDA	CRGAM10SR	Kirkby Malhamdale (Malham)	Malham	Malham Village Hall	Yes	125	27	98	No change to polling station
SRDB	CRGAM11SR	Kirkby Malhamdale (Malham Moor)	Malham Moor	Malham Village Hall	Yes	36	10	26	No change to polling station
SRDC	CRGAM12SR	Otterburn	Otterburn	Airton Friends Meeting House	Yes	32	4	28	No change to polling station
SRDD	CRGAM13SR	Scosthrop	Scosthrop	Airton Friends Meeting House	Yes	48	11	37	No change to polling station
SRDE	CRGAM14SR	Stirlton with Thorlby	Stirlton with Thorlby	Mobile Station at Car Park, White Hills Golf Range	No	167	25	142	No change to polling station

CRGAM14SR – The polling station for this polling district is a motor home and does not have disabled access. Being a motor home allows the presiding officer to easily facilitate voting outside the polling station is required for voters with disabilities. No suitable alternative exists within the polling district.

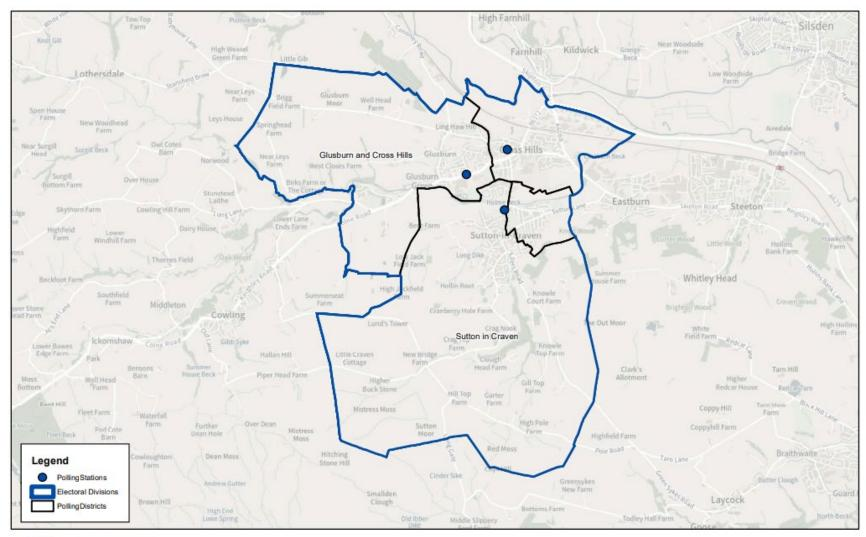
The arrangements for Gargrave and Malhamdale division are considered to be satisfactory for electors and no changes to the boundaries or polling places are proposed.



Division	Division Name Parliamentary Constituency (pre-boundary review) Future Parliamentary Constituency		Glusburr	and Sutton-in-Craven								
			Skipton and	Skipton and Ripon								
Future F			Skipton and Ripon									
Proposed Polling District 1 February 2024	Polling Polling Proposed District District at 1 Polling District 1 December Name 2022 1 February 2024		Parish (if any)	Polling Place	Disabled access	No of electors	No of Postal voters	Voting in person	(Acting) Returning Officer Recommendation			
SREA	CRGLU1SR	Glusburn and Cross Hills (Cross Hills)	Glusburn and Cross Hills	St Peters Methodist Church	Yes	1879	346	1533	No change to polling station			
SREB	CRGLU2SR	Glusburn and Cross Hills (Glusburn)	Glusburn and Cross Hills	Glusburn Institute Community and Arts Centre	Yes	1410	280	1130	No change to polling station			
SREC	CRSIC1SR	Sutton-in-Craven	Sutton-in- Craven	South Craven Baptist Church	Yes	903	130	773	Merge with CRSIC2SR. No change to polling station			
	CRSIC2SR		Sutton-in- Craven	South Craven Baptist Church	Yes	1890	322	1568	Merge with CRSIC1SR. No change to polling station			


The polling place arrangements for Gargrave and Malhamdale division are considered to be satisfactory for electors and no changes polling places are proposed.

CRSIC1SR and CRSIC2SR – These two polling districts are in the same parish and are already using the same polling station. It is proposed that these two polling districts are merged.





Electoral Division Name: Glusburn & Sutton-in-Craven
ASG 03/10/2023
© Crown copyright and database rights 2023 Ordnance Survey 100017946



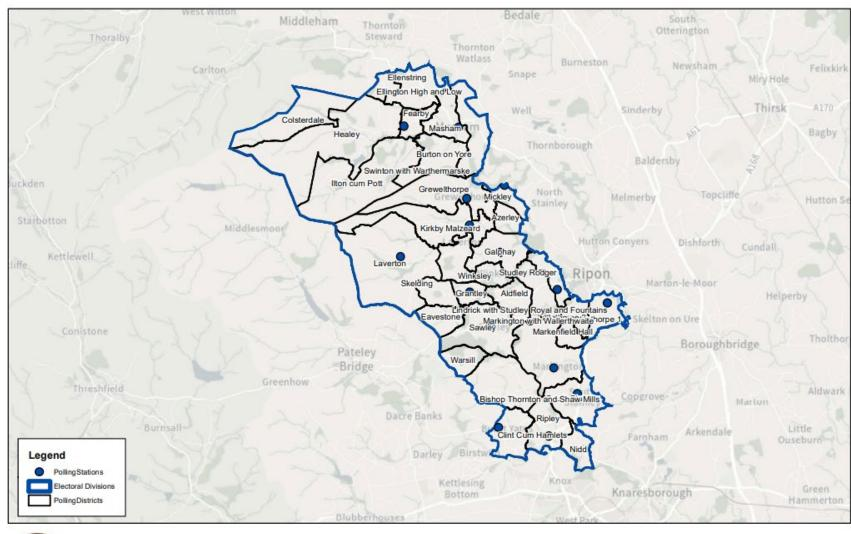
Divisio	Division Name		Masham a	Masham and Fountains (Part of)							
	entary Const y review)	ituency (pre-	Skipton and Ri	pon							
Future P	Parliamentary	Constituency	Skipton and Ri	pon							
Proposed Polling District 1 February 2024	Polling District at 1 December 2022	Proposed Polling District Name 1 February 2024	Parish (if any)	Polling Place	Disabled access	No of electors	No of Postal voters	Voting in person	(Acting) Returning Officer Recommendation		
SRFC	HRWPS1SR	Bishop Thornton, Shaw Mills and Warsill (Bishop Thornton and Shaw Mills)	Bishop Thornton and Shaw Mills	Bay Horse Community Centre		444	83	361	No change to polling station.		
SRFD	HRWPS2SR	Bishop Thornton, Shaw Mills and Warsill (Warsill)	Warsill	Bay Horse Community Centre		49	11	38	No change to polling station.		
SRFE	HRWQSSR	Clint cum Hamlets	Clint cum Hamlets	Bay Horse Community Centre		417	90	327	No change to polling station.		
SRFF	HRWRSSR	Azerley and Winksley (Galphay)	Azerley	Galphay Institute	Limited	182	31	151	No change to polling station.		
SRFG	HRWSS1SR	Grantley and Sawley (Eavestone)	Eavestone	Grantley Village Hall		21	0	21	No change to polling station.		
SRFH	HRWSS2SR	Grantley and Sawley (Grantley)	Grantley	Grantley Village Hall		107	11	96	No change to polling station.		
SRFI	HRWSS3SR	Grantley and Sawley (Skelding)	Skelding	Grantley Village Hall		24	3	21	No change to polling station.		
SRFJ	HRWSS4SR	Azerley and Winksley (Winksley)	Winksley	Grantley Village Hall		124	22	102	No change to polling station.		

Divisio	on Name		Masham a	nd Fountains (Part	of)				
	entary Const y review)	ituency (pre-	Skipton and Ri	pon					
Future P	arliamentary	Constituency	Skipton and Ri	pon					
Proposed Polling District 1 February 2024	Polling District at 1 December 2022	Proposed Polling District Name 1 February 2024	Parish (if any)	Polling Place	Disabled access	No of electors	No of Postal voters	Voting in person	(Acting) Returning Officer Recommendation
SRFK	HRWTSSR	Azerley and Winksley (Mickley)	Azerley	Mickley Church Hall	Yes	115	17	98	No change to polling station.
SRFL	HRWUSSR	Azerley and Winksley (Azerley)	Azerley	Kirkby Malzeard Mechanics Institute	Yes	33	9	24	No change to polling station.
SRFM	HRWVSSR	Littlethorpe No. 1	Littlethorpe	Littlethorpe Village Hall	Yes	299	45	254	No change to polling station.
SRFN	HRWWSSR	Littlethorpe No. 2	Littlethorpe	Harrogate Road Methodist Church, Ripon	Yes	159	58	101	No change to polling station.
SRFO	HRWXS1SR	Markenfield Hall	Markenfield Hall	Markington Village Hall	Yes	6	2	4	No change to polling station.
SRFP	HRWXS2SR	Markington with Wallerthwaite	Markington with Wallerthwaite	Markington Village Hall	Yes	509	77	432	No change to polling station.
SRFQ	HRWZSSR	Grantley and Sawley (Sawley)	Sawley	Sawley Village Hall	Yes	243	36	207	No change to polling station.
SRFR	HRXASSR	South Stainley with Cayton	South Stainley with Cayton	The Inn, South Stainley	Yes	158	33	125	No change to polling station.
SRFS	HRXBS1SR	Fountains Abbey (Aldfield)	Aldfield	Studley Roger Village Hall	Yes	57	13	44	No change to polling station.
SRFT	HRXBS2SR	Fountains Abbey (Lindrick)	Lindrick with Studley Royal and Fountains	Studley Roger Village Hall	Yes	36	5	31	No change to polling station.

Divisio	Division Name Parliamentary Constituency (pre- boundary review)		Masham a	Masham and Fountains (Part of)							
			Skipton and Ri	pon							
Future P	Parliamentary	/ Constituency	Skipton and Ri	pon							
Proposed Polling District 1 February 2024	Polling District at 1 December 2022	Proposed Polling District Name 1 February 2024	Parish (if any)	Polling Place	Disabled access	No of electors	No of Postal voters	Voting in person	(Acting) Returning Officer Recommendation		
SRFU	HRXBS3SR	Fountains Abbey (Studley Roger)	Studley Roger	Studley Roger Village Hall	Yes	84	12	72	No change to polling station.		
SRFV	HRXJS1SR	Fearby, Healey and District (Colsterdale)	Colsterdale	Fearby and Healey Village Hall	Yes	7	0	7	No change to polling station.		
SRFW	HRXJS2SR	Fearby, Healey and District (Ellingstring)	Ellingstring	Fearby and Healey Village Hall	Yes	63	18	45	No change to polling station.		
SRFX	HRXJS3SR	Fearby, Healey and District (Fearby)	Fearby	Fearby and Healey Village Hall	Yes	101	10	91	No change to polling station.		
SRFY	HRXJS4SR	Fearby, Healey and District (Healey)	Healey	Fearby and Healey Village Hall	Yes	90	12	78	No change to polling station.		
SRFZ	HRXJS5SR	Fearby, Healey and District (Ilton cum Pott)	Ilton cum Pott	Fearby and Healey Village Hall	Yes	43	20	23	No change to polling station.		
SRFAA	HRXKSSR	Grewelthorpe	Grewelthorpe	Grewelthorpe Village Hall	Yes	417	75	342	No change to polling station.		
SRFBB	HRXLS1SR	Kirkby Malzeard, Laverton and Dallowgill (Kirkby	Kirkby Malzeard	Kirkby Malzeard Mechanics Institute	Yes	691	101	590	No change to polling station.		

Division	Division Name		Masham a	nd Fountains (Part	of)							
	entary Const ry review)	ituency (pre-	Skipton and Ri	pon								
Future P	Parliamentary	Constituency	Skipton and Ri	Skipton and Ripon								
Proposed Polling District 1 February 2024	Polling District at 1 December 2022	Proposed Polling District Name 1 February 2024	Parish (if any)	Polling Place	Disabled access	No of electors	No of Postal voters	Voting in person	(Acting) Returning Officer Recommendation			
		Malzeard)										
SRFCC	HRXLS2SR	Kirkby Malzeard, Laverton and Dallowgill (Laverton)	Laverton	Kirkby Malzeard Mechanics Institute	Yes	117	37	80	No change to polling station. Merge with HRXMSSR			
SRFDD	HRXMSSR	Kirkby Malzeard, Laverton and Dallowgill (Laverton)	Laverton	Dallowgill Methodist School Room	No	124	28	96	Change polling station to Kirkby Malzeard Mechanics Institute. Merge with HRXLS2SR			
SRFEE	HRXNS1SR	Masham (Burton on Yore)	Burton on Yore	Masham Town Hall	Yes	61	7	54	No change to polling station.			
SRFFF	HRXNS2SR	Masham (Ellington High and Low)	Ellington High and Low	Masham Town Hall	Yes	57	9	48	No change to polling station.			
SRFGG	HRXNS3SR	Masham (Masham)	Masham	Masham Town Hall	Yes	937	121	816	No change to polling station.			
SRFHH	HRXNS4SR	Masham (Swinton with Warthermarske)	Swinton with Warthermarske	Masham Town Hall	Yes	61	0	61	No change to polling station.			

The only change proposed for this part of the division is to merge the polling districts HRXLS2SR and HRXMSSR and make permanent the change of polling place from Dallowgill Methodist Chapel School Room to Kirkby Malzeard Mechanics Institute. The School Room is remote with poor facilities and no disabled access. Few of the voters within this polling district live with easy walking distance of the School Room.





Electoral Division Name: Masham & Fountains ASG 03/10/2023

© Crown copyright and database rights 2023 Ordnance Survey 100017946



Divisio	on Name		Pateley Bi	Pateley Bridge and Nidderdale								
	entary Cons y review)	tituency (pre-	Skipton and R	ipon								
	Future Parliamentary Constituency		Skipton and R	Skipton and Ripon								
Proposed Polling District 1 February 2024	Polling District at 1 December 2022	Proposed Polling District Name 1 February 2024	Parish (if any)	Polling Place	Disabled access	No of electors	No of Postal voters	Voting in person	(Acting) Returning Officer Recommendation			
SRGA	HRXPSSR	Dacre	Dacre	Dacre And Hartwith Village Hall	Yes	632	97	535	No change to polling station.			
SRGB	HRXQSSR	Darley and Menwith	Darley and Menwith	Darley Memorial Hall	Yes	911	165	746	No change to polling station.			
SRGC	HRYBS1S R	Bewerley	Bewerley	Old School House, Pateley Bridge, HG3 5HG	Yes	438	82	356	Merge with HRYBS2SR. No change to polling station.			
SRGD	HRYBS2S R	Bewerley	Bewerley	Old School House, Pateley Bridge, HG3 5HG	Yes	158	39	119	Merge with HRYBS1SR. No change to polling station.			
SRGE	HRYCS1S R	Upper Nidderdale (Fountains Earth)	Fountains Earth	Middlesmoor Village Institute	Yes	81	5	76	Merge with HRYCS2SR and HRYCS3SR. No change to polling station.			
SRGE	HRYCS2S R	Upper Nidderdale (Fountains Earth)	Fountains Earth	Middlesmoor Village Institute	Yes	49	6	43	Merge with HRYCS1SR and HRYCS3SR. No change to polling station.			
SRGE	HRYCS3S R	Upper Nidderdale (Fountains Earth)	Fountains Earth	Middlesmoor Village Institute	Yes	13	3	10	Merge with HRYCS2SR and HRYCS1SR. No change to polling station.			

Divisio	Division Name		Pateley Bi	Pateley Bridge and Nidderdale								
	entary Cons y review)	tituency (pre-	Skipton and R	Skipton and Ripon								
Future P	Parliamentai	y Constituency	Skipton and Ripon									
Proposed Polling District 1 February 2024	Polling District at 1 December 2022	Proposed Polling District Name 1 February 2024	Parish (if any)	Polling Place	Disabled access	No of electors	No of Postal voters	Voting in person	(Acting) Returning Officer Recommendation			
SRGF	HRYDSSR	High and Low Bishopside (Glasshouses and Warsill)	High and Low Bishopside (Pateley Bridge Town)	Broadbelt Community Hall, Glasshouses	Yes	457	77	380	Merge with HRYFSSR. No change to polling station.			
SRGG	HRYESSR	High and Low Bishopside (Pateley Bridge)	High and Low Bishopside (Pateley Bridge Town)	Pateley Bridge and Bewerley Memorial Hall	Yes	954	143	811	No change to polling station.			
SRGF	HRYFSSR	High and Low Bishopside (Glasshouses and Warsill)	High and Low Bishopside (Pateley Bridge Town)	Broadbelt Community Hall, Glasshouses	Yes	262	28	234	Merge with HRYDSSR. No change to polling station.			
SRGH	HRYGS1S R	Stonebeck Down	Stonebeck Down	Village Hall, Ramsgill	Yes	47	6	41	Merge with HRYGS2SR and HRYGS3SR. No change to polling station.			
SRGH	HRYGS2S R	Stonebeck Down	Stonebeck Down	Village Hall, Ramsgill	Yes	62	13	49	Merge with HRYGS1SR and HRYGS3SR. No change to polling station.			

Divisio	on Name		Pateley B	Pateley Bridge and Nidderdale								
	entary Cons y review)	tituency (pre-	Skipton and R	Skipton and Ripon								
Future P	arliamentai	y Constituency	Skipton and Ripon									
Proposed Polling District 1 February 2024	Polling District at 1 December 2022	Proposed Polling District Name 1 February 2024	Parish (if any)	Polling Place	Disabled access	No of electors	No of Postal voters	Voting in person	(Acting) Returning Officer Recommendation			
SRGH	HRYGS3S R	Stonebeck Down	Stonebeck Down	Village Hall, Ramsgill	Yes	33	9	24	Merge with HRYGS2SR and HRYGS1SR. No change to polling station.			
SRGI	HRYHSSR		Stonebeck Up	Middlesmoor Village Institute	Yes	75	19	56	No change to polling station.			
SRGJ	HRYISSR		Thornthwaite with Padside	Hookstone Memorial Hall	Yes	147	22	125	No change to polling station.			
SRGK	HRYJSSR		Thruscross	West End Outdoor Centre	Yes	88	26	62	Move polling station to Hookstone Memorial Hall.			

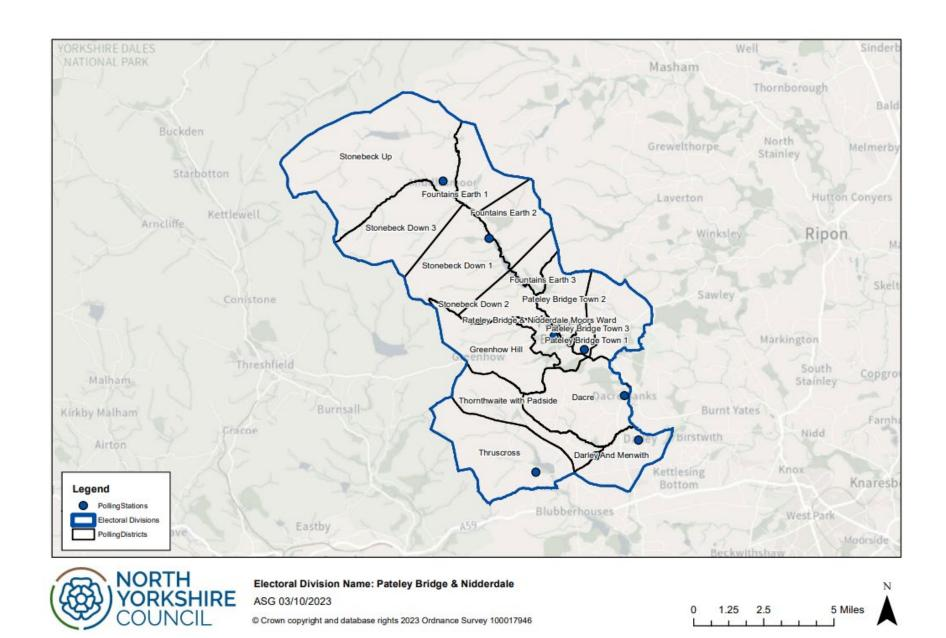
HRYBS1SR and HRYBS2SR (Bewerley Parish) – These two polling districts are in the same parish and are already using the same polling station. It is proposed that these two polling districts are merged.

HRYCS1SR, HRYCS2SR and HRYCS3SR (Fountains Earth Parish) – These three polling districts are in the same parish and are already using the same polling station. It is proposed that these three polling districts are merged.

HRYDSSR and HRYFSSR (High and Low Bishopside Parish) – These two polling districts are in the same parish and are already using the same polling station. It is proposed that these two polling districts are merged.

HRYGS1SR, HRYGS2SR and HRYGS3SR (Stonebeck Down) – These three polling districts are in the same parish and are already using the same polling station. It is proposed that these three polling districts are merged.

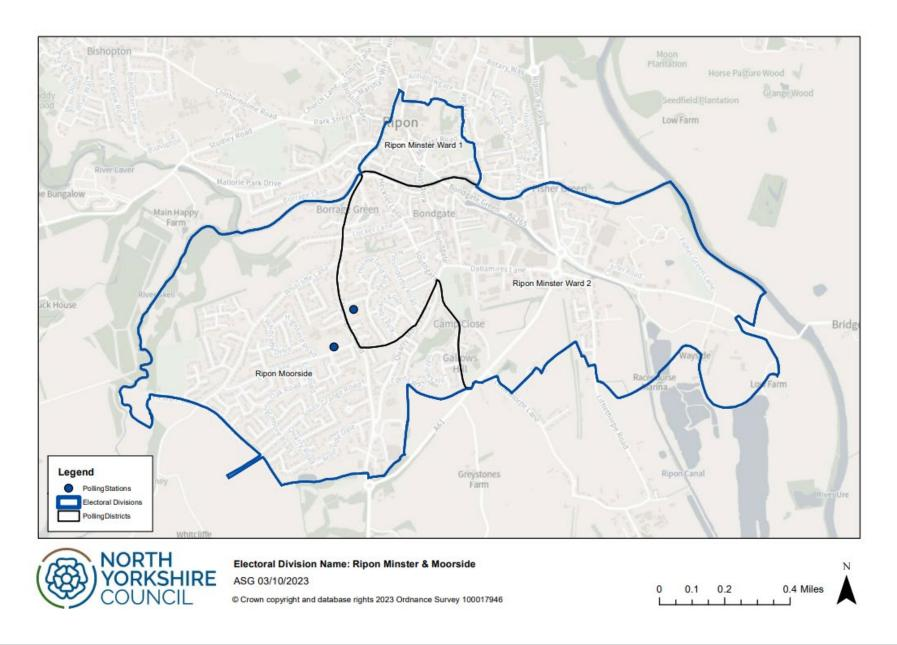
HRYJSSR (Thruscross) - It is proposed that this polling station is moved to Hookstone Memorial Hall.



Division	on Name		Ripon Minster and Moorside									
	entary Const y review)	ituency (pre-	Skipton and Ri	Skipton and Ripon								
Future P	arliamentary	/ Constituency	Skipton and Ripon									
Proposed Polling District 1 February 2024	Polling District at 1 December 2022	Proposed Polling District Name 1 February 2024	Parish (if any)	Polling Place	Disabled access	No of electors	No of Postal voters	Voting in person	(Acting) Returning Officer Recommendation			
SRHA	HRUAS1SR	Ripon (Ripon Minster Ward 1)	Ripon	Harrogate Road Methodist Church	Yes	533	107	426	Merge with HRUAS2SR. No change to polling station.			
SRHA	HRUAS2SR	Ripon (Ripon Minster Ward 2)	Ripon	Harrogate Road Methodist Church	Yes	2606	425	2181	Merge with HRUAS1SR. No change to polling station.			
SRHB	HRUBSSR	Ripon (Ripon Moorside Ward)	Ripon	Salvation Army Reachout Centre, Lead Lane	Yes	3181	556	2625	No change to polling station.			

The polling place arrangements for Ripon Minster and Moorside division are considered to be satisfactory for electors and no changes polling places are proposed.

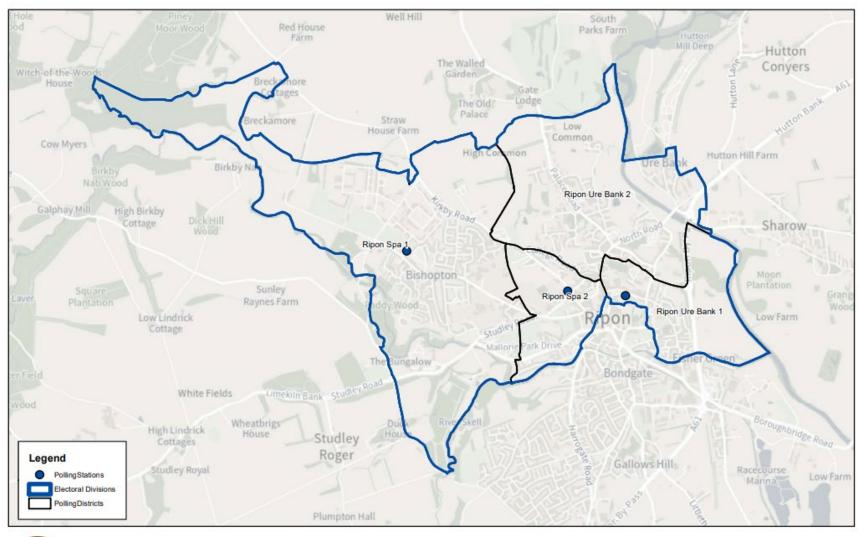
HRUAS1SR and HRUAS2SR – These two polling districts are in the same ward of Ripon City Council and are already using the same polling station. It is proposed that these two polling districts are merged.



Divisio	on Name		Ripon Ure Bank and Spa							
	entary Cons y review)	stituency (pre-	Skipton and Ri	ipon						
Future P	arliamenta	ry Constituency	Skipton and Ri							
Proposed Polling District 1 February 2024	Polling District at 1 December 2022	Proposed Polling District Name 1 February 2024	Parish (if any)	Polling Place	Disabled access	No of electors	No of Postal voters	Voting in person	(Acting) Returning Officer Recommendation	
SRIA	HRUCSSR	Ripon (Ripon Spa Ward 1)	Ripon	Army Cadet Force, Clotherholme Road	Yes	2214	346	1868	No change to polling station.	
SRIB	HRUDSSR	Ripon (Ripon Spa Ward 2)	Ripon	The Arches, Holy Trinity Church	Yes	976	165	811	No change to polling station.	
SRIC	HRUESSR	Ripon (Ripon Ure Bank Ward)	Ripon	Allhallowgate Methodist Church	Yes	1091	192	899	Merge with HRUFSSR. No change to polling station.	
SRIC	HRUFSSR	Ripon (Ripon Ure Bank Ward)	Ripon	Allhallowgate Methodist Church	Yes	2098	437	1661	Merge with HRUESSR. No change to polling station.	

The polling place arrangements for Ripon Ure Bank and Spa division are considered to be satisfactory for electors and no changes polling places are proposed.

HRUESSR and HRUFSSR – These two polling districts are in the same ward of Ripon City Council and are already using the same polling station. It is proposed that these two polling districts are merged.






Electoral Division Name: Ripon Ure Bank & Spa

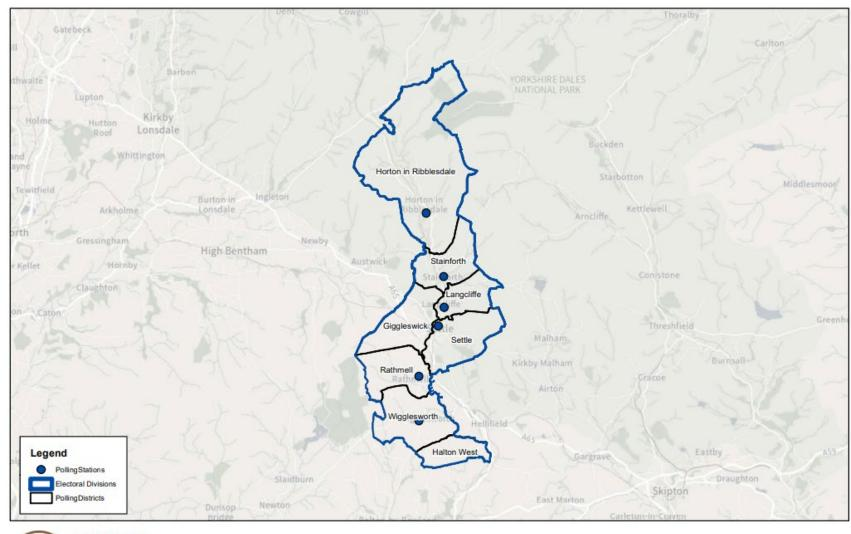
ASG 03/10/2023

© Crown copyright and database rights 2023 Ordnance Survey 100017946



Divisio	n Name		Settle and Penyghent							
Parliamer boundary	_	tuency (pre-	Skipton and Ri	pon						
Future Pa	ırliamentary	Constituency	Skipton and Ri	pon						
Proposed Polling District 1 February 2024	Polling District at 1 December 2022	Proposed Polling District Name 1 February 2024	Parish (if any)	Polling Place	Disabled access	No of electors	No of Postal voters	Voting in person	(Acting) Returning Officer Recommendation	
SRJA	CRPEN1SR	Giggleswick	Giggleswick	Parish Rooms, Bankwell Road	Yes	972	187	785	Change this polling place as the Parish Rooms have been sold.	
SRJB	CRPEN2SR	Horton-In- Ribblesdale	Horton-In- Ribblesdale	Horton-in-Ribblesdale Village Hall	Yes	335	62	273	No change to polling station.	
SRJC	CRPEN3SR	Stainforth	Stainforth	Stainforth Village Hall	Yes	179	23	156	No change to polling station.	
SRJD	CRSAR1SR	Ribble Banks Group (Halton West)	Halton West	Wigglesworth Community Centre	Yes	54	16	38	No change to polling station.	
SRJE	CRSAR2SR	Langcliffe	Langcliffe	Langcliffe Village Institute	Yes	277	40	237	No change to polling station.	
SRJF	CRSAR3SR	Settle	Settle	Victoria Hall, 24 Kirkgate	Yes	2220	385	1835	No change to polling station.	
SRJG	CRSAR4SR	Ribble Banks Group (Rathmell)	Rathmell	Rathmell Reading Room	Yes	261	34	227	No change to polling station.	
SRJH	CRSAR5SR	Ribble Banks Group (Wigglesworth)	Wigglesworth	Wigglesworth Community Centre	Yes	298	59	239	No change to polling station.	

CRPEN1SR (Giggleswick) - The Parish Rooms have been sold. At the last election, a space at Giggleswick School was used and it is proposed that this should be booked if available for future elections.





Electoral Division Name: Settle & Penyghent

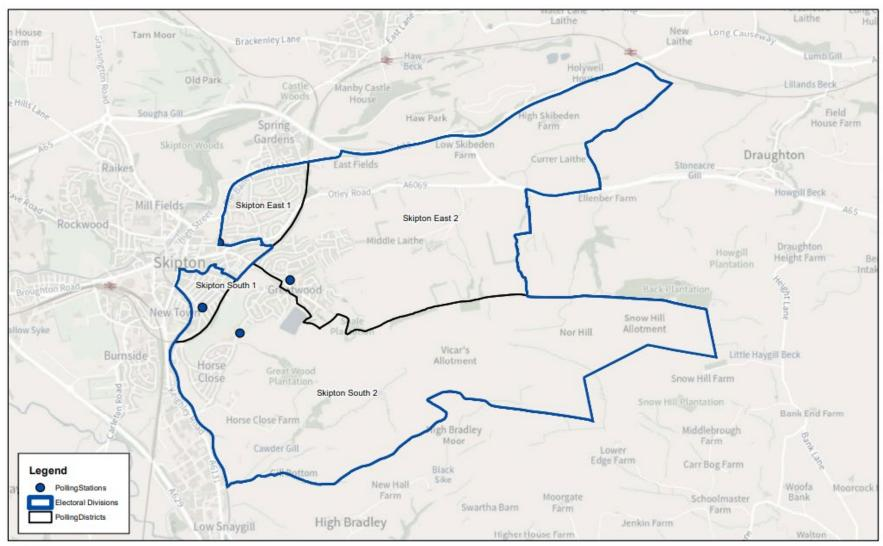
ASG 03/10/2023

© Crown copyright and database rights 2023 Ordnance Survey 100017946



Divisio	on Name		Skipton East and South								
boundar	y review)	ry Constituency	Skipton and Ripon Skipton and Ripon								
i uture r	ailiailieillai	ry Constituency	Skiptori	Chapteri and Alperi							
Proposed Polling District 1 February 2024	Polling District at 1 December 2022	Proposed Polling District Name 1 February 2024	Parish (if any)	Polling Place Postal in Officer							
SRKA	CRSKE1S R	Skipton (East Ward 1)	Skipton	Skipton Baptist Church, Otley Street	Yes	1371	310	1061	No change to polling station.		
SRKB	CRSKE2S R	Skipton (East Ward 2)	Skipton	Moorview Social Club, 1 Moorview Way	Yes	1579	293	1286	No change to polling station.		
SRKC	CRSKS1S R	Skipton (South Ward 1)	Skipton	Trinity Methodist Church, Duckett Street	Yes	1213	170	1043	No change to polling station.		
SRKD	CRSKS2S R	Skipton (South Ward 2)	Skipton	Greatwood/Horse Close Community Centre	Yes	1437	202	1235	No change to polling station.		


The arrangements for Skipton East and South division are considered to be satisfactory for electors and no changes to the boundaries or polling places are proposed.





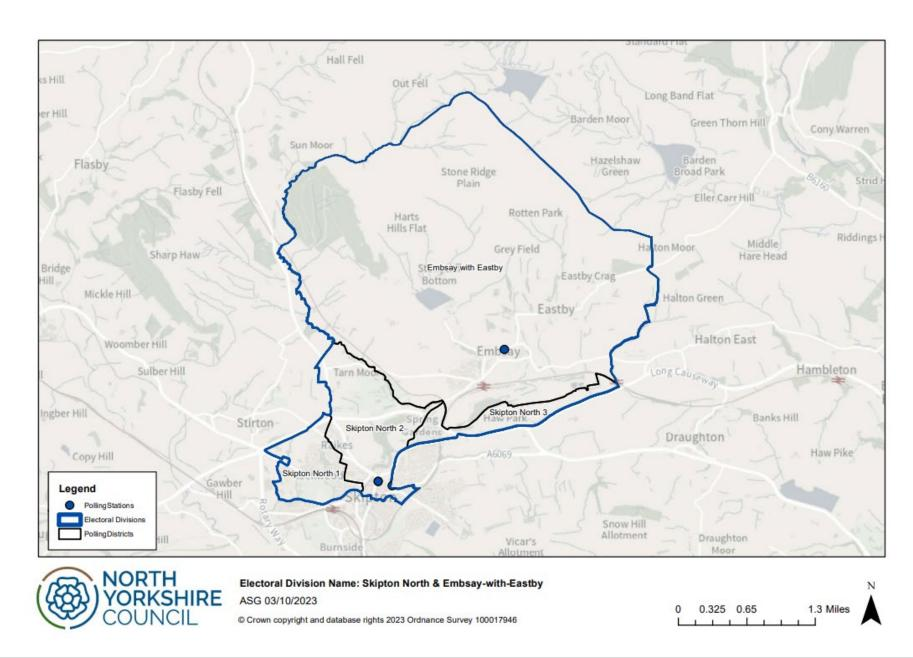
Electoral Division Name: Skipton East & South ASG 03/10/2023

© Crown copyright and database rights 2023 Ordnance Survey 100017946



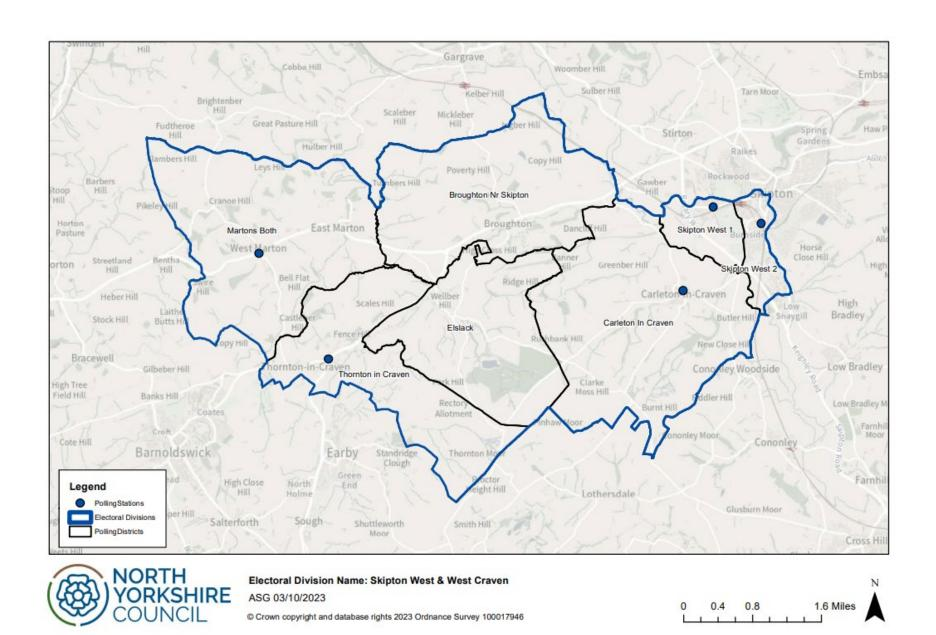
Division	Division Name		Skipto	Skipton North and Embsay with Eastby								
	entary Const y review)	ituency (pre-	Skipton a	Skipton and Ripon Skipton and Ripon								
Future P	arliamentary	Constituency	Skipton a									
Proposed Polling District 1 February 2024	Polling District at 1 December 2022	Proposed Polling District Name 1 February 2024	Parish (if any)	Polling Place	Disabled access	No of electors	No of Postal voters	Voting in person	(Acting) Returning Officer Recommendation			
SRLA	CREWE1SR	Embsay-with- Eastby	Embsay- with- Eastby	Embsay-with-Eastby Village Institute	Yes	1585	285	1300	No change to polling station.			
SRLB	CRSKN1SR	Skipton (North Ward)	Skipton	Skipton Town Hall	Yes	1361	395	966	Merge with CRSKN2SR and CRSKN3SR. No change to polling station.			
SRLB	CRSKN2SR	Skipton (North Ward)	Skipton	Skipton Town Hall	Yes	1367	294	1073	Merge with CRSKN1SR and CRSKN3SR. No change to polling station.			
SRLB	CRSKN3SR	Skipton (North Ward)	Skipton	Site Office, Overdale Park	Yes	449	130	319	Polling station no longer available. Change to Skipton Town Hall and merge with CRSKN1SR and CRSKN2SR.			

The polling districts CRSKN1SR, CRSKN2SR and CRSKN3SR are in the same ward of Skipton Town Council. As the polling place at Overdale Park is now unavailable, it is proposed that these three polling districts are merged and that the designated polling place should be Skipton Town Hall.



Division	Division Name Parliamentary Constituency (pre- poundary review)		Skiptor	Skipton West and West Craven								
			Skipton ar	Skipton and Ripon								
Future P	Parliamentary	Constituency	Skipton ar	Skipton and Ripon								
Proposed Polling District 1 February 2024	Polling District at 1 December 2022	Proposed Polling District Name 1 February 2024	Parish (if any)	Polling Place	Disabled access	No of electors	No of Postal voters	Voting in person	(Acting) Returning Officer Recommendation			
SRMA	CRSKW1SR	Skipton (West Ward 1)	Skipton	Broughton Road Community Centre	Yes	982	85	897	No change to polling station.			
SRMB	CRSKW2SR	Skipton (West Ward 2)	Skipton	Champions Church, Carleton Road	Yes	2141	393	1748	No change to polling station.			
SRMC	CRWCR1SR	Broughton	Broughton	West Marton Village Hall	Yes	45	9	36	No change to polling station.			
SRMD	CRWCR2SR	Carleton-In-Craven	Carleton- In-Craven	Village Hall, Carleton	Yes	850	124	726	No change to polling station.			
SRME	CRWCR3SR	Elslack	Elslack	Thornton-in-Craven Village Hall	Yes	75	21	54	Change polling place to St Mary's Church.			
SRMF	CRWCR4SR	Martons Both	Martons Both	West Marton Village Hall	Yes	236	40	196	No change to polling station.			
SRMG	CRWCR5SR	Thornton-In-Craven	Thornton- In-Craven	Thornton-in-Craven Village Hall	Yes	378	82	296	Change polling place to St Mary's Church.			

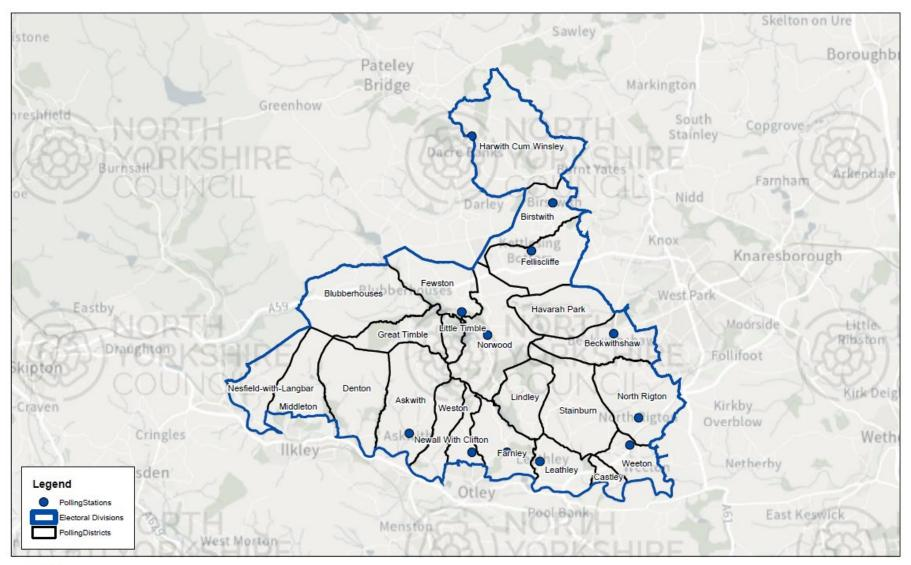
It is proposed that the polling place for Thornton-in-Craven and Elslack be changed to St Mary's Church due to it have better parking for voters outside the venue.



Divisio	on Name		Washbur	n and Birstwith					
	entary Const y review)	ituency (pre-	Skipton and F	Ripon					
Future P	Parliamentary	Constituency	Skipton and F	Ripon					
Proposed Polling District 1 February 2024	Polling District at 1 December 2022	Proposed Polling District Name 1 February 2024	Parish (if any)	Polling Place	Disabled access	No of electors	No of Postal voters	Voting in person	(Acting) Returning Officer Recommendation
SRNB	HRXOSSR	Birstwith	Birstwith	St James Church Hall	Yes	660	140	520	No change to polling station.
SRNC	HRXRSSR	Felliscliffe	Felliscliffe	Kettlesing Millennium Village Hall	Yes	260	55	205	No change to polling station.
SRND	HRXSSSR	Hartwith cum Winsley	Hartwith cum Winsley	Methodist School Room, Summerbridge	Yes	825	174	651	No change to polling station.
SRNE	HRYQS1SR	Mid Wharfedale (Askwith)	Askwith	Askwith Village Hall	Yes	206	44	162	No change to polling station.
SRNF	HRYQS2SR	Mid Wharfedale (Denton)	Denton	Askwith Village Hall	Yes	76	17	59	No change to polling station.
SRNG	HRYQS3SR	Mid Wharfedale (Weston)	Weston	Askwith Village Hall	Yes	155	44	111	No change to polling station.
SRNH	HRYRS1SR	Havarah Park with Beckwithshaw (Beckwithshaw)	Beckwithshaw	Beckwithshaw Village Hall	Yes	480	103	377	No change to polling station.
SRNI	HRYRS2SR	Havarah Park with Beckwithshaw (Havarah Park)	Havarah Park	Beckwithshaw Village Hall	Yes	25	4	21	No change to polling station.
SRNJ	HRYSS1SR	Lower Washburn (Farnley)	Farnley	Farnley Hall Estate Office	Yes	277	66	211	No change to polling station.
SRNK	HRYSS2SR	Lower Washburn (Lindley)	Lindley	Farnley Hall Estate Office	Yes	50	9	41	No change to polling station.

SRNL	HRYTS1SR	Washburn (Blubberhouses)	Blubberhouses	Fewston Parochial Hall	Yes	24	11	13	No change to polling station.
SRNM	HRYTS2SR	Washburn (Fewston)	Fewston	Fewston Parochial Hall	Yes	156	31	125	No change to polling station.
SRNN	HRYTS3SR	Washburn (Great Timble)	Great Timble	Fewston Parochial Hall	Yes	78	19	59	No change to polling station.
SRNO	HRYTS4SR	Washburn (Little Timble)	Little Timble	Fewston Parochial Hall	Yes	5	2	3	No change to polling station.
SRNP	HRYUS1SR	Lower Washburn (Castley)	Castley	Leathley Village Hall	Yes	54	15	39	No change to polling station.
SRNQ	HRYUS2SR	Lower Washburn (Leathley)	Leathley	Leathley Village Hall	Yes	149	24	125	No change to polling station.
SRNR	HRYUS3SR	Lower Washburn (Stainburn)	Stainburn	Leathley Village Hall	Yes	130	19	111	No change to polling station.
SRNS	HRYVS1SR	Mid Wharfedale (Middleton)	Middleton	Askwith Village Hall	Yes	84	22	62	No change to polling station.
SRNT	HRYVS2SR	Mid Wharfedale (Nesfield-with- Langbar)	Nesfield-with- Langbar	Askwith Village Hall	Yes	146	36	110	No change to polling station.
SRNU	HRYWSSR	Newall with Clifton	Newall with Clifton	Newall with Clifton Village Hall	Yes	112	23	89	No change to polling station.
SRNV	HRYXSSR	North Rigton	North Rigton	St Johns Church, North Rigton	Yes	390	93	297	No change to polling station.
SRNW	HRYYSSR	Washburn (Norwood)	Norwood	Norwood Social Hall	Yes	192	39	153	No change to polling station.

The arrangements for Washburn and Birstwith division are considered to be satisfactory for electors and no changes to the boundaries or polling places are proposed.





Electoral Division Name: Washburn & Birstwith ASG 03/10/2023

© Crown copyright and database rights 2023 Ordnance Survey 100017946

0 1 2 4 Miles

N

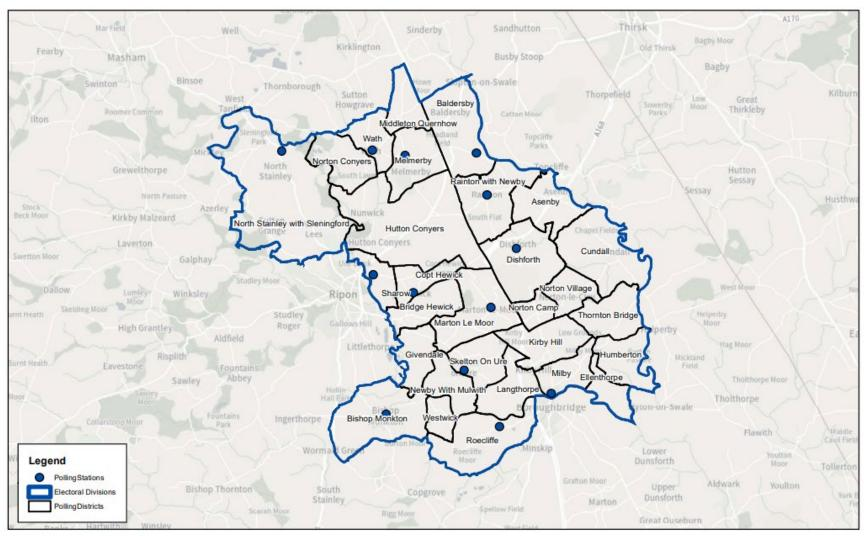
Divisio	on Name		Wathvale	Wathvale and Bishop Monkton								
	entary Consti y review)	tuency (pre-	Skipton and F	Skipton and Ripon								
Future P	arliamentary	Constituency	Skipton and F	Ripon/Wetherby and Easingw	old*							
Proposed Polling District 1 February 2024	Polling District at 1 December 2022	Proposed Polling District Name 1 February 2024	Parish (if any)	Polling Place	Disabled access	No of electors	No of Postal voters	Voting in person	(Acting) Returning Officer Recommendation			
WEIA	HRWASSR	Bishop Monkton	Bishop Monkton*	Bishop Monkton Methodist Church	Yes	704	122	582	No change to polling station.			
WEIB	HRWBSSR	Marton le Moor	Marton le Moor*	Meeting Room, Whitegate Lane	Yes	184	43	141	No change to polling station.			
WEIC	HRWCS1SR	Kirby Hill and District (Ellenthorpe)	Ellenthorpe*	Coronation Hall, Milby	Yes	24	3	21	No change to polling station.			
WEID	HRWCS2SR	Kirby Hill and District (Humberton)	Humberton*	Coronation Hall, Milby	Yes	33	3	30	No change to polling station.			
WEIE	HRWCS3SR	Kirby Hill and District (Kirby Hill)	Kirby Hill*	Coronation Hall, Milby	Yes	380	72	308	No change to polling station.			
WEIF	HRWCS4SR	Langthorpe	Langthorpe*	Coronation Hall, Milby	Yes	809	136	673	No change to polling station.			
WEIG	HRWCS5SR	Kirby Hill and District (Milby)	Milby*	Coronation Hall, Milby	Yes	575	127	448	No change to polling station.			
WEIH	HRWCS6SR	Kirby Hill and District (Thornton Bridge)	Thornton Bridge*	Coronation Hall, Milby	Yes	19	2	17	No change to polling station.			
WEII	HRWDS1SR	Cundall with Leckby and Norton le Clay (Cundall with Leckby)	Cundall with Leckby *	Dishforth Village Hall	Yes	95	33	62	Change to Meeting Room, Whitegate Lane, Marton- Le-Moor.			
WEIJ	HRWDS2SR	Cundall with Leckby and Norton le Clay	Norton le Clay*	Dishforth Village Hall	Yes	251	31	220	Change polling place to Meeting Room, Whitegate			

		(Norton le Clay)							Lane, Marton-Le-Moor. Merge with HRWDS3SR.
WEIJ	HRWDS3SR	Cundall with Leckby and Norton le Clay (Norton le Clay)	Norton le Clay*	Dishforth Village Hall	Yes	53	13	40	Change polling place to Meeting Room, Whitegate Lane, Marton-Le-Moor. Merge with HRWDS2SR.
WEIK	HRWES1SR	Roecliffe and Westwick (Roecliffe)	Roecliffe*	The Crown Inn, Roecliffe	Yes	187	56	131	Change polling place to Boroughbridge Methodist Church.
WEIL	HRWES2SR	Roecliffe and Westwick (Westwick)	Westwick*	The Crown Inn, Roecliffe	Yes	6	1	5	Change polling place to Boroughbridge Methodist Church.
WEIM	HRWFS1SR	Skelton cum Newby (Givendale)	Givendale*	The Reading Room, Skelton On Ure	Yes	8	2	6	No change to polling station.
WEIN	HRWFS2SR	Skelton cum Newby (Newby with Mulwith)	Newby with Mulwith*	The Reading Room, Skelton On Ure	Yes	19	4	15	No change to polling station.
WEIO	HRWFS3SR	Skelton cum Newby (Skelton on Ure)	Skelton on Ure*	The Reading Room, Skelton On Ure	Yes	249	39	210	No change to polling station.
SROA	HRZASSR	Asenby	Asenby	Rainton Village Hall Sleights	Yes	252	54	198	No change to polling station.
SROB	HRZBSSR	Baldersby	Baldersby	St James Church, Wide Howe Lane, Baldersby St James	Yes	259	44	215	No change to polling station.
SROC	HRZCS1SR	Hewick and Hutton (Bridge Hewick)	Bridge Hewick	Copt Hewick Village Hall	Yes	36	5	31	No change to polling station.
SROD	HRZCS2SR	Hewick and Hutton (Copt Hewick)	Copt Hewick	Copt Hewick Village Hall	Yes	170	20	150	No change to polling station.
SROE	HRZDSSR	Dishforth	Dishforth	Dishforth Village Hall	Yes	752	105	647	No change to polling station.
SROF	HRZES1SR	Hewick and Hutton (Hutton Conyers)	Hutton Conyers	Melmerby Village Hall	Yes	189	37	152	No change to polling station.

SROG	HRZES2SR	Melmerby and Middleton Quernhow (Melmerby)	Melmerby	Melmerby Village Hall	Yes	323	55	268	No change to polling station.
SROH	HRZFSSR	North Stainley with Sleningford	North Stainley with Sleningford	North Stainley Village Hall	Yes	571	95	476	No change to polling station.
SROI	HRZGSSR	Rainton with Newby	Rainton with Newby	Rainton Village Hall	Yes	311	31	280	No change to polling station.
SROJ	HRZHSSR	Sharow	Sharow	Sharow Village Hall And Sports Ground	Yes	486	95	391	No change to polling station.
SROK	HRZIS1SR	Melmerby and Middleton Quernhow (Middleton Quernhow)	Middleton Quernhow	Samwaies Hall Main Street Wath	Yes	43	8	35	No change to polling station.
SROL	HRZIS2SR	Wath and Norton Conyers (Norton Conyers)	Norton Conyers	Samwaies Hall Main Street Wath	Yes	26	0	26	No change to polling station.
SROM	HRZIS3SR	Wath and Norton Conyers (Wath)	Wath	Samwaies Hall Main Street Wath	Yes	193	25	168	No change to polling station.

Norton-Le-Clay and Cundall with Leckby are to be moved to the new Parliamentary constituency of Wetherby and Easingwold and so will no longer be in the same constituency as Dishforth. For this reason, it is proposed that the polling place for the polling districts HRWDS1SR, HRWDS2SR and HRWDS3SR is moved to the Meeting Room, Marton-le-Moor. The polling districts HRWDS2SR and HRWDS3SR are in the same parish and use the same polling station, so it is proposed that these polling districts are merged.

The Crown Inn at Roecliffe has recently closed and for this reason, it is proposed that the polling place for Roecliffe and Westwick parishes is moved to Boroughbridge Methodist Church which will be in the same Parliamentary constituency following the upcoming Parliamentary boundary changes.





Electoral Division Name: Wathvale & Bishop Monkton ASG 03/10/2023

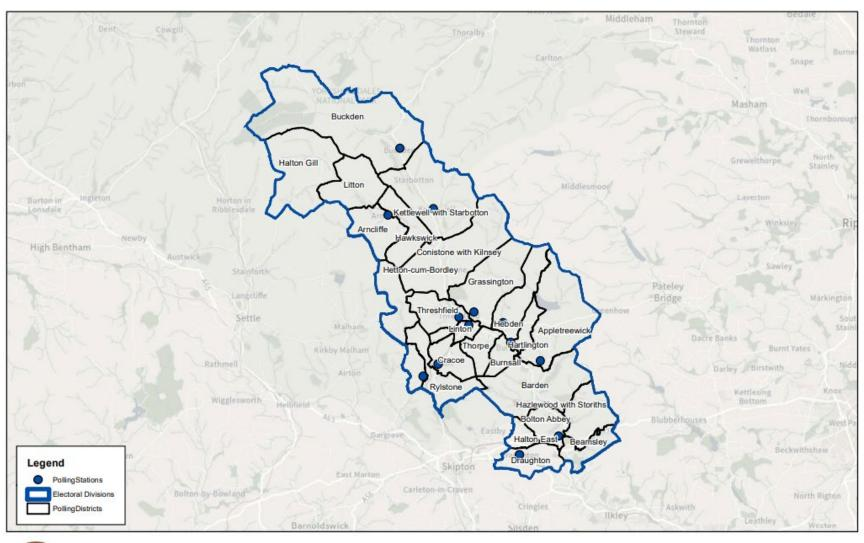
© Crown copyright and database rights 2023 Ordnance Survey 100017946

0 0.75 1.5 3 Miles

Division Name		Wharfedale								
Parliamentary Constituency (pre- boundary review) Future Parliamentary Constituency			Skipton and Ripon Skipton and Ripon							
SRPA	CRBAF10SR	Hetton-cum-Bordley	Hetton-cum- Bordley	The School Room, Methodist Church, Hetton		123	24	99	No change to polling station.	
SRPB	CRBAF11SR	Rylstone	Rylstone	Cracoe and District Community Village Hall		123	35	88	No change to polling station.	
SRPC	CRBAF12SR	Thorpe	Thorpe	Burnsall Village Hall		44	6	38	No change to polling station.	
SRPD	CRBAF1SR	Appletreewick	Appletreewick	Appletreewick Village Hall,		171	42	129	No change to polling station.	
SRPE	CRBAF2SR	Barden	Barden	Appletreewick Village Hall,		56	2	54	No change to polling station.	
SRPF	CRBAF3SR	Beamsley	Beamsley	Bolton Abbey Village Hall,		98	25	73	No change to polling station.	
SRPG	CRBAF4SR	Bolton Abbey	Bolton Abbey	Bolton Abbey Village Hall,		73	8	65	No change to polling station.	
SRPH	CRBAF5SR	Burnsall	Burnsall	Burnsall Village Hall		74	11	63	No change to polling station.	
SRPI	CRBAF6SR	Cracoe	Cracoe	Cracoe and District Community Village Hall		137	29	108	No change to polling station.	
SRPJ	CRBAF7SR	Draughton	Draughton	Draughton Village Hall,		200	29	171	No change to polling station.	
SRPK	CRBAF8SR	Halton East	Halton East	Bolton Abbey Village Hall		80	17	63	No change to polling station.	

SRPH	CRBAF9SR	Hazlewood with Storiths	Hazlewood with Storiths	Bolton Abbey Village Hall	65	11	54	No change to polling station.
SRPI	CRGRA1SR	Grassington	Grassington	Church House, Main Street,	909	130	779	No change to polling station.
SRPJ	CRGRA2SR	Hartlington	Hartlington	The Ibbotson Institute, Hebden	48	9	39	No change to polling station.
SRPK	CRGRA3SR	Hebden	Hebden	The Ibbotson Institute, Hebden	189	38	151	No change to polling station.
SRPL	CRGRA4SR	Linton	Linton	Anderton Memorial Institute, Linton	107	8	99	No change to polling station.
SRPM	CRUWH1SR	Arncliffe	Arncliffe	Amerdale Hall, Arncliffe	56	10	46	No change to polling station.
SRPN	CRUWH2SR	Buckden	Buckden	Buckden Village Institute	149	33	116	No change to polling station.
SRPO	CRUWH3SR	Conistone with Kilnsey	Conistone with Kilnsey	Threshfield Village Institute	109	41	68	No change to polling station.
SRPP	CRUWH4SR	Halton Gill	Halton Gill	Amerdale Hall, Arncliffe	43	11	32	No change to polling station.
SRPQ	CRUWH5SR	Hawkswick	Hawkswick	Amerdale Hall, Arncliffe	50	16	34	No change to polling station.
SRPR	CRUWH6SR	Litton	Litton	Amerdale Hall, Arncliffe	50	11	39	No change to polling station.
SRPS	CRUWH7SR	Kettlewell-with- Starbotton	Kettlewell-with- Starbotton	Kettlewell Village Hall	253	41	212	No change to polling station.
SRPT	CRUWH8SR	Threshfield	Threshfield	Threshfield Village Institute	789	176	613	No change to polling station.

The arrangements for Wharfedale division are considered to be satisfactory for electors and no changes to the boundaries or polling places are proposed.





Electoral Division Name: Wharfdale

ASG 03/10/2023

© Crown copyright and database rights 2023 Ordnance Survey 100017946

