A59 Kex Gill Diversion Scheme

Options Assessment Report

APPENDIX 2 – Environmental Sensitivities Plans

March 2017

Prepared for:



Prepared by:



1 Environmental Sensitivities Maps

1.1 Introduction

The Kex Gill area is within a particularly environmentally sensitive area. Set out in this appendix are a number of maps that illustrate the location of these sensitivities, including:

- Landscape Character Plan (Figure 1)
- Ecological Constraints Plan (Figure 2)
- Non-Ecological Constraints Plan (Figure 3)
- Non-Designated Heritage Plan (Figure 4)

Figure 1 – Landscape Character Plan

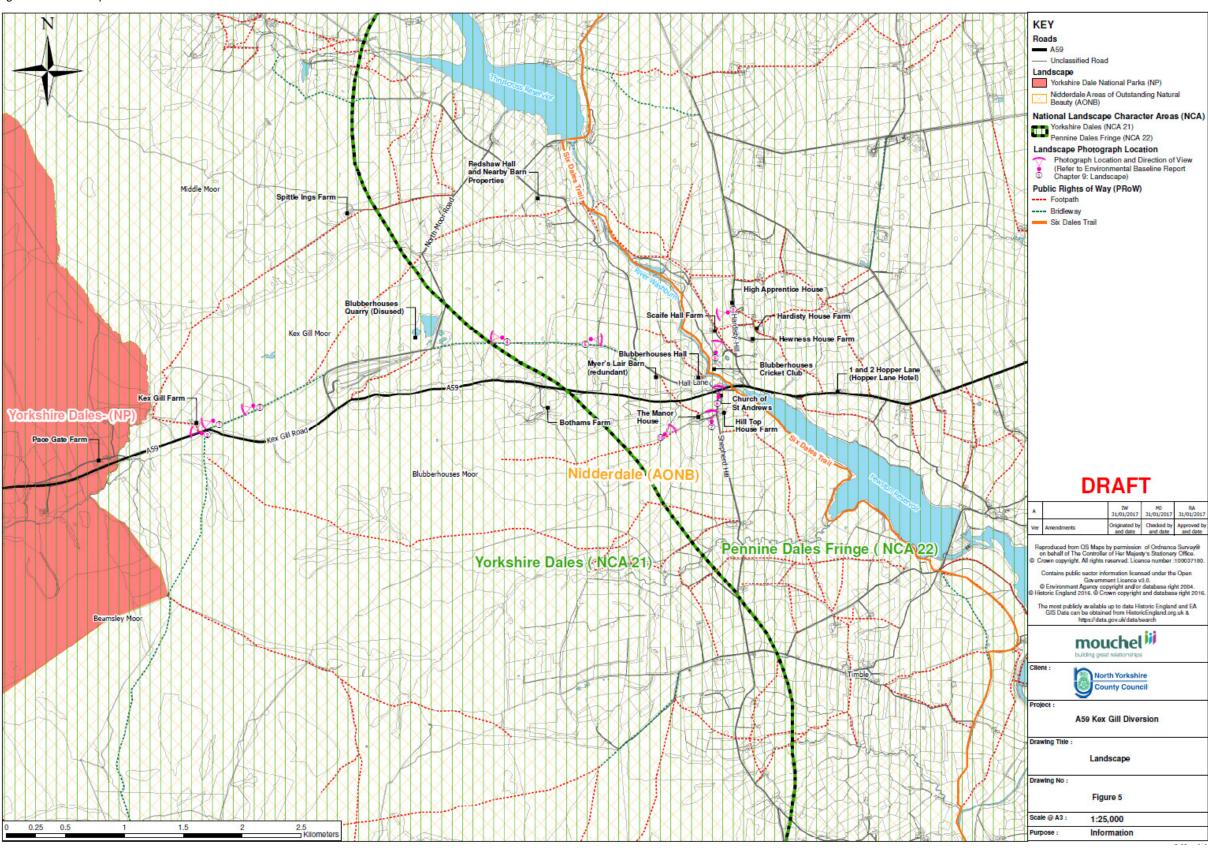


Figure 2 – Ecological Constraints Plan

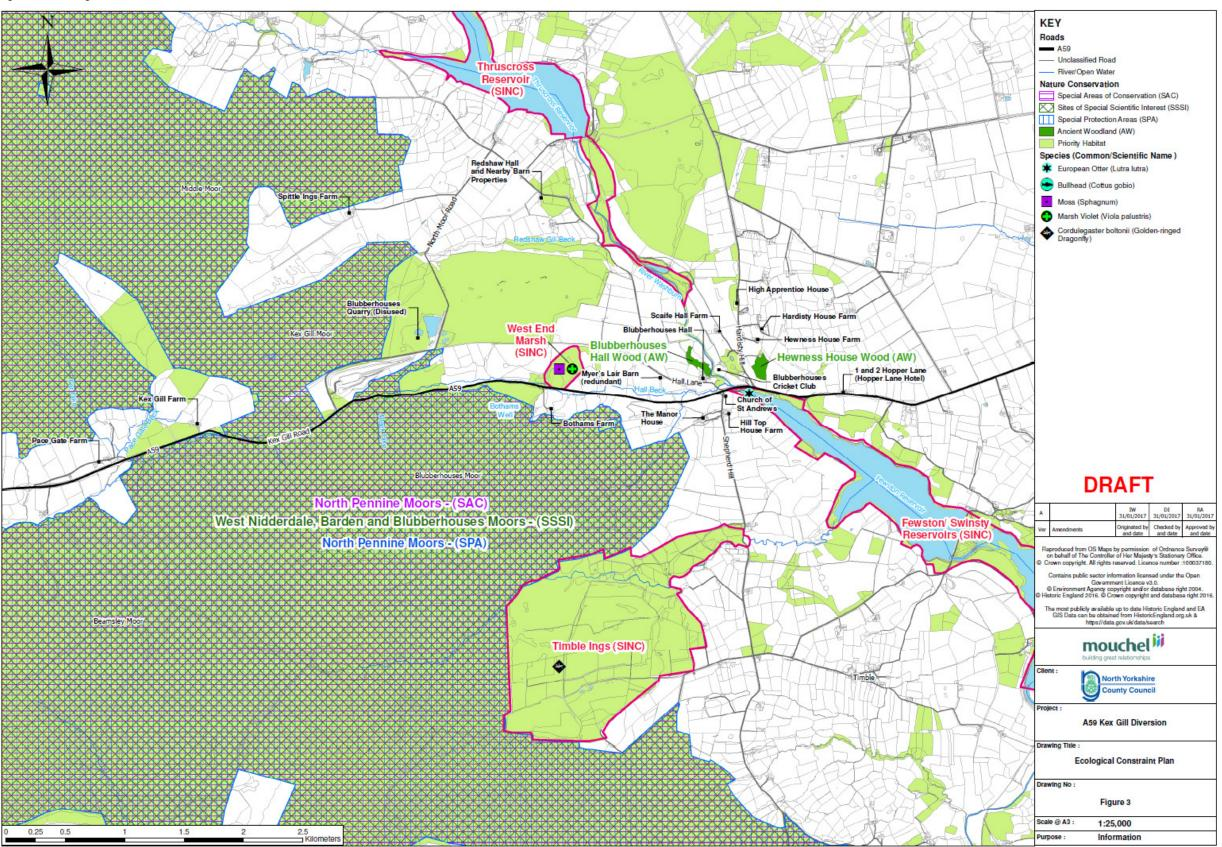


Figure 3 – Non-Ecological Constraints Plan

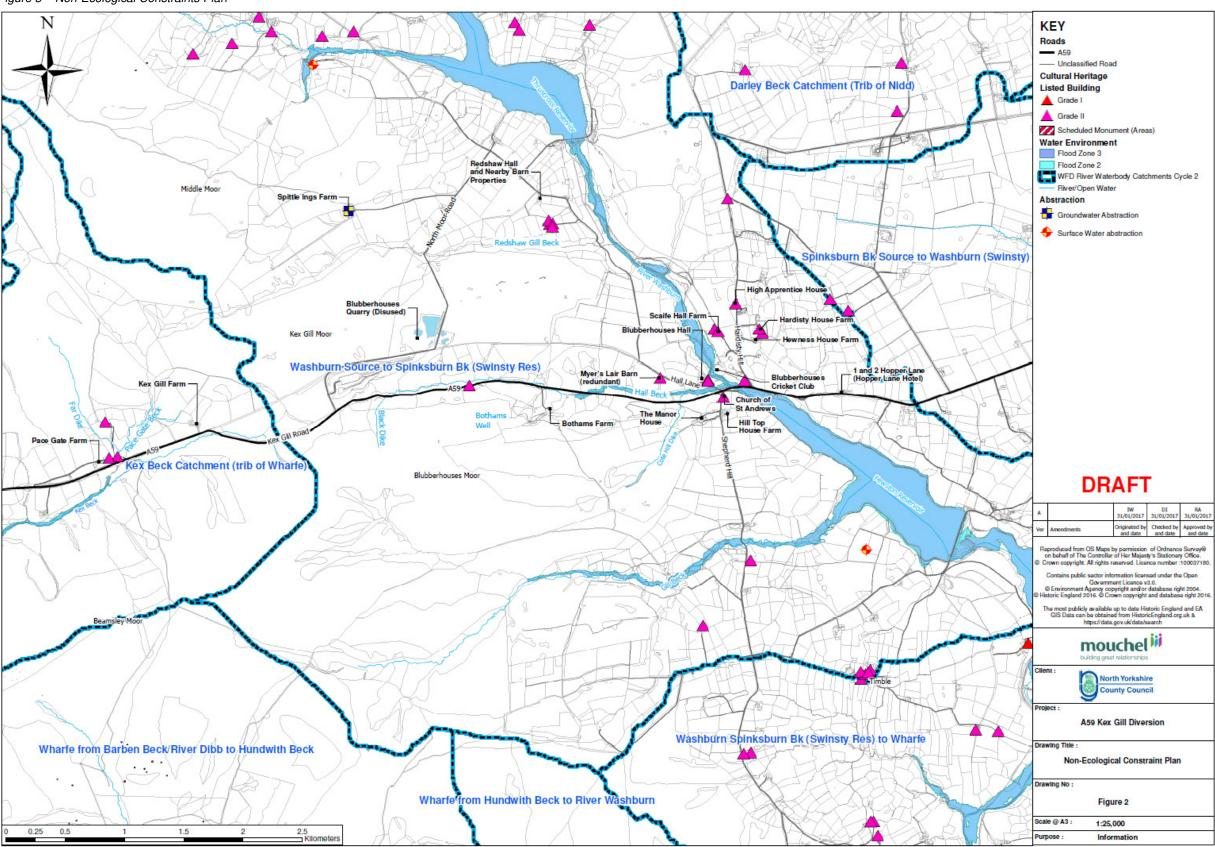


Figure 4 – Non-Designated Heritage Assets Plan

