





Minerals and Waste Joint Plan

Consultation Statement

March 2017

Minerals and Waste Joint Plan		
Consultation Statement		
Prepared under Section 22(c) of the Town and Country Planning (Local Planning) (England) Regulations 2012		
This document has been updated March 2017		

Contents

		Page
1.	Introduction	1
2.	Regualtion 18 Consultation	3
	Who we consulted? How we consulted? Responses to the Consultation How have the responses been taken into account?	
3.	Issues and Options Consultation	9
	Who we consulted? How we consulted? Responses to the Consultation How have the responses been taken into account?	
4.	Supplementary Sites Consultation	13
	Who we consulted? How we consulted? Responses to the Consultation How have the responses been taken into account?	
5.	Preferred Options Consultation	15
	Who we consulted? How we consulted? Responses to the Consultation How have the responses been taken into account?	
6.	Consultation on Evidence Base and Supporting Documents	18
Арр	pendices	

1. Introduction

- 1.1 The Minerals and Waste Joint Plan is being produced by North Yorkshire County Council (NYCC), the City of York Council (CYC) and the North York Moors National Park Authority (NYMNPA). It will contain planning policies for minerals and waste developments in the area until 2030.
- 1.2 The Plan is being prepared in accordance with relevant legislation principally the Planning and Compulsory Purchase Act 2008 (as amended) and the Town and County Planning (Local Planning) (England) Regulations 2012. The 2011 Localism Act has also introduced requirements relating to the Duty to Cooperate. Although referenced within this statement a separate Duty to Cooperate Statement has also been produced.
- 1.3 For the purposes of the 2012 Regulations the Joint Plan is a Local Plan. The 2012 Regulations prescribe the process for producing a Local Plan, including stipulating when and how consultation should be carried out. This aside, the Joint Plan authorities recognise the benefits of consultation and have sought to engage thoroughly with interested parties and key stakeholders throughout production of the Plan, beyond the requirements of the Regulations.
- 1.4 Regulation 22(c) of the 2012 Regulations require a statement to be produced which sets out:
 - '(i) which bodies and persons the local planning authority invited to make representations under regulation 18,
 - (ii) how those bodies and persons were invited to make representations under regulation 18,
 - (iii) a summary of the main issues raised by the representations made pursuant to regulation 18,
 - (iv) how any representations made pursuant to regulation 18 have been taken into account;
 - (v) if representations were made pursuant to regulation 20¹, the number of representations made and a summary of the main issues raised in those representations: and
 - (vi) if no representations were made in regulation 20, that no such representations were made'

This statement must be submitted to the Secretary of State alongside the Plan (and other documentation) for Examination.

- 1.5 Whilst the 2012 Regulations require consultation at two stages of plan production (Regulation 18 and Regulation 19), the authorities have undertaken consultation at four stages, as set out below:
 - First Consultation (Regulation 18) to obtain views on what the Joint Plan should contain and the issues it should address;
 - Issues and Options (not specifically required) to present the issues the Plan should address and identify a number of strategic options for addressing those issues;
 - Preferred Options (not specifically required) to set out the preferred options for the Plan (close to a draft of the Plan);
 - Publication (Regulation 19) the Plan which is proposed to be submitted for Examination

¹ The Publication consultation ran from 9th November to 21nd December 2016. Following the completion of the Regualtion 19 stage a Statement detailing representations made pursuant to regulation 20 will be prepared and made available alongside this document on the Joint Plan website.

- 1.6 The Planning and Compulsory Purchase Act 2004 requires planning authorities to produce a Statement of Community Involvement (SCI) which sets out how they will consult as part of the production of plans and in considering planning applications. The status of each of the Authorities' SCI is set out below:
 - North Yorkshire County Council adopted 2006 (updated 2013) www.northyorks.gov.uk/CHttpHandler.ashx?id=21888&p=0
 - City of York Council adopted 2007 <u>www.york.gov.uk/info/200406/ldf_evidence_base_documents/465/ldf_evidence_base_documents/38</u>
 - North York Moors National Park Authority adopted 2006 (addendums added 2012 and 2013)
 www.northyorkmoors.org.uk/ data/assets/pdf_file/0019/320338/Final-SCI-with-addendum-March-2013.pdf.
- 1.7 Although each Authority has an adopted SCI, the authorities have produced a Communications Strategy which sets out how consultation will be undertaken at each stage of the production of the Joint Plan. This can be viewed in Appendix 1 of this document and also at www.northyorks.gov.uk/meevidence.
- 1.8 As mentioned above the Duty to Cooperate has been introduced by the 2011 Localism Act. This requires planning authorities to co-operate with specified bodies (including other planning authorities, environmental bodies, transport bodies etc) on strategic matters. This has been undertaken on an on-going basis throughout production of the Plan as and when appropriate. The Joint Plan authorities have produced a separate statement outlining the elements of plan preparation which have been relevant to meeting the requirements of the Duty to Co-operate. There is some overlap between the Duty to Co-operate and more general consultation however this statement focuses upon the more formal elements of consultation. The Duty to Cooperate Statement is available to view in the evidence base for the Plan.
- 1.9 Strategic Environmental Assessment (SEA) is required under the Strategic Environmental Assessment Directive² and Sustainability Appraisal (SA) (which incorporates the requirements for SEA) is required under the Planning and Compulsory Purchase Act 2004. There are specific consultation requirements relating to SEA and SA and these are detailed within the relevant sections below. Habitats Regulations Assessment is required under the Habitats Directive³ and although there are less specific requirements for consultation the relevant reports have been published as part of consultations throughout Plan production.
- 1.10 At the outset of Plan production a Joint Plan website was set up to provide clear branding for the Plan and to enable consultees and the public to easily locate any information relating to the Joint Plan by holding it all on one website. The website is hosted by North Yorkshire County Council and links have been provided from the websites of the North York Moors National Park Authority and the City of York Council. Any reference to the Joint Plan website in this document therefore relates to this website. The address of the website is www.northyorks.gov.uk/mwjointplan. A 'screenprint' of the front page of the website (as at May 2013) is shown in Appendix 1A.

³ 92/43/EEC

² 2001/42/EC

2. Regulation 18 consultation (May / June 2013)

2.1 Regulation 18 of the Town and Country Planning (Local Planning) (England) Regulations 2012 sets out the following requirements:

18.—

- (1) A local planning authority must—
 - (a) notify each of the bodies or persons specified in paragraph (2) of the subject of a local plan which the local planning authority propose to prepare, and
 - (b) invite each of them to make representations to the local planning authority about what a local plan with that subject ought to contain.
- (2) The bodies or persons referred to in paragraph (1) are—
 - (a) such of the specific consultation bodies as the local planning authority consider may have an interest in the subject of the proposed local plan;
 - (b) such of the general consultation bodies as the local planning authority consider appropriate; and
 - (c) such residents or other persons carrying on business in the local planning authority's area from which the local planning authority consider it appropriate to invite representations.
- (3) In preparing the local plan, the local planning authority must take into account any representation made to them in response to invitations under paragraph (1).
- 2.2 The purpose of the Regulation 18 consultation was therefore to provide consultees and the public with background information on the Joint Plan (i.e. why and how it is being prepared and factual information relating to minerals and waste in the Plan area) and to invite comments on what should be contained in the Plan and what issues should be addressed.
- 2.3 North Yorkshire County Council had previously begun work on a Minerals Core Strategy and a Waste Core Strategy and the results of consultations and discussions as part of this have also been fed into the production of the Joint Plan, including the outcomes of a workshop held in October 2011. Summary reports of the responses received from these consultations are available on the County Council website: www.northyorks.gov.uk
- 2.4 The Regulation 18 consultation ran for six weeks from 17th May until 28th June 2013.

Who we consulted

- 2.5 Relevant 'specific' and 'general' consultees, as identified in the 2012 Regulations, were contacted either by letter or by email. 'Prescribed bodies' identified in the 2012 Regulations and the 2011 Localism Act, for the purposes of the Duty to Co-operate, were also consulted. A full list of all those contacted is contained in Appendix 2F.
- 2.6 In addition to these consultees, each of the three authorities have a large number of other organisations and individuals contained on their consultation databases and each of these were also contacted by either letter or email. A copy of the letter and email sent is available in Appendix 2A. A total of 3,126 individuals were also directly consulted. To comply with Data Protection consideration individuals were contacted by the Authority who held their details. An example of the letter sent to individuals is

-

⁴ Many of the 'Prescribed bodies' are also 'specific' consultees under the 2012 Regulations

contained in Appendix 2B . For Data Protection purposes details of the individuals consulted are not shown in this report.

How we consulted

- 2.7 To facilitate this consultation the following consultation material was produced. These documents can be viewed at www.northyorks.gov.uk/mwjointplan.
 - summary leaflet 8 page A5 leaflet containing information on why and how the Plan is being produced, key factual information on minerals and waste in the Plan area, questions to prompt consultation responses and details on how to send comments in.
 - background Paper More detailed version of the summary leaflet (15 page A4 booklet) containing more information on minerals and waste in the Plan area.
 - comments form
- 2.8 The evidence base material which was available at the time was also published on the Joint plan website (https://www.northyorks.gov.uk/evidence-base). This was made available to help inform consultation responses and consisted of:
 - Demographic and Economic Evidence paper
 - Environmental Evidence paper
 - Minerals Specific Evidence (NYCC area)
 - Waste Specific Evidence (NYCC area)
 - Cross-cutting Issues (Joint Plan area)
 - North York Moors National Park Minerals Technical Paper
 - North York Moors National Park Waste Technical Paper
 - City of York Council Minerals and Waste Technical Paper
 - Safeguarding of Minerals Infrastructure Paper (NYCC area)
 - Cross Boundary Minerals Safeguarding (NYCC area)
- 2.9 The consultation also included a call for sites, building upon the previous call for sites work undertaken by both North Yorkshire County Council and the City of York Council. This was explained in the consultation documentation which was published and details about how to submit a site were provided in a guidance note on the Joint Plan website.
- 2.10 The consultation was publicised through a range of means consisting of:
 - press release issued jointly by the three authorities (see Appendix 2C for articles);
 - article in the NYCC electronic newsletter 'NY NOW' (emailed to residents of North Yorkshire who have subscribed);
 - posters displayed in libraries and on parish council notice boards (see Appendix 2D);
 - Twitter announcement by the North York Moors National Park Authority and City Of York Council:
 - On the Joint Plan webpage (see Appendix 2E).
- 2.11 All consultees were sent details of the consultation along with either a paper or electronic copy of the summary leaflet. Details of how to access other documents on the Joint Plan website were provided in the letter or email, with an option of receiving paper copies also given if requested. Parish Councils were also sent a paper copy of the comments form.

- 2.12 Copies of the summary leaflet, background paper and comments forms were made available in all libraries, including mobile libraries throughout the Plan area and in the offices of each of the three authorities, including those of the District and Borough Councils within the NYCC area. Details of the locations where the documents were available is contained in Appendix 2G.
- 2.13 In recognition of the fact that the consultation information was displayed on North Yorkshire County Council's website, most consultation emails and letters were being sent from North Yorkshire County Council and responses were to be sent back to North Yorkshire County Council. Contact details for the City of York Council and the North York Moors National Park Authority were placed on the Joint Plan website in order to assist residents or others in contacting their relevant authority if they so wished.

Consultation on supporting documents.

- 2.14 In addition to the above, meetings were also arranged to enable more focussed discussion to take place with specific groups and organisations. A workshop was planned with representatives of the aggregates industry but unfortunately due to a lack of attendees this was unable to go ahead A list of invitees is available in Appendix 2H (further details are contained in section 7 of this document. Instead, an Aggregates Issues Paper was sent to all aggregates organisations, invited to the workshop, seeking their comments on specific aggregates questions.
- 2.15 The Scoping Report for the Sustainability Appraisal identifies the sustainability issues for the area and, from this, identifies sustainability objectives and a methodology for assessing the sustainability impacts of the Plan. Consultation with the 'consultation bodies' is required on the Scoping Report for the Sustainability Appraisal under the Strategic Environmental Assessment Directive (SEA). The consultation bodies for the purpose of SEA are English Heritage, the Environment Agency and Natural England. However, due to the topic being covered and the extent of the area of the Joint Plan it was considered sensible to carry out a wider consultation. Each consultee identified in Appendix 2D was therefore also made aware of the consultation on the Scoping Report.
- 2.16 The documents produced as part of the consultation on the Scoping Report were:
 - Scoping Report (including two annexes containing the Appendices)
 - Scoping Report Comments Form (separate to the general comments form) These were made available on the Sustainability Appraisal pages of the Joint Plan website (see Appendix 2I).
- 2.17 In addition, two workshops were held in June 2013 with stakeholders to discuss in more detail the proposed sustainability objectives and proposed site assessment methodology.

Responses to Consultation

2.18 A total of 256 comments were received from 89 respondents. A list of respondents is available in Appendix 2J The main issues raised as part of the consultation were:

Minerals

Mineral Supply

- Ensure supply of locally sourced building and roofing stone is maintained, especially for local use.
- Ensure flexibility within in the Plan to respond to changes in the economic climate.

- The Plan needs to make clear predictions about requirements at the end of the Plan period.
- Do not support the continued use of fossil fuels
- The on-going supply of sand and gravel to adjoining areas (North East Region and Tees Valley area) should be maintained at levels similar to existing demand.
 Additional provision should be provided from reserves from Tees Valley area and West Yorkshire.
- Future provision should be based on 2007 levels.
- Support the division of landbanks into North/South distribution areas.
- The Plan should recognise the wider uses of silica sand and magnesian limestone.
- Crushed Rock- adequate provision should be made to prevent an increase in requirements from Durham area.

Locational approach

- Allow small-scale extraction to ensure continuity of supply.
- No further extraction should take place in the National Park and Areas of Outstanding Natural Beauty (AONBs).
- Support was given to extensions to existing quarries rather than opening up of new ones.
- The strategy should adopt an approach which seeks to locate sites close to intended market.
- Maintain supply by making specific site allocations and preferred areas.

Safeguarding

- Support safeguarding of important minerals to ensure continuity of supply.
- A range of views were expressed on a suitable approach to safeguarding, suggestions included: small-scale quarries which may only be used for specific projects and existing and potential mineral sites should be safeguarded. Specific mention was given to the safeguarding of underground coal resources.

Alternative sources of Supply

• Representations considered that the strategy should encourage the uses of alternatives to primary aggregates and adopt an approach which concentrates on maximising use of alternatives.

Restoration

- A range of views were received in relation to an appropriate approach to restoration however the predominant view was for a preference towards restoration which includes habitat creation with aims to achieve biodiversity enhancements. Other views were expressed about restoration to wetland to contribute to flood mitigation, and restoration to previous state thorough the use of landfill.
- Representations recommended that the Joint Plan should identify a strategic approach to restoration though a co-ordinated restoration led plan.

Environment and Amenity

 Respondents identified a number of environment and amenity issues includingthe protection of landscape, specifically in the National Parks, AONBs, the protection of BMV land and the protection of historic assets and designations.

Transport

 Representations sought to reduce the distances travelled and maximise the use of alternatives to road transport.

Fracking

• It was identified that the Joint Plan needs to address the issues associated with fracking. There was an overall view that fracking should not be permitted within the Plan area.

Waste

Locational Approach

- Locate waste management facilities close to sources of arisings (major population/ economic areas)
- Consider co-location of new waste sites with existing sites or with complementary uses.
- The Joint Plan should adhere to the proximity principle and treat waste as close to source as possible, reducing transport distances and carbon emissions.
- Provide a good distribution of localised solutions across the Plan area.
- Identify specific sites within the Plan.
- Locate sites away from residential dwellings.
- Provide facilities to enable local residents to recycle as much waste as possible.
- Enable energy from waste provision to be maximised.

Cross-Boundary Issues

- Maximise use of waste management facilities at sites outside the Plan area (north and south)
- Do not allow importation of waste into the Plan area.

Facility types

- A range of waste management technologies should be considered.
- A range of views in relation to the use of incineration were raised. Some support was expressed for incineration although the majority of respondents who raised this issue considered incineration should not be included within the Plan.
- A range of views were expressed with regards to the continued use of landfill.
 Although some recognition for the on-going need for landfill was identified, most respondents preferred not to allow landfill in the plan area.

Environment and Amenity

- Protect, conserve and enhance the local natural and historic environment including habitats and water.
- Consider the operation and management of facilities to reduce environmental and amenity impacts
- Reduce traffic impacts including carbon emissions.

<u>General</u>

- There should be a preference in the plan to treat waste as high up the hierarchy as possible, prevent waste from arising. Reuse and recycling should be a priority.
- Local Authority Collected Waste, Hazardous Waste and Waste Water needs to be addressed in the Joint Plan.

Priorities for the Plan

Minerals

- Restoration should be a priority for the Joint Plan, including restoration to previous state, providing opportunities for biodiversity enhancements, recreation facilities and maximising benefits for local communities.
- Provide appropriate sites across the whole of the plan area.
- Provide flexibility in supply to take account of changing circumstances

• Site management, operation and restoration

Waste

- Cross-boundary issues maximise waste management facilities at sites outside the Plan area.
- Move waste up the hierarchy prioritising waste reduction and encouraging re-use /recycling
- Plan for a number of small facilities across the plan area
- Maximise opportunities from waste-related development, e.g. energy from waste (EFW)

Environment and Amenity

- Protect, conserve and enhance the local natural and historic environment including habitats, water and soil.
- Maximise benefits from minerals and waste developments, including EFW, environmental enhancements, potential for mitigation to climate change and employment opportunities.

Sustainable Development

- Ensure the plan clearly defines sustainable development and the appropriate balance between economic, environment and social consideration.
- 2.19 A further 297 comments were received specifically in relation to the Sustainability Appraisal from 46 respondents, and these are summarised in the First Consultation Sustainability Appraisal Consultation Outcomes Report: (www.northyorks.gov.uk/mwsustainability).

How have the responses been taken in to account?

2.20 We used the responses to the consultation to help us to identify the key strategic priorities for the plan, to develop an appropriate vision for the area and to develop the evidence base for the Plan. A summary table of the key messages and how these were considered in the development of Issues and Options is available at Appendix 2K. A more comprehensive summary of the comments received and the Joint Plan Authorities response can be found on our website:
www.northyorks.gov.uk/mwjointplan

3. Issues and Options Consultation (February - April 2014)

- 3.1 The Issues and Options stage provided a further opportunity for engagement on relevant issues and potential policy responses.
- 3.2 A specific Issues and Options consultation document was produced and an extensive public consultation ran for eight weeks from 14th February to 11th April 2014. The purpose of the consultation was to seek views on the issues identified and on the potential approaches (options) to address these. Details of the consultation and all of the consultation documents were available on, or linked from the consultation webpage www.northyorks.gov.uk/mwconsult. As part of the consultation, comments were also sought on the sites which had been submitted as part of the previous 'call for sites' exercises.

Who we consulted

- 3.3 Relevant 'specific' and 'general' consultees as identified in the 2012 Regulations were contacted either by letter or by email (Appendix 3A). 'Prescribed bodies' identified in the 2012 Regulations and the 2011 Localism Act for the purposes of the Duty to co-operate were also consulted, and full details of all those consulted is contained in Appendix 3E. A reminder email or postcard was sent to each of the 'specific' consultees and Parish Councils two weeks prior to the close of the consultation.
- 3.4 In addition to these consultees, the three authorities have a large number of other organisations and individuals contained on their consultation databases and each of these was also contacted by either letter or email. For Data Protection purposes details of the individuals consulted are not shown in this report, a total of 6,620 individuals were directly consulted.

How we consulted

- 3.5 The main consultation documents upon which comments were sought were:
 - Issues and Options consultation document (containing information on the sites which had been put forward for consideration);
 - Sustainability Appraisal Update Report (containing detailed assessments of the draft vision and objectives and each of the options); and
 - Draft Site and Area Assessment Methodology (following on from the targeted consultation undertaken previously).
- 3.6 To facilitate the consultation, a range of consultation material was produced. Particular consideration was given to the fact that the main Issues and Options document and the accompanying Sustainability Appraisal Update Report were lengthy and, in some places, fairly technical. The following items were produced:
 - Summary leaflet 8-page A5 leaflet containing information about the Joint Plan, details of why people may wish to be involved, the draft vision and objectives, details about the Sustainability Appraisal and the Site and Area Assessment and details of how to obtain further information, view the consultation documents and respond to the consultation.
 - Brief Guide to the Issues and Options Consultation this A4 leaflet provided additional information to the summary leaflet on what is contained in the main Issues and Options document.

- Sustainability Appraisal Non-Technical Summary leaflet this provided a summary of the purpose of Sustainability Appraisal, its relevance at the Issues and Options stage and how to find more information.
- Comments Form (three comments forms were available, one relating to the main Issues and Options document, one relating to the Sustainability Appraisal and Habitats Regulations Assessment and one related to the Sites and Area Assessment).

All documents listed above are available to view on our webpages www.northyorks.gov.uk/mwjointplan

- 3.7 The evidence base material which was available at the time was also published on the Joint Plan website. Where necessary this was updated between the First Consultation and Issues and Options consultation. This was made available to help inform consultation responses and consisted of:
 - Demographic and Economic Evidence paper
 - Environmental Evidence paper
 - Minerals Specific Evidence (NYCC area)
 - Waste Specific Evidence (NYCC area)
 - Cross-cutting Issues (Plan area)
 - North York Moors National Park Minerals Technical Paper
 - North York Moors National Park Waste Technical Paper
 - City of York Council Minerals and Waste Technical Paper
 - Safeguarding of Minerals Infrastructure Paper (NYCC area)
 - Cross Boundary Minerals Safeguarding (NYCC area)
 - Minerals and Waste Topic Papers
 - Aggregates Discussion Paper
 - Minerals spatial sub-areas table
 - Derivation of options at Issues and Options stage
 - Managing Landscape Change (NYCC area)
 - North Yorkshire Sub-Region Waste Arisings and Capacity Requirements (Interim Report and Final Report)
- 3.8 The Issues and Options consultation was publicised through a range of means consisting of:
 - Press release issued jointly by the three authorities, plus an additional 'reminder' press release two weeks prior to the close of the consultation (see Appendix 3B for a selection of the articles);
 - Article in the NYCC electronic newsletter NY NOW (4,014 subscribers);
 - Posters displayed in libraries and on parish council notice boards (see Appendix 3C);
 - Twitter and Facebook announcements by all three authorities for screenprints an estimated 5,543 people saw the Facebook posts and the Twitter post potentially reached 27,596 followers);
 - Information on the Joint Plan webpage (see Appendix 3D).
- 3.9 All consultees were sent details of the consultation along with either a paper or electronic copy of the summary leaflet. Details of how to access other documents on the Joint Plan website and how to make comments were provided in the letter or email, with an option of receiving paper copies if requested.
- 3.10 Copies of the summary leaflet, Background Paper and comments forms were made available in all libraries, including mobile libraries throughout the Plan area, and in the offices of each of the three authorities, including those of the District and Borough

- Councils within the NYCC area. Details of the locations where the documents were available is contained in Appendix 3F.
- 3.11 In recognition of the fact that the consultation information was displayed on North Yorkshire County Council's website, most consultation emails and letters were being sent from North Yorkshire County Council and responses were to be sent back to North Yorkshire County Council. Contact details for the City of York Council and the North York Moors National Park Authority were placed on the Joint Plan website in order to assist residents or others in contacting their relevant authority if they so wished.
- 3.12 In addition to the above, drop-in sessions were held in 10 libraries across the Joint Plan area and in the City of York Council's main headquarters. These were advertised in the press releases, on the posters, on the consultation page of the Joint Plan website and within the letters and emails sent directly to consultees. The drop-in sessions were held from either 1pm 6pm or 2pm 7pm (depending on library opening times). Detail of when and where these sessions were held is available in Appendix 3G. The drop-in sessions provided the public with an opportunity to ask any questions or discuss any aspect of the Joint Plan or the Issues and Options consultation with planning officers from the three authorities.

Consultation on supporting documents

- 3.13 Consultation was also carried out on the methodology for the Habitats Regulations Assessment and initial screening assessment of each of the options, with the main report being included on the consultation pages of the Joint Plan website and a specific question included on the Sustainability Appraisal Response Form.
- 3.14 Consultation also took place on the draft Site and Area Assessment Methodology, following on from the targeted consultation which took place in summer 2013 and a separate webpage provided specific details of this. A separate comments form was also available for providing comments relating to the Site and Area Assessment.

Responses to consultation

- 3.15 A total of 2,408 comments were received from 332 respondents. A full list of respondents is available in Appendix 3H. All the comments received were recorded in the consultation database and a report detailing the responses in question order was produced and made available to view on NYCC website following the close of the consultation. The Summary of Responses document can be found on our website: www.northyorks.gov.uk/mwjointplan.
- 3.16 A total of 92 people attended the drop-in sessions, most of whom were members of the general public. The main issues raised at the drop-in sessions related to fracking or potash and concerned enquiries about the sites within the consultation, although a number of other topics were raised by a smaller number of attendees. A full list of the issues raised, and details of those who visited the sessions is contained in Appendix 3G.

How have the consultation responses been taken into account?

3.17 As the consultation document asked a number of specific questions about detailed subject areas (id boxes) it is not possible to provide a summary of the consultation comments within this section of the document. A full summary of the responses received, and an overview of how the comments have been used in the development of the Plan, is available to view on our website www.northyorks.gov.uk/mwjointplan.

3.18 To help the Joint Plan progress to the next stage (Preferred Options), the Joint Plan Authorities prepared proformas for each of the Policy Option Boxes and Chapters presented in the Issues and Options Consultation. These proformas present a summary of the evolution from issue to policy and contain summary information on the responses received and the Joint Plan Authorities' response to the comments, as well as a brief discussion around the evolution of the preferred option. The Proformas can be viewed at:www.northyorks.gov.uk/mwjointplan. A table containing the three authorities' responses to the comments received, in relation to specific policies, can be found in Appendix 31. A summary of the comments received in relation to specific site allocations is contained in Appenidx AA.

4. Supplementary Sites Consultation (January - March 2015)

- 4.1 The need to carry out a Supplementary Sites consultation arose as a result of new sites, or additions and revised information, in respect of previously submitted sites, being submitted during the Issues and Options Consultation stage.
- 4.2 The Supplementary Sites consultation ran for eight weeks from 14th January to 13th March 2015. The purpose of the consultation was to provide an opportunity for members of the public and other interested parties to comment on the new or revised sites. Details of the consultation and all of the consultation documents were available on or linked from the consultation webpage www.northyorks.gov.uk/mwconsult. As part of the consultation, comments were also sought on the sites which had been submitted as part of the previous 'call for sites' exercises.

Who we consulted

- 4.4. Relevant 'specific' and 'general' consultees as identified in the 2012 Regulations were contacted either by letter or by email. A full list of those contacted is contained in Appendix 4A. 'Prescribed bodies' identified in the 2012 Regulations and the 2011 Localism Act for the purposes of the Duty to Co-operate were also consulted, and details of these are also contained in Appendix 4A.
- 4.5 In addition to these consultees, the three authorities have a large number of other organisations and individuals contained on their consultation databases and each of these were also contacted by either letter or email. For Data Protection purposes, details of the individuals consulted are not shown in this report, however a list of organisations consulted is contained in Appendix 4A labelled as 'other'. A total of 12,295 individuals were directly consulted.

How we consulted

- 4.6 The main consultation documents upon which comments were sought were:
 - Supplementary Sites Consultation
- 4.7 The Supplementary Sites Consultation was publicised through a range of means consisting of:
 - Press release issued jointly by the three authorities (see Appendix 4A for a selection of the resultant articles):
 - Article in the NYCC electronic newsletter NY NOW (4,014 subscribers);
 - Information on the Joint Plan webpage (see Appendix 3C).
 - Reminders were sent out via 'Twitter' (14,800 Followers NYCC and 13,000 CYC)
 - Information on the Joint Plan Website
- 4.8 All consultees were sent details of the consultation. Details of how to access other documents on the Joint Plan website and how to make comments were provided in the letter or email, with an option of receiving paper copies if requested. A copy of the consultation letter is available to view in Appendix 4B.
- 4.9 Copies of the Supplementary Sites Consultation document were made available in all libraries, including mobile libraries throughout the Plan area and in the offices of each of the three authorities, including those of the District and Borough Councils within the NYCC area. Details of the locations where the documents were made available is contained in Appendix 4C.

4.10 In recognition of the fact that the consultation information was displayed on North Yorkshire County Council's website, most consultation emails and letters were sent from a dedicated mwjointplan email account, hosted by North Yorkshire County Council. Instructions to respond to the dedicated email were provided. Contact details for the City of York Council and the North York Moors National Park Authority were placed on the Joint Plan website in order to assist residents or others in contacting their relevant authority if they so wished.

Responses to consultation

- 4.11 A total of 608 comments were received from 329 respondents. A full list of respondents is available in Appendix E. All the comments received were recorded in the consultation database and a report detailing the responses was produced and made available to view on NYCC website following the close of the consultation.
- 4.12 A summary of responses received during this consultation stage, together with a summary of comments received about the sites at the main Issues and Options consultation stage, are available to view in Appendix AA.

How were the comments taken into account

4.13 Comments received during this Supplementary Sites Consultation, along with those received on sites during the Issues and Options Consultation (See Section 3), have been used to inform the assessment of the sites. Issues raised during the consultation regarding the proposed sites have been considered through the Site Assessment process and where relevant, have led to the the identification of the key development principles accompanying the proposed site allocations. A more comprehensive summary report for both the Issues and Options and Supplementary Sites Consultations can be viewed on our website www.northyorks.gov.uk/mwjointplan

5. Preferred Options Consultation (November 2015- January 2016)

- 5.1 Although not a specific requirement of the 2012 Regulations, the Preferred Options Consultation stage was considered a key stage in the planning process. It provides an opportunity for members of the public, statutory bodies and other interested parties to comment on the preferred approach before formal pre-submission Publication.
- 5.2 Given that the consultation was running over the Christmas and holiday period, the Preferred Options consultation ran for nine weeks from 16th November to 15th January 2016. The purpose of the consultation was to provide an opportunity for members of the public and other interested parties to comment on the authorities' preferred policy approach and sites which the authorities' have identified as 'preferred' for inclusion within the Plan. Details of the consultation and all of the consultation documents were available on or linked from the consultation webpage: www.northyorks.gov.uk/mwconsult.
- 5.3 To raise awareness of the forthcoming consultation, a press release was issued prior to the launch of the consultation. A sample of resulting articles is available in Appendix 5A.

Who we consulted

- 5.4. Relevant 'specific' and 'general' consultees as identified in the 2012 Regulations were contacted either by letter or by email. 'Prescribed bodies' identified in the 2012 Regulations and the 2011 Localism Act for the purposes of the Duty to Co-operate were also consulted. Details of all those who were consulted are also contained in Appendix 5B.
- In addition to these consultees, the three authorities have a large number of other organisations and individuals contained on their consultation databases and each of these was also contacted by either letter or email. A total of 11,074 individuals (1165 NYCC+ 35NYM + 10,923CYC) were directly consulted. Appendix 5B contains the full list of all consultees. For Data Protection purposes details of the individuals consulted are not shown in this report.

How we consulted

- 5.6 The main consultation documents upon which comments were being sought were:
 - Preferred Options Consultation and Appendices
 - Sustainability Appraisal
 - A summary leaflet
 - Sustainability Appraisal summary leaflet (containing information about the various assessments which are involved in the plan making process)
- 5.7 The Preferred Options Consultation was publicised through a range of means consisting of:
 - Press release issued jointly by the three authorities (see Appendix 5A);
 - 'Hero Panel⁵' on the NYCC website front page for the duration of the consultation.
 - Article in the NYCC electronic newsletter NY NOW (4,014 subscribers);

Minerals and Waste Joint Plan

⁵ The 'Hero-Panel' is the the promotional banner on the NYCC webside 'home page' it is used to promote key news and activity undertaken by the Authority.

- Advert on Plasma screens in Libraries (NYCC)
- Information on the Joint Plan webpage (see Appendix 5C).
- Notification via 'Twitter' (17,000 Followers NYCC 22,000 cyc)
- Posters in all libraries and parish council notice boards (see Appendix 5E)
- Parishes with preferred sites in their area were sent detailed site plans by way of extracts of Appendix 1 of the Preferred Options Consultation (see Appendix 5D for an example)
- Individual twitter posts for each of the drop-in sessions held were issued.
- 5.8 All consultees were sent details of the consultation. Details of how to access the main consultation and other documents on the Joint Plan website and details on how to make comments were provided in the letter or email, with an option of receiving paper copies if requested. An electronic response form was developed and made available on the website, in addition downloadable version of the response form was also made available. www.northyorks.gov.uk/mwconsult. Reminders were sent two weeks before the close of the consultation.
- 5.9 Copies of the Preferred Options Consultation document were made available in all libraries, including mobile libraries throughout the Plan area and in the offices of each of the three authorities, including those of the District and Borough Councils within the NYCC area. Details of the locations where the documents were made available is contained in Appendix F.
- 5.10 In recognition of the fact that the consultation information was displayed on North Yorkshire County Council's website, most consultation emails and letters were being sent from North Yorkshire County Council and responses were to be sent back to North Yorkshire County Council. Contact details for the City of York Council and the North York Moors National Park Authority were placed on the Joint Plan website in order to assist residents or others in contacting their relevant authority if they so wished.
- 5.11 In addition to the above, drop-in sessions were held in 16 locations across the Joint Plan area. The events were advertised in the press releases, on the posters, on the consultation page of the Joint Plan website and within the letters and emails sent directly to consultees. Twitter notifications were also sent for each event, one a week before the event, one day before the event followed by a reminder sent on the day. The drop-in sessions were held during the afternoons and evening within the hours of 12 7pm; the exact times were dependent on the availability and opening times of the specific venue. Full details are available in Appendix 5E. The drop-in sessions provided the public with an opportunity to ask any questions or discuss any aspect of the Joint Plan and the Preferred Options consultation with planning officers from the three authorities. Approximately 186 people attended the events. A summary of the topics raised during the drop-in sessions is available in Appendix 5G.

Responses to consultation

- 5.12 A total of 2,934 comments were received from 603 respondents, including comments from individuals who had utilised a standardised response. A full list of respondents is available in Appendix H. All the comments received were recorded in the consultation database and a report detailing the responses was produced and made available to view on NYCC website following the close of the consultation.
- 5.13 A summary of responses received during this consultation stage, together with a summary of comments received about sites at the Preferred Options stage, are available to view in Appendix 5I. A summary of the comments received in relation to specific site allocations is contained in Appenidx AA.

How have the consultation responses been taken into account?

5.14 The consultation document asked for views on whether the preferred policies were supported, and if not, why? To help the Joint Plan progress to the next stage (Publication) the Authorities prepared proformas for each of the Policies and Chapters presented in the Consultation. These proformas summarised how various issues had progressed, during the preparation of the draft plan. The Proformas can be found within the document called 'Detailed audit trail of policy development (October 2016)' which is available to view on the Joint Plan website at:

www.northyorks.gov.uk/mwjointplan. A table containing a summary of the representations and the three authorities' responses to the comments, and how they were taken forward, can be found in Appendix 5I. A report containing a more comprehensive summary of the representations is available to view on on website:

www.northyorks.gov.uk/mwjointplan.

6 Consultation on Evidence Base and Supporting Documents

Throughout the preparation of the Minerals and Waste Joint Plan the authorities have prepared a number of evidence base documents and supporting information which have been used to inform the preferred approaches taken in the Joint Plan. A number of these have been developed through consultation with key stakeholders. The following section provides a brief overview of the different consultations which have been undertaken on the various different evidence base documents. All evidence documents were made available on the Joint Plan webpages at the Issues and Options and Preferred Options stages, and when the Plan was published.

North Yorkshire Sand and Gravel Assessment

6.2 In order to ensure that the Plan is developed using the most up-to-date available evidence base, British Geological Survey (BGS) were commissioned to undertake an assessment of the Mineral resources in the Plan area. As part of this work Consultation with mineral industry representatives was undertaken to ascertain current physical and geological criteria for extraction. In total 8 active minerals operators were contacted along with the Minerals Products Association as the trade organisation of the Minerals Industry. Details of the consultation, including copies of the survey and contact information can be found in the North Yorkshire Sand and Gravel (2011) report available on: www.northyorks.gov.uk/mwevidence

Mineral Safeguarding Areas

6.3 BGS was commissioned to undertake a detailed assessment of minerals in the Plan area and identify areas for mineral safeguarding. As part of this work consultation was undertaken with representatives of the minerals industry and Neighbouring Mineral Planning Authorities. Details of the consultation undertaken can be found in the BGS report Mineral Safeguarding Areas for North Yorkshire County Council available on: www.northyorks.gov.uk/mwevidence

Sustainability Appraisal

- 6.4 The Sustainability Appraisal Scoping Report was consulted on from 17th May 2013 to 28th June 2013 and revised in line with the consultation responses received (consultation comments can be viewed in a Consultation Outcomes Report (Feb 2014) available on the Joint Plan website. During the Scoping stage consultation two workshops were held, the first on 7 June 2013 in York and the second on 12 June 2013 in Northallerton.
- 6.5 Consultation on the Sustainability Appraisal took place alongside both the Issues and Options consultation (February 2014 up to the 11th April 2014), and the Preferred Options consultation (16th November 2015 and 15th January 2016). These documents were placed on the Joint Plan Sustainability Appraisal web page alongside a questionnaire and response form. In addition, copies of the SA documents, including assessments of sites, and HRA and SFRA documents and the questionnaire were placed on the main Minerals and Waste Joint Plan consultation web page.

Sites and areas Assessment

- 6.6 During summer 2013 The Site Assessment Methodology was drafted using input from the Sustainability Appraisal workshops carried out during the Regulation 18 First Consultation stage. The Site Assessment Methodology provides a framework for identifying the suitability of sites for minerals or waste development, informing the selection of preferred sites. Targeted consultation took place in August and September 2013 with a range of bodies and the consultation was also placed on the Joint Plan website. A summary of the responses received and how they were addressed is contained in the First Consultation Sustainability Appraisal Consultation Outcomes Report.
- A revised methodology was produced in early 2014 and made available for comment alongside the Issues and Options consultation on the Joint Plan. The outcomes of this exercise were included in a Site Identification and Assessment Methodology and Scope Summary of Consultation Findings (Spring 2014 Consultation) report in January 2015. Responses were received from 3 District Councils and the Environment Agency and English Heritage, as well as other interested parties.
- 6.8 The identification of suitable sites for inclusion in the Joint Plan required input from a wide range of different stakeholders at different times. As well as the wider consultation activities undertaken, a number of other activities were carried out. In order to help assess sites a site assessment panel was set up and invited to provide input into the sites either though workshop sessions or via electronic correspondence. A detail report of the site assessment panel sessions held is available at: northyorks.gov.uk/sustainability.
- 6.9 Following the Preferred Options consultation the need to identify additional sand and gravel capacity in the Southern distribution area was identified. This led to the preparation of an Areas of Search paper which was circulated to site assessment panel members for comments.
- 6.10 The outcomes of the panel workshops and consultation on the Areas of Search paper have been used to inform decisions on suitable sites and areas which will be taken forward within the Plan.

Local Aggregate Assessment

- 6.11 The NPPF has placed a new requirement on mineral planning authorities (MPAs) to prepare a Local Aggregate Assessment (LAA), either individually or jointly with other MPAs. The four MPAs in the North Yorkshire sub-region (North Yorkshire County Council, City of York Council and the Yorkshire Dales and North York Moors National Park Authorities) have worked jointly to produce a LAA for the North Yorkshire sub-region. The purpose of the Assessment is to assess issues relating to the demand for, and supply of, aggregate in the area, including an analysis of supply options and how these can be addressed.
- 6.12 Work on the sub-regional LAA began in 2012. Although there is no formal requirement to consult in the preparation of LAAs, Government guidance indicates that MPAs should submit them to the relevant Aggregates Working Party for consideration and scrutiny. In preparing the LAA for the sub-region, and subsequent revisions, the four MPAs sought input from the aggregates industry and other relevant mineral planning authorities on the scope and content of the LAA.

Aggregates Supply Options Paper 2013

- 6.13 In April 2013 invitations were sent to Minerals industry representatives, inviting them to attend an Aggregates Workshop to provide an opportunity for key stakeholders to provide input into the developemnt of the Plan, clarify the key issues and identify those most critical to the Joint Plan, as well as identifying any important crossboundary issues relevant to aggregates supply which the Joint Plan should address. This was in order to help develop possible policy approaches and options which could be relevant.
- 6.14 Unfortunately due to the limited numbers available to attend the decision was taken to cancel the workshop. Nevertheless, the Joint Plan authorities were still keen to provide an opportunity for early engagement, and receive input into the development of potential Policy Options for the supply of aggregate minerals. As a result a detailed Discussion Paper was produced for consultation asking a series of questions relating to aggregate supply.
- 6.15 The Aggregate Discussion Paper was circulated to minerals industry representatives on the 31st May requesting comments to be received by 28th June 2013. Only two responses were received.

Forecasting demand for aggregates Paper June 2014

- 6.16 During the Issues and Options consultation representations were received from the Mineral Products Association suggesting that more work should take place on forecasting possible future demand for aggregate, particularly sand and gravel, in order to help ensure a more robust evidence base for the Plan.
- 6.17 In response to this a Discussion Paper on Forecasting Demand for Aggregates was prepared and circulated by email on the 11th July 2014 to representatives of the minerals industry, mineral planning authorities and the Local Economic Partnerships for comments. A list of consultees is available in Appendix 6A.
- 6.18 In particular the paper sought views on the merits of potential methods for forecasting outlined in the paper, and on the conclusions reached about the quantitative scale of provision for aggregate that could be made in the Joint Plan.

Cross-boundary safeguarding Paper (August 2014/ December 2014)

- 6.19 As part of the evidence base for the Joint Plan and in order to ensure that any significant cross boundary implications are considered, a Cross Boundary Safeguarding document was produced. The document was intended to help identify mineral resources which are safeguarded (or proposed to be safeguarded) near to or up to the boundary of the Joint Plan area, both within the Joint Plan area and in adjoining authority areas and to help ensure consistency of approach where necessary.
- An email was sent on the 13th August 2014 to all adjoining minerals and waste planning authorities seeking comments on the document. Responses were requested to be received by 12th September 2014. A reminder email was sent on the16th September 2014. In total 8 responses were received. As a result of the comments received the document was updated and made available once again for comment alongside the LAA in December 2014, during which time 3 further responses were received.

6.21 Following the identification of additional sand and gravel resources of potential commercial interest (glacio-lacustrine sand) the document was updated to reflect any new cross boundary safeguarding issues. As a result of this exercise one Authority, East Riding of Yorkshire Council, was identified as requiring further consultation and an email seeking comments was sent on the 15th July 2016.

Infrastructure Safeguarding Paper

6.22 This paper identified potential locations for safeguarding rail and water infrastructure which could be used for the transport of minerals, including railheads, railway sidings, stretches of railway which can be used for loading under licence and wharfs; and the potential for safeguarding other mineral supply infrastructure such as facilities producing concrete, coated roadstone concrete blocks, or gas supply infrastructure. In preparation of the document all District and Borough councils were contacted to help identify possible infrastructure for safeguarding. In total 19 minerals industry representatives and the 6 District and Borough Councils were consulted in December 2014. A list of consultees is available in Appendix 6A.

Appendices

Appendix 1: Joint Minerals and Waste plan communication strategy

1) Aim of the communications plan

The aim of the Communication strategy is to provide the foundation for communication carried out by North Yorkshire County Council (NYCC), City of York (CYC) and North York Moors National Park Authority (NYM) in relation to the preparation of the Joint Minerals and Waste Plan (Joint Plan). It aims to set out the principles of a structured framework for consultation and communication relating to the joint plan by identifying the key audiences for the Joint Plan and the key messages which will need to be communicated. In doing so the communication strategy will bring together the different requirements of each authorities Statement of Community Involvement (SCI), and identify the potential mechanisms available for undertaking the various stages of communication. The plan preparation process, including adoption is anticipated to cover the period March 2013 to April 2015.

2) Introduction

NYCC, CYC and NYM have agreed to work jointly in the preparation of a new planning policy document, known as the Joint Minerals and Waste Strategic Plan (the Joint Plan). Effective communication will be essential for the success of the Joint Plan. Additionally stakeholder involvement is an essential element of the preparation of new planning policy, with the views from stakeholders forming an essential part of the evidence base. Under the Planning and Compensation Act 2004 each authority has a requirement to prepare and adopt a Statement of Community Involvement which sets out details of how the Authority will involve individual, groups and organisations within the planning system. When developing their local plans all consultation must be carried out in accordance with the SCI and the specific requirements set out in legislation, failure to do so would lead to the Plan been found unsound by the Inspector during the Examination in Public. Furthermore legislation requires local planning authorities to 'cooperate' with a number of key groups involved in the plan making process. This communication strategy helps provide the framework for effective communication of the joint plan.

From the information presented above it is possible to identify a number of key messages/themes which need to be communicated through the plan preparation including,

- Joint working arrangements;
- Cooperation matters;
- Consultations about specific matters;
- Broad consensus building consultations, and
- Member involvement and sign off.

3) Review of Statement of Community Involvement

Consultation on the Joint Plan should be carried out in a consistent way, reflecting the requirements of each SCI. It is important that the approach taken at each stage of development is clearly identified at the onset of preparation. This will ensure that key messages for the plan can be communicated clearly and consistently whilst maintaining compliance with individual authority's requirements. It is therefore necessary to carry out an assessment of the requirements of the Statements of Community Involvement prepared by the three authorities.

North Yorkshire County Council Statement of Community Involvement (adopted 2006, Updated 2013)

NYCC SCI identifies 3 stages of plan preparation, identifying the specific purpose of the consultation and sets out the requirements for consultation at each of these stages. These stages are as follows;

- Stage 1- Setting the context, evidence gathering, issues identification and options generation
- Stage 2- Publication of the Plan
- Stage 3- Submission and Examination

Details of the specific requirements at each stage are set out on page 18. In addition the SCI recognises the fact that depending on the stage of plan making and the message that is to be communicated different methods of communication may need to be used. The SCI identifies a number of methods the council will consider using where further communication is needed.

City of York Statement of Community Involvement (Adopted 2007)

The City of York SCI sets out the Council's proposals for how the community will be involved in the production of planning documents and through consultation on planning applications. The SCI is broken down into four parts. Part one outlines the benefits of community involvement and sets out the aims and principles that will guide the Council when seeking to engage with the community and stakeholders. It also outlines who we intend to involve and identifies possible methods of involvement. Part two specifically sets out how we will seek to involve the community in the production of planning documents. Part three discusses community involvement in making decisions on planning applications. Part four outlines how we intend to resource the involvement set out in the SCI and also how we will monitor and review the success of this involvement.

North York Moors National Park Authority (Adopted 2006, addendums added in 2012 and 2013)

The North York Moors SCI sets out how and when consultation will take place at each stage in plan production. The SCI provides a degree of flexibility as to which consultation method(s) should be used at which stage as this will depend upon the nature of each plan. Appendix 4 sets out the type of consultation that would take place at each stage and Chapter 8 describes in detail the way in which different types of consultation methods may be used. The SCI also identifies the broad groups of people and organisations which may be directly contacted as part of consultations. It should be noted that the SCI is particularly out of date and relates to regulations for plan production which are no longer in force, although the broad principles of consultation remain relevant.

4) Key audiences

This section provides details of all the groups that need to be communicated with during preparation of the Joint Minerals and Waste Plan.

 North Yorkshire (excluding the Yorkshire Dales National Park), North York Moors National Park (including those areas outside North Yorkshire) and York residents including local businesses

- o 'Specific' and 'general' bodies as set out in the regulations
- o Prescribed bodies under the requirements of the Duty to Cooperate
- o Other national and local organisations
- o Other groups e.g. environmental and Amenity Groups.
- Minerals and Waste Industry
- o Parish Councils
- Councillors and MPs
- Media

5) Methods of Communication

Different groups of may need to be communicated with in different ways and their role in the plan making may vary. This section sets out the principles of who will be communicated with and identifies the various mechanisms available for this, although not every method will necessarily be appropriate or available at each stage of consultation or for every body included within the broad categories. It identifies the broad role each group will have throughout the project. This schedule may need to be updated and reviewed, depending on progress with the project.

Audience	Method	Role/ key messages
	Resident monthly e-newspaper	Local opinion and
All residents	(NY Now),	information.
	NYCC pages in local press	Identify a 'collective vision'
	(County wide coverage)	Identify local issues
	Websites	Provide opinion on local
	libraries	options
	Social media – forums / Twitter	
	Consultation documents	
	Letters	
	Posters	
	Leaflets	
	Moors Messenger (NYMNP)	
	Local Link (CYC)	
	Manned exhibitions	Don't Lance Called
(On a sifinit and	Meetings	Provide specialist
'Specific' and	Workshops/Focus	knowledge, information and
general 'bodies'	groups/Exhibitions	support
	Letters	'collective vision'
	Formal Consultations website	Identification of issues and
Prescribed Bodies	Meetings	options generation Collaboration on issues of
e.g LPAs/	Emails	mutual interest
Adjoining	Workshops/ Focus	Provide information relevant
Authorities ¹	Groups/Exhibitions	to the plan
/ tatrioritios	Surveys	Identification of issues and
	Telephone Discussions	options
	Formal consultation	'Collective vision'
L	Formal consultation	Collective vision

¹ Some bodies may fall within the scope of 'specific' and 'general' bodies as well as being prescribed bodies under the Duty to Cooperate

	Website	Consensus building
Minerals and Waste Industry	Meetings Emails Workshops/ Focus Groups/Exhibitions Surveys Telephone Discussions	Specialist knowledge and information 'collective vision' Identification of issues and options Consensus building
Other bodies/ organisations who we consider to have an interest in the plan (environment and amenity groups, local and national organisations.)	Meetings Emails Workshops/Focus Groups/Exhibitions Surveys Telephone Discussions Formal consultation Website	Specialist knowledge and information Identification of issues and options 'collective vision' Consensus building
Parish Councils	Workshops/Focus Groups/Exhibitions Presentations as requested. Surveys Newsletters Consultations Website	Local opinion and information. Identify a 'collective vision' Identify local issues Provide option on local options
All staff –at the 3 partner Authorities	Intranet Key Messages (NYCC) Email – all users; Chief Executive message (NYCC) Directorate/service newsletters (NYCC) Staff Bulletin (NYMNPA)	Dissemination of information about the joint working-raising awareness
Other Staff For example Staff involved in the project	Team meetings/briefings Guidance Intranet Email Letter	Plan preparation
Councillors	Electronic newsletter Briefings/Presentations Joint Committee Member Working/ Steering Group Executive Email Letter Website	Formal agreement on specific issues
Media – print online	News releases; specific to each stage, including reminders for the general public Website Press Adverts – as required at	Raising awareness

	specific stages	
	Social media	

The methods identified above will enable a structured approach to communication and consultations. It will allow the project team to identify the most appropriate methods for each audience, targeting the approach as and when is required. The details of this can be found in the section below

6) Key messages for the communications plan

This section provides a more detailed, but indicative, communication plan for the Joint Minerals and Waste Plan which can be used as a reference when progressing work on the strategy. It utilises the information gathered from the review of each statement of community involvement to ensure the plan is compliant with the requirements. The Table below identifies what messages we want to communicate to our audiences, for example, and in general terms when we will do it and how we will do it.

.

Formal Regulation	Main Objectives	Key Issues/ Messages	Possible Method	Target Audience
Commenc ement of the Plan	Raise awareness of the joint working arrangements amongst the partner Authorities	 Explain joint working arrangements Why we are doing it How it fits in with the wider corporate objectives of the authorities 	Intranet Key messages (NYCC) Chief Executive key messages (NYCC) Team Meetings	Internal staff
Reg 18 Initial Launch	 Fulfil Formal requirement under Regulation 18. Seek Consensus on Scope, overall approach to DPD. Raise awareness of JMWP and relevance. 	 Explain Joint Working, why we are doing it etc. What the DPD should cover What issues should be considered Identify locally distinct key concerns/ Issues. Why policies and sites are required. Vision and Strategic aims How to become involved. Call for Sites What will happen next Where to find out more information 	Short Booklet Open question on what the Minerals and Waste plan should contain. Response form with structured questions to help focus responses. Present potential issues that have been identified from previous work, which the strategy should be addressing to seek consensus.	Residents and local community, Minerals and Waste Industry, Environmental and Amenity Groups, Relevant national and local organisations Specific Consultees, Parish Councils Local Authorities
Reg 18	 Duty to Cooperate Gather additional information relevant to the generation of options in response to the key issues identified form evidence/response 	Discuss the key wider than local issues with the relevant prescribed bodies	Stakeholder Meetings/ Workshops	Minerals and Waste industry MW Planning Authorities, District/Borough Councils Prescribed bodies- as required
	Seek agreement on issues and options arising from Reg 18 consultation?	 Update on progress Seek agreement of identified issues and options 	Member working Group, Committees	Members
(Reg 18)	Present key issues and	Are the priorities / DPD objectives	Targeted Stakeholder-Workshops	industry, public and

Formal Regulation	Main Objectives	Key Issues/ Messages	Possible Method	Target Audience
Issues and Options Paper	possible options	 appropriate Is anything missing Are the key issues appropriate Is the vision appropriate for the area Are the strategic aims appropriate Identify new evidence/ refine existing evidence Seek views on potential policy options based on the evidence Is there sufficient evidence to develop options 	Web based Consultation Documents available on web, libraries, Council Offices (paper copies on request) Emails and letters to consultees on database Press releases Social media NYNow	Local Authorities • All Consultees + wider community
	Feedback on Issues and Options	 Provide feed back on the issues and options consultation Provide information about next steps 	Website	All
	 Refinement and firming up of vision/strategic aims Identify locally distinct issues and potential policy responses Consensus on delivery and monitoring Interactive consultation to key stakeholders on topics/themes. 	 Shaping of options- testing options. Are the chosen strategic options/sites etc the most appropriate? Is the plan sufficiently flexible to take account of future changes? Are there alternatives which need to be considered? Is there additional evidence that needs to be taken account of/refined? Firm up preferred options 	Workshops/ focus groups/exhibitions Meetings Letter / Email Survey	 Statutory Consultees Prescribed Bodies Minerals and Waste Industry National and Local Organisations Environment and Amenity Groups Parish Councils. Other respondents to Issues and Options consultation?
	Agree preferred approach	Seek formal agreement of the preferred approach	Member working group Committee/ executive meeting	Members

Formal Regulation	Main Objectives	Key Issues/ Messages	Possible Method	Target Audience
(Reg 18) Preferred Options	Produce "preferred Options"	 Develop draft "preferred spatial options/strategic sites Present wording of "Preferred Options" giving opportunity to obtain views on fully worked up policies. Views can be taken into account and options modified as required before progressing to Publication 	1) Series of meetings 2)Full Consultation - Emailing Paper/CD based documents(only PCs) 3)Make available at all libraries with response forms 4)Public exhibitions presenting preferred policy options/ strategic sites (target each to be locally specific – with info available on wider context) 5) Press releases and Social media NYNow E newsletter	1)Targeted Stakeholders (Representative cross section of Consultees) 2)All on consultation database 3)wider community 4)wider community 5) All
Reg 19	Produce Publication document (final Plan)	Discuss changes to Plan / wording for Publication plan with key consultees, to address issues arising at 'preferred options' (or draft plan) stage.	Meetings Telephone calls Consider use of workshops to address any fundamental issues	Targeted stakeholders
Reg 19	Agree document for publication	 Present feedback from preferred options consultation- how these have been taken into account What has changed in the Plan as a result Present Publication document for agreement 	Committee Meeting	Members
(Reg 19) Pre-	Consult on "Pre submission	Meet statutory requirements. Gather responses for independent	Full Consultation - Emailing / Sending Paper/CD	1) All

Formal Regulation	Main Objectives	Key Issues/ Messages	Possible Method	Target Audience
submission Publication	publication" DPD Comply with regulations Seek views on plan's conformity with Tests of Soundness	Inspector for Public Examination Full document which the Council considers sound. The most appropriate options presented against other reasonable alternatives.	based documents Make available at all libraries with response forms Press article/ NY Times Website Media – NY E Newsletter Moors Messenger (NYMNP) Press releases Social media	
Regulation 22	Submission of documents to secretary of State	 Notification of submission Information about what will happen next 	Website District and Borough Councils Offices Libraries Letter / Email	All (website, libraries and offices) All consultees on database (letters / emails)

Appendix 1A: Extract from Joint Plan webpage

Skip navigation | Accessibility | About us | A-Z | Contact us | Maps | Sitemap | Search | Mobile site | Text view





You are here: Home / Environment and planning / Planning / North Yorkshire minerals and waste plan / Minerals and waste joint plan





Share this page What are these services?



Minerals and waste joint plan







As minerals and waste planning authorities, ourselves, the City of York Council and the North York Moors National Park Authority are producing a minerals and waste joint plan.

The minerals and waste joint plan will, once finalised, set out new planning policies for minerals and waste developments across all three areas which will guide decisions on planning applications up to 2030.

The minerals and waste joint plan is intended to deal with key questions about future development such as:

- · where should future minerals and waste development be directed;
- · when should future development take place;
- · what sort of development should take place and how should it be implemented

Engagement with the public, the minerals and waste industry and other organisations is a key part of the process and will enable the authorities to take into account the views of anyone with an interest in the plan.

The minerals and waste joint plan first consultation is currently running and the consultation documents are available on the minerals and waste joint plan consultation page. The consultation will run until 28 June 2013. Any documents produced as part of the joint plan will be included on this page.

A sustainability appraisal will help to inform the development of the joint plan and sustainability appraisal reports will be published at the various consultation stages. A sustainability appraisal scoping report is currently out for consultation and is available on the minerals and waste joint plan consultation page. The consultation will run until 5pm on Friday 28 June 2013.

Reasons for the creation of a minerals and waste joint plan

New advice and guidance produced by the Government seeks to move towards enhanced working between local authorities on areas of common interest to achieve sustainable development. The nature of minerals and waste developments mean that often there are implications beyond individual planning authorities' boundaries.

Ourselves, the City of York Council and North York Moors National Park Authority have decided to produce a minerals and waste joint plan so that strategic issues can be addressed on a greater than local level and to help comply with the 'duty to co-operate'. Production of a joint plan is also expected to be more efficient than producing three separate plans.

Previous work carried out on developing minerals and waste plans

Relevant work which has previously been carried out in relation to the preparation of individual minerals and waste plans or policies, within the three authorities, will be used in the preparation of the new minerals and waste joint plan.

Timetable

The current timetable for production of the minerals and waste joint plan is summarised as follows:

Joint minerals and waste plan	Date
Preparation of a local plan	May 2013 - October 2014
Publication	December 2014
Submission	April 2015
Examination	June 2015 - August 2015
Adoption	October 2015

Keeping up to date with developments

This page will be updated regularly with the progress being made in development of the plan. Also, when relevant, update leaflets and notifications of consultations will be sent to contacts on the joint plan consultation database. If you would like to add your details to the consultation database in order to receive these updates, please contact us using the details below and remember to provide your postal address.

Consultation



Useful downloads

First consultation leaflet [1mb] [pdf] [new window]
First consultation response form [181kb] [pdf] [new window]
First consultation response form [1mb] [word] [new window]

First consultation background paper [658kb] [pdf] [new window]

Related Pages

 \Rightarrow Minerals and waste joint plan consultation

Weblinks

Please note: All external websites open in a new browser window and NYCC is not responsible for the content of external websites.

→ City of York Council [new window]
City of York Council website.

→ North York Moors National Park Authority [new window]
North York Moors National Park website

Contacts

Appendix 2A: Copy of Letter Sent to Specific and General Consultees and Other Consultees







Minerals and Waste Joint Plan

Ref: MWJointPlan/Reg18/May.2013

Dear Sir/Madam

Minerals and Waste Joint Plan (May 2013)

North Yorkshire County Council, the City of York Council and the North York Moors National Park Authority are producing a Minerals and Waste Joint Plan covering all three planning authority areas. The three minerals and waste planning authorities have responsibility for preparing a long term plan containing land use planning policies to help take decisions about matters such as where, when and how minerals and waste developments should take place.

The Joint Plan will be prepared over a number of stages. This First Consultation is being carried out in accordance with Regulation 18 of the Town and Country Planning (Local Planning) (England) Regulations 2012. It will be followed by several others, with the expected adoption date to be by the end of 2015. The main purpose of this First Consultation is to seek your views on what the Joint Plan should contain.

As part of this we are now seeking your views on a number of different consultations which are identified below.

Minerals and Waste Joint Plan - First Consultation

The enclosed consultation leaflet provides an introduction to some of the key issues relating to minerals and waste in the Joint Plan area and explains how you can make your views known. Further information including a background paper to the consultation is available on the Joint Plan website: www.northyorks.gov.uk/mwconsult

Representations should be made on the comments form, which is available electronically on the Joint Plan website: www.northyorks.gov.uk/mwconsult where it can be downloaded and returned to us at the address below.

Sustainability Appraisal

A Sustainability Appraisal will form an integral part of the preparation of the Joint Plan and will enable the environmental, social and economic impacts of the Plan to be addressed through its production. The Scoping Report, which sets out how the Sustainability Appraisal will be undertaken, is also being consulted on as part of the first consultation. A separate comments form containing detailed questions relating to the Scoping Report is available on the Joint Plan website.

Minerals and Waste Joint Plan, Planning Services, North Yorkshire County Council, County Hall, Northallerton, North Yorkshire, DL7 8AH Tel:0845 8727374 Email: mwjointplan@northyorks.gov.uk

City of York Council North York Moors National Park Authority North Yorkshire County Council

Call for Sites

In order to ensure that adequate waste management capacity and an adequate supply of minerals is provided, there is need to plan for future waste and minerals development and supporting infrastructure.

We are currently compiling an evidence base which will inform the Joint Plan. This will include consideration of the current capacity of waste facilities and the potential future capacity requirements, and consideration of the current levels of provision for mineral facilities and the potential future levels of provision we should plan for over the period to 2030.

As part of this work we will also need to identify potential sites and locations that may be suitable for future waste management and mineral development purposes.

In order to help ensure that preparation of the Joint Plan is informed by consideration of a range of options for future development, we are now asking interested parties such as landowners, minerals extraction and waste management companies to put forward outline proposals for sites or areas which may be suitable for waste or minerals development over the period to 2030. Further information about this process, including a briefing note and submissions form containing details on how to submit a potential site, are available at www.northyorks.gov.uk/mwconsult

Deadline for responses

The consultation period for the above consultations will run until Friday 28th June 2013 and all responses must be received by 5pm on that day.

Contact us for further information

If you have any general queries about any of these consultations please contact us using the details on the bottom of the front page of this letter. If you would specifically like to speak to someone in any of the authorities please use the contact details provided at the end of the letter.

Yours faithfully

Plans and Technical Services Team Leader, North Yorkshire County Council On behalf of:

City of York Council - Rebecca Harrison - 01904 551667 North York Moors National Park Authority - Andrea McMillan- 01439 772538 North Yorkshire County Council - Planning Policy- 0845 8727374

Appendix 2B: Example letter sent to Individuals (by the three separate Authorities)



Your ref: MWJointPlan/Reg18/May.2013

Planning Services

Trading Standards and Planning Services County Hall Northallerton North Yorkshire DL7 8AH

Tel: 0845 8727374

e-mail: mwdf@northyorks.gov.uk www.northyorks.gov.uk Tel: 08458 727374

Contact: Mr Rob Smith

Dear Sir/Madam

Minerals and Waste Joint Plan (May 2013)

We are writing to you because you have either responded to previous planning policy related consultations on the North Yorkshire Minerals and Waste Development Framework, or it is believed you may have an interest in the emerging Minerals and Waste Joint Plan (Joint Plan) as a result of previous correspondence you have had with ourselves.

North Yorkshire County Council, the City of York Council and the North York Moors National Park Authority have now decided to produce a Minerals and Waste Joint Plan covering all three planning authority areas. The three minerals and waste planning authorities have responsibility for preparing a long term plan containing land use planning policies to help take decisions about matters such as where, when and how minerals and waste developments should take place.

The Joint Plan will be prepared over a number of stages. This First Consultation is being carried out in accordance with Regulation 18 of the Town and Country Planning (Local Planning) (England) Regulations 2012. It will be followed by several others, with the expected adoption date to be by the end of 2015. The main purpose of this First Consultation is to seek your views on what the Joint Plan should contain. The consultation period for this stage of the Joint Plan will run until Friday 28th June 2013 and all responses must be received by 5pm on that day.

Consultation

The enclosed consultation leaflet provides an introduction to some of the key issues relating to minerals and waste in the Joint Plan area and explains how you can make your views known. Further information including a background paper to the consultation is available on the Joint Plan website: www.northyorks.gov.uk/mwconsult

Representations should be made on the comments form, which is available electronically on the Joint Plan website: www.northyorks.gov.uk/mwconsult and can be submitted electronically to mwjointplan@northyorks.gov.uk, or

by post (you do not need to use a stamp) to: BUSINESS REPLY SERVICE, Licence No DL358,
Minerals and Waste Joint Plan,
Planning Services, North Yorkshire County Council,
County Hall, Northallerton, North Yorkshire, DL7 8BR

A responsive County Council providing excellent and efficient local services

A Sustainability Appraisal will form an integral part of the preparation of the Joint Plan and will enable the environmental, social and economic impacts of the Plan to be addressed through its production. The Scoping Report, which sets out how the Sustainability Appraisal will be undertaken, is also being consulted on as part of the first consultation. A separate comments form containing detailed questions relating to the Scoping Report is available on the Joint Plan website.

Call for Sites

In order to ensure that adequate waste management capacity and an adequate supply of minerals is provided, there is need to plan for future waste and minerals development and supporting infrastructure.

We are currently compiling an evidence base which will inform the Joint Plan. This will include consideration of the current capacity of waste facilities and the potential future capacity requirements, and consideration of the current levels of provision for mineral facilities and the potential future levels of provision we should plan for over the period to 2030.

As part of this work we will also need to identify potential sites and locations that may be suitable for future waste management and mineral development purposes.

In order to help ensure that preparation of the Joint Plan is informed by consideration of a range of options for future development, we are now asking interested parties such as landowners, minerals extraction and waste management companies to put forward outline proposals for sites or areas which may be suitable for waste or minerals development over the period to 2030. Further information about this process, including a briefing note and submissions form containing details on how to submit a potential site, are available at www.northyorks.gov.uk/mwconsult

Data Protection

As work on the Joint Plan progresses we would like to keep you up to date with the work we do and provide opportunities for you to get involved in the preparation of the Joint Plan. All future correspondence on the Joint Plan will be carried out in partnership by the joint authorities. To do this we will need to share your name and contact details between the three authorities. Please note your details will only be used by the authorities for purposes related to the preparation of the Joint Plan.

If you do not want your information to be shared and/or no longer want to be involved in the preparation of the Joint Plan please notify us using the contact details on this letter, or email us at mwdf@northyorks.gov.uk

Yours faithfully

Plans and Technical Services Team Leader Planning Services

The Northern Echo

Consultation over future waste and minerals plans

4:24pm Wednesday 8th May 2013

VIEWS are being sought on planning issues relating to minerals and waste across North Yorkshire.

A Minerals and Waste Plan, setting out the policies which will govern developments such as quarries and their extensions, recycling centres, and waste treatment centres, is currently being worked on.

It is being developed jointly by all the relevant authorities to enable the issues to be examined on a wider scale and to pool plan-making resources.

It will also help to identify the appropriate sites for any new minerals and waste developments up until the year 2030.

More information is available at libraries and main council offices, and online at northyorks.gov.uk/mwconsult.

The consultation period runs from May 17 to June 28. Further consultations will be held as work progresses, before the final plan is adopted in 2015.

Back

© Copyright 2001-2013 Newsquest Media Group

Northern Echo (8th May 2013)

Have your say on waste sites

VIEWS are being sought on planning issues relating to minerals and waste across North Yorkshire.

A Minerals and Waste Plan, setting out the policies which will govern developments such as quarries and their extensions, recycling centres, and waste treatment centres, is currently being worked on.

It is being developed jointly by all the relevant authorities. It will also help to identify the appropriate sites for any new minerals and waste developments up until the year 2030.

More information is available at libraries and main council offices, and online at northyorks.gov.uk/mwconsult.

The consultation period runs from May 17 to June 28. Further consultations will be held as work progresses, before the final plan is adopted in 2015.



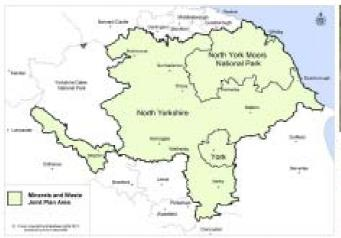




Minerals and Waste Joint Plan

Have your say!

The City of York Council, North York Moors National Park
Authority and North Yorkshire County Council are working
together to produce a Minerals and Waste Joint Plan, containing
planning policies for minerals and waste developments.







Send us your comments by Friday 28th June 2013.

You can view the consultation documents at any local library and Authority offices or on the Joint Plan website www.northyorks.gov.uk/mwjointplan

Please ring on 0845 8727374 or email mwjointplan@northyorks.gov.uk for further details

Appendix 2E: Joint Plan consultation webpage (First Consultation)





Share this page

What are these services?



First consultation leaflet [1mb] [pdf] [new window]

First consultation response form [181kb] [pdf] [new window]

First consultation response form [1mb] [word] [new window]

The consultation will run until 5pm on 28 June 2013.

download below

More information about matters covered by the leaflet are available in the First consultation background paper [658kb] [pdf] [new window] and in the Minerals and waste joint plan section.

minerals and waste in the three plan areas and marks the launch of the preparation of a joint plan. A first consultation leaflet and first consultation response form have been produced which asks what you think the joint plan should contain. Each are available to

Sustainability appraisal scoping document

Sustainability is a fundamental consideration in planning for minerals and waste development and as part of the joint plan process a sustainability appraisal must be carried out to examine any likely social, economic and environmental effects of the plan. The first stage in sustainability appraisal is the production of a scoping report. This sets out how the sustainability appraisal will be carried out. A consultation on the sustainability appraisal scoping report is taking place alongside the first consultation on the joint plan.

The minerals and waste joint plan sustainability appraisal scoping report can be viewed below:

Volume 1 - scoping report [1mb] [pdf] [new window]

Volume 2 - scoping report baseline [4mb] [pdf] [new window]

Volume 3 - scoping report appendices [1mb] [pdf] [new window]

Non- technical summary of the sustainability appraisal scoping document [469kb] [pdf] [new window]

Please download and return the Sustainability appraisal - comments form [1mb] [word] [new window] if you wish to comment on the sustainability appraisal scoping report consultation.

A dedicated Sustainability appraisal page is available to show work undertaken on the minerals and waste joint plan.

Site and area assessment and call for sites

A revised 🔁 Call for sites - briefing and guidance note [89kb] [pdf] [new window] and 👜 Call for sites - submission form [819kb] [word] [new window] have also been produced for operators, landowners and other interested parties to use to put forward potential new sites for minerals or waste development. Any sites which have been submitted previously will be carried forward for consideration and do not need to be resubmitted.

As part of the joint plan process a draft site and area assessment methodology is being developed in order to assess sites and areas for their sustainability implications. This methodology will be consulted upon in due course.

Further information regarding site and area assessments and call for sites is available on the sites and area assessment page.

Any future consultations which are part of the minerals and waste joint plan will be available from this webpage. Formal notification will be sent to consultees on our database. If you would like to receive information about the minerals and waste joint plan and/or details of any consultation we carry out, please contact us using the details below. Please note the information you provide will only be used for purposes associated with the minerals and waste joint plan.



→ Minerals and waste joint plan



Minerals and waste joint plan mwjointplan@northyorks.gov.uk Tel: 0845 8 727374

Full details for Minerals and waste joint plan

NYMNPA: Andrea McMillan policy@northyorkmoors.org.uk Tel: 01439 772700 Full details for NYMNPA: Andrea McMillan City of York Council: Rebecca Harrison integratedstrategy@york.gov.uk Tel: 01904 551356 Full details for City of York Council: Rebecca Harrison

Appendix 2F: Consultees (First Consultation)

Specific, General and Duty to Co-operate consultees

Consultee name	Consultee Type
English Heritage	Specific / DtC
Natural England	Specific / DtC
Environment Agency	Specific / DtC
Hambleton District Council (planning)	Specific / DtC
Scarborough Borough Council (planning)	Specific / DtC
Ryedale District Council (planning)	Specific / DtC
Craven District Council (planning)	Specific / DtC
Harrogate Borough Council (planning)	Specific / DtC
Selby District Council (planning)	Specific / DtC
Richmondshire District Council (planning)	Specific / DtC
East Riding of Yorkshire Council	Specific / DtC
Bradford City Council	Specific / DtC
Doncaster Metropolitan Borough Council	Specific / DtC
Leeds City Council	Specific / DtC
Pendle Borough Council	Specific / DtC
Wakefield City Council	Specific / DtC
Eden District Council	Specific / DtC
Cumbria County Council	Specific / DtC
Darlington Borough Council	Specific / DtC
Ribble Valley Borough Council	Specific / DtC
Yorkshire Dales National Park Authority	Specific / DtC
Lancaster City Council	Specific / DtC
Middlesbrough Council	Specific / DtC
Stockton-on-Tees Borough Council	Specific / DtC
Durham County Council	Specific / DtC
Redcar & Cleveland Borough Council	Specific / DtC
(planning)	Specific / Dic
NYCC Highways	DtC
Redcar & Cleveland Borough Council	DtC
(Highways)	Dio
Highways Agency	Specific
Network Rail	Specific
Office of Rail Regulation	DtC
York, North Yorkshire and East Riding Local	DtC
Enterprise Partnership	Dio
Tees Valley Unlimited	DtC
Leeds City Region LEP	DtC
Civil Aviation Authority	Specific / DtC
Homes and Communities Agency	Specific
National Grid Gas and Electric	Specific
Viking Gas	Specific
Egdon Resources	Specific
Dart Energy	Specific
Moorland Energy	Specific
Yorkshire Water Services	Specific
Northumbrian Water Ltd	Specific
The Marine Management Organisation	Specific / DtC
(MMO)	oposillo / Dio
NHS Clinical Commissioning Group-	Specific
Airedale, Wharfedale and Craven	-

NHS Clinical Commissioning Group - Vale of York	Specific
Health and Wellbeing Board- North Yorkshire NHS Redcar and Cleveland- South Tees Clinical Commissioning Group	Specific Specific
Redcar and Cleveland Health and Wellbeing Board	Specific
North Yorkshire Police and Crime Commissioner	Specific
North Yorkshire Police	Specific
North Yorkshire Fire and Rescue Service	Specific
Police and Crime Commissioner for	Specific
Cleveland	•
Cleveland Fire and Rescue Service	Specific
Cleveland Police	Specific
BT Group plc	Specific
CE Electric UK	Specific
National Grid Property Ltd	Specific
Scottish Power	Specific
Northern Powergrid	Specific
British Gas Plc	Specific
RWE Npower Plc.	Specific
Cable and Wireless World Wide	Specific
Mobile Operators Association	Specific
Virgin Media	Specific
Cable and Wireless	Specific
Castle Transmission Int Ltd	Specific
The Coal Authority	Specific
All Parish Councils within or adjoining the Plan area	Specific

General and Other Consultees

Federation of Small Businesses	Clifton Moor Business Association
Redcar and Cleveland Voluntary Development Agency	Churches Together in York
The Leeds, York and North Yorkshire Chamber of Commerce	York City Centre Churches
Ryedale Voluntary Action	Disabled Persons Advisory Group
Include Us In - York Council for Voluntary Service	Whitby and District Disablement Action Group
Voluntary Sector Forum for Learning Difficulties	York Coalition of Disabled People
20th Century Society	Mulberry Hall
3Ps People Promoting Participation	Muncaster Residents Association
5 LLP	Murray Brown & Son
A F Calvert	MWDF Members Working Group
A Reynard	Mytum & Selby Waste Management Ltd
A1 Skip Hire	Nathaniel Lichfield & Partners
AAH Planning	National Car Parks Ltd
Acomb Green Residents Association	National Centre of Early Music
Acomb Planning Panel	National Farmers Union
Acomb Residents	National Federation of Bus Users

Action Access A1079	National Federation of Gypsy Liaison Groups
Active York	National Health Service Commissioning Board
Age UK (Scarborough)	National Museum of Science & Industry
Age UK York	National Offender Management Service
Aggregate Industries	National Playing Fields Associations
All Saints RC School	National Rail Supplies Ltd
Allerton Park Estate	National Railway Museum
Alliance Planning	National Trust
Amec	Natural England
Amey Cespa Ltd (Allerton Waste Recovery Park)	Navigation Residents Association
AmeyCespa	New Earth Solutions Ltd
Ancient Monuments Society	Newby Hall Estate
Andrew Martin Associates	Newsquest (York) Ltd
Andy's Motor Spares	NF Seymour and Son
Anytime Waste Transfer Ltd	NHS Clinical Commissioning Group- Cumbria
Archdeacon of York	NHS Clinical Commissioning Group- Hambleton, Richmondshire and Whitby
Architectural & Creative Design & Ekorex	NHS Clinical Commissioning Group-
Homes Ltd	Harrogate and Rural
Architectural Stone Supplies	NHS England- North
Arriva Yorkshire	NHS- North Yorkshire Clinical
Asda St James Ltd	Commissioning Group Nidderdale AONB
ASDA Stores Ltd	NMSI Planning & Development Unit
Ashtenne Asset Management Ltd	North East Civic Trust
Ashtenne Industrial Fund LLP	North East Yorkshire Geology Trust
Askham Bryan College	North Star
Askham Grange	North York Moors Association
Associated British Foods plc	North Yorkshire & Cleveland Heritage Coast
Association of Drainage Authorities	North Yorkshire and York Forum for
Association of Drainage Authorities	Voluntary Organisations
Atisreal UK	North Yorkshire Geodiversity Partnership
Aviva	North Yorkshire Moors Railway
Aviva Life	North Yorkshire Sport
B.L.A.G	North Yorkshire Waste Action Group (NYWAG)
BAGNARA	Northallerton & District Local History Society
Bailey Skip Hire	Northallerton and District Voluntary Service Association
Bang Hair	NorthCountry Homes Group Ltd
Banks Development Division	Northern Gas Networks
Banks Group	Northern Rail
Barratt Developments PLC	Northern Trust
Barratt Homes (York) Ltd	Northminster Properties Ltd
Barratt Homes, Persimmon Homes, Miller	Novus Investments Ltd

Barry Crux and Company	Npower Renewables
Barton Residents' Association	NYCC - Natural Environment Team
Barton Willmore	NYCC Economic Development Unit
	NYCC Education
Barton Wilmore Partnership	NYCC Highways
BBC Radio York	NYCC Historic Environment Team
BDS	NYCC Planning DC (all DC officers)
Bean Sheaf Garage	NYCC Policy Performance and Partnership Unit
Beck Developments	NYCC PRoW
Bedale Skip Hire	NYCC Waste Management
Bell Farm Residents Association	NYnet
Bellway Homes Ltd	Oak City Ltd
Bellway Homes Yorkshire Ltd	Oakley Plant Ltd
Belvoir Farm Partners	Oddy Builders Ltd
BEST (Bentham: An Environmentally Sustainable Town)	Office of Government Commerce
Bettys Café Tea Rooms	Older Citizens Advocacy York
BHD Partnership	Older People's Assembly
Biker Wenwaste Ltd	O'Neil, Beechey, O'Neil Architects
Bio-Rad Laboratories Limited	O'Neill Associates
Bishop of Selby (Diocese of York)	O'Neill Associates
Bishophill Action Group	Opus Land (North) Ltd
Blackett, Hart & Pratt LLP	Osbaldwick Parish Council & Meadlands Area Residents Association
Blacklion Ltd	Owen Environmental Services
Block Stone Ltd	P Farrow & Sons Ltd
Bolton Emery Partnership	P&HS Architects
Boots plc	P&O Estates
Boroughbridge & District Chamber of Trade	Parish Council Group Against Allerton Waste Incinerator
Boroughbridge & District Historical Society	Park Grove Residents Association
Boulton and Cooper	Parochial Church Council Church of the Holy Redeemer
Bovis Homes Ltd	Passenger Transport Network
Bradford City Angling Association	Peacock & Smith
Bradley Brothers	Peacock & Smith (on behalf of J & L Pigg & Sons)
Bramhall Blenkharn Architects Ltd	Peacock Brothers
BRE	Peel Holdings (Environmental Limited)
British Aggregates Association	Performing Live Arts York (PLAY)
British Ceramic Confederation	Persimmon Homes
British Geological Survey	Petroleum Saftey Services Ltd
•	Discoulding Assets
British Gypsum British Horse Society	Piccadilly Autos Pilcher Properties

Association	
Broadacres	PLACE/Yorkshire Wildlife Trust
Brompton Autos	Places for People
Browns of York	PLANET
BTCV (York)	Planning Potential Ltd
Buccleuch Property	Planning Prospects Ltd
Buckley Burnett Limited	Plasmor Ltd
Buglife - The Invertebrate Conservation Trust	Plot of Gold Ltd
C Addyman	Pocklington and Wolds Gateway Partnership
C B Richard Ellis Ltd	Poppleton Road Memorial Hall
C F Harris Ltd	Poppleton Road Primary School
Cadbury Trebor Bassett Ltd	Poppleton Ward Residents Association
Cambridge Street Residents Association	Porkys Auto Spares
Camerons Megastores	Potts Parry & Ives Chartered Architects
Campaign for Better Transport (Formerly Transport 2000)	Preliminary Planning Professionals Limited
Campaign for Real Ale	Pre-School Learning Alliance
Camphill Architects	
Canal & River Trust	Purey Cust Nuffield Hospital
Capita Symonds	Quintain Estates & Development plc
Carers Together	R & J Farrow
Carr Junior Council	R Elliott Associates Ltd
Carr Junior School	R S Cockerill (York) Ltd
Carter Jonas	R&I Heugh
Carter Towler	Railway Heritage Trust
Cass Associates	Ramblers Association (York Area)
CB Richard Ellis	Rapleys LLP
CEMEX	RATTY
Centros	Raymond Barnes Town Planning Consultant
CgMs	Redcar & Cleveland Partnership
Chapelfields Residents Association	Redcar and Cleveland Borough Council
Chris Blandford Associates	Redcar and Cleveland Borough Council (Neighbourhoods)
Chris Thomas Ltd Outdoor Advertising Consultants	Redrow Homes (North) Ltd
Christmas Angels	Redrow Homes Yorkshire
Church Commissioners for England	REIT
City of York Labour Party	Renewable UK
Clarke Plant Hire & Contractors	Residents' Action To stop Trial by Yorwaste (RATTY)
Claxton Construction Ltd	Residents of Runswick Avenue, Beckfield Lane & Wetherby Road
Cleartop Ltd	Richmond (Yorks) MP
Clementhorpe Community Association	Richmondshire Local Strategic Partnership
Cleveland Potash	Ripon Car and Commercial Spares

Clifton Medical Practice (Dr Calder & Partners)	Ripon Recycling Ltd
Clifton Planning Panel	Ripon Youth Centre
Clifton Residents Association	River Foss Society
CO2 Sense	RMC Aggregates (Northern Ltd)
Coastal Breakers	RMG
Colliers CRE	Road Haulage Association
Colliers International	Robert Long Consultancy Ltd
Commercial Boat Operators Association	Robinson Design Group
Commercial Development Projects Limited	Rollinson Planning Consultancy
Commercial Estates Group	Royal Institute of Chartered Surveyors
Commercial Estates Group and Hallam Land Management	Royal Mail Group Plc
Community Rangers	Royal Mail Group Property
Company of Merchant Adventurers of the City of York	Royal Yachting Association
Composite Energy Ltd	RPS Consultants
Concept Town Planning Ltd	RPS Consultants
Confederation of British Industry	RPS Planning & Development
Confederation of Passenger Transport	RSPB (York)
(Yorkshire)	
Confederation of UK Coal Producers	RSPB North
Connexions	RSPB/Nature After Minerals
Conservation Area Advisory Panel	RTPI Yorkshire
Conservation Areas Advisory Panel	Rural Action Yorkshire
Consortium of Landowners of Land South of Moor Lane	Rural Development Commission
Constructive Individuals	Rural Housing Enabler (Scarborough)
Cook & Son (Sand Suppliers) Ltd	Rushbond Group
Coors Brewery	Ryedale Community Planning
Copmanthorpe Residents Association	Ryedale LA21 Group
Copmanthorpe Wind Farm Action Group	Ryedale Local Strategic Partnership
Cornlands Residents Association	Ryedale Skip Hire
Costco Wholesale UK Ltd	Safer York Partnership
Council for British Archaeology	Safer York Partnership
Council for National Parks	Sainsbury's Supermarket Ltd
Country Land and Business Association	Saint Gobain Glass UK
Countryside Properties (Northern) Ltd	Samuel Smith Old Brewery
CPP Group Plc	Sanctuary
CPRE (various branches)	Sanderson Weatherall
Craftsmen in Wood	Sanderson Weatherall
Craven LA21 Group	Sandringham Residents Association
Crease Strickland Parkins	Savills
CRED Ltd (Carbon Reduction)	Savills
Crockey Hill Properties Limited	Savills (L&P) Ltd
Cropton Lane Quarry	Scarborough and Whitby (MP)
Crosby Homes	Scarborough Borough Council (Ecology)

CSL Surveys	Scarborough LA21 Group
CSSC Properties Ltd	Scarborough Local Strategic Partnership
CTC North Yorkshire	Scarcroft Residents Association
Cunnane Town Planning	Science City York
Cunnane Town Planning LLP (on behalf of Samuel Smith Old Brewery)	Science City York
CW Skips Ltd	Scott Wilson
CYC Mansion House	Scottish & Newcastle UK
Cyclists Touring Club (North Yorkshire)	Scottish and Southern Plc
Cyclists Touring Club (York Section)	Seachange
D Green & Sons (Greens of Skipton)	Sedacol
D M Richardson	Selby and Ainsty MP
Dacre Son & Hartley	Selby Golf Club Limited
Dales Planning Services	Selby LA21 Group
Dalkia Bio Energy Ltd	Selby Local Strategic Partnership
Daniel Gath Homes	Selby Waste Minimisation Group
	Settle Coal Company Ltd
David Chapman Associates2488	Severfield Reeves Projects Ltd
David L Walker Limited	Shepherd Construction
Davis Planning Partnership	Shepherd Design Group
Defence Estates	Shepherd Group Properties
DEFRA	Shepherd Homes Ltd
Department for Business Innovation and Skills	Sherburn Stone Co. Ltd
Department for Education	Shirethorn Ltd
Department for Transport	Siemens Transportation Systems
Diocese of Ripon and Leeds	Signet Planning
Directions Planning	Silica and Moulding Sands Association (SAMSA)
DISC	Sita
DLA Piper (On behalf of Mr Makin)	Skelton Consultancy
DLP Planning Ltd	Skelton Village Trust
Dobbies Garden Centres PLC	Skipon and Ripon MP
Dodsworth Area Residents Association	SLR Consulting Ltd
Donarbon Ltd	Smiths Gore
DPDS Consulting Group	Smiths Gore
DPP	Smiths Metals
Drax Power Ltd	Society for the Protection of Ancient Buildings
Dringhouses and Woodthorpe Planning Panel	South Lakeland District Council
Dringhouses West Community Association	South Parade Society
Drivers Jonas Deloitte	Spawforth Associates
DTZ	Speedy Wine
Dunnington Residents Association	Sport England
Durinington Nesidents Association	1 -1 -1 -1 -1 -1 -1 -1 -1 -1 -1 -1 -1 -1
DWA Architects	Sports Marketing Network

Forthetin Wests Biomassi	Ct Coorner Blace Besidents Association
Earthstrip Waste Disposal	St Georges Place Residents Association
East Riding Minerals	St Paul's Church
East Yorkshire Regionally Important Geological Sites	St Paul's Square Residents Association
Economic Development Board	St Sampson's Centre
Ecoplas	Starbucks Coffee Company
Eggborough Power Ltd	Stephenson & Son
Electricity North West Ltd	Stephenson and Son
Elvington Park Ltd	Stephenson- Halliday
ENERG Group	Stephensons Estate Agents
Energy Efficiency Advice Centre	Stewart Ross Associates
England and Lyle	Stockholme Environment Institute
Environment Agency	Stone Federation GB
Environmental Services Association	Stone Soup
Enviros Consulting	Storeys:ssp Ltd
Equality and Human Rights Commission	Strathmore Estates
Escrick Environmental Services	Strutt and Parker
Esk Valley Railway Development Company	Stuart Ross Associates
Euro Car Parks Ltd	Supersave Ltd
Evans of Leeds Ltd	Sustrans
EWS	Sweet Cures
F & B Simpson, Mrs Kay and J Exton	SWLaw Solicitors Limited (incorporating Eric Cowsill Solicitors)
Faber Maunsell	T H Hobson Ltd
Family Mediation	Tadcaster Building Limestone
Farming & Wildlife Advisory Group	Tancred Gravel Company
FCC Environment (Northern Division)	Tang Hall and Heworth Residents
FCC Environmental	Tangent Properties
FD Todd & Sons Ltd	Taperell Environmental
Federation of Residents and Community Associations	Tarmac
Fennell Green & Bates	Tees Archaeology
Fenstone Quarries Ltd	Tees Valley RIGS Group
Fenwick Ltd	Tees Valley Rural Community Council
Firmenich UK Ltd	Tees Valley Wildlife Trust
First York	Tees, East and North Yorkshire Ambulance Service
First/Keolis Transpennine Ltd	Terence O'Rourke
Fitzgerald-Harts Solicitors	Tesco Stores Limited
Fitzwilliam (Malton) Estates	The Carbon Trust
Flanagan James Limited	The Castle Area Campaign Group
Flood Management Officer	The College of Law
FLP	The Conservation Volunteers
Folkton Wold Quarry Ltd	The Co-operative Group
Forest Enterprise	The Council for British Archaeology
Forest of Bowland AONB	The Crown Estate

Forestry Commission (Northumbria and Yorkshire)	The Dataquest Partnership
Foxwood Residents Association	The Friends of Thornborough Henges
FRD Ltd	The Garden History Society
Freight Transport Association	The General Store
Friends of the Settle-Carlisle Railway Line	The Geological Society
Friends Families & Travellers	The Georgian Group
Friends of St Nicholas Fields	The Grimston Bar Development Group
Friends of the Earth Whitby and District	The Groves Residents Association
FTMINS Limited (on behalf of Mrs R Gibbon)	The Helmsley Group Ltd
FTMINS Ltd	The Home Builders' Federation
Fulcrum Connections	The Inland Waterways Association
Fusion Online	The JTS Partnership
Fusion Online Ltd	The Landowners Consortium
Future Prospects	The Lawn Tennis Association
G L Hearn Property Consultants	The Market Garden
GARLAND (The Garden and Landscape Heritage Trust)	The Mineral Planning Group
Genta Environmental Ltd	The Minerals Planning Group
George F White	The Moor Lane Consortium
George Wimpey North Yorkshire Ltd	The National Trust
George Wimpey Strategic Land	The Planning Bureau Limited
George Wimpey West Yorkshire Ltd	The Planning Inspectorate
Gerald eve	The Potter Group Ltd
GHT Developments Ltd	The Ramblers' Association
Gillygate Surgery	The Ramblers Association - Harrogate Ramblers Group
Gladman Developments	The Ramblers Association - North Yorkshire and South Durham Area
Glen Kemp	The Retreat Ltd
Gordons LLP	The Showmen's Guild of Great Britain
Grantside Ltd	The Theatres Trust
Green Bank Farm Quarry	The War Memorial Trust
Green Land & Property Holding Ltd	The Wilberforce Trust
Greenwood Residents Association	Theatre Royal
Gregory Gray Associates	Thirsk and Malton (MP)
Greystones Aggregates and Recycling	Thomlinsons Solicitors of Wetherby
Groves Neighbourhood Association	Thornborough Heritage Trust
Guildhall Planning Panel	Thorne Environmental
GVA Grimley Ltd	Tiger Developments
Gwilliam Recycling	Tilstons Newsagents
HACS Ltd	Tockwith Residents Association
Halcrow	Top Line Travel of York Ltd
Halcrow Group Ltd	Tower Estates (York) Ltd
Halifax Estates	Trustees of Mrs G M Ward Trust
Hall Construction Services Ltd	Tullivers

Hallam Land Management Ltd	Turley Associates
Halletec Environmental	Turley Associates for Durham Tees Valley Airport
Hambleton & Richmond Sustainable	UK Coal Operations Ltd
Development and Planning Policy	
Hambleton District Council	UK Waste Management Ltd
Hambleton Local Strategic Partnership	United Co-operatives Ltd
Hanson UK	United Utilities
Harpers Waste Management Ltd	University of York
Harris Lamb Ltd	Valuing People Partnership Board
Harrogate and Knaresborough MP	Vangarde
Harrogate Architectural	Victorian Society
Harrogate Borough Council (Ecology)	Visit York
Harrogate District Action for the	Visit York (formerly York Tourism
Environment Group	Partnership)
Harrogate Friends of the Earth	W A Fairhurst & Partners
Harrogate LA21 Group	W Clifford Watts & Co Ltd
Harrogate Local Strategic Partnership	W Dale & Son Ltd
Harrogate Sustainability Group	W M Birch & Sons Ltd
Harrogate Vehicle Recycle	W Norths (PV) Ltd
HartLaw LLP	WA Fairhurst & Partners
Hartley Planning Consultants	Walker Morris Solicitors
Harworth Estates	Walmgate Community Association
Haxby & Wigginton Youth & Community	Walton & Co
Association	
Health and Safety Executive	Ward Associates Planning Consultants
Healthy City Board	Ward Hadaway Solicitors
Heineken UK	Wardell Armstrong
Helperby and Brafferton Local History Group	Ware and Kay LLP
Hepworth Plc	Water Lane Ltd
Her Majesty's Courts Service	WBB Minerals Ltd (sibelco)
Heslington East Community Forum	Weatherall Green & Smith
Heslington Sports Field Management Committee	Welcome to Yorkshire
Heslington Village Trust	Wentvalley Aggregates
Heworth Planning Panel	Westgate Apartments
High Batts Nature Reserve	Wheatlands Community Woodland
Higher York	Whitby Salvage
Higher York Joint Student Union	Whitby Seafoods
HIVES Planning Ltd	White Young Green Planning
HLL Humberts Leisure	Whites Recycling Solutions Ltd
HNS Clinical Commissioning Group- Scarborough and Ryedale	William Birch & Sons & Other Clients
Hogg Builders (York) Ltd	Wimpey Homes
Home Energy Advice	Without Walls Partnership
Home Housing Association	Wm Morrison Supermarkets Plc
Hotel Solutions	Woodland Trust

Housing Corporation	World Heritage Working Group
Howardian Hills AONB	WR Dunn & Co. Ltd.
Howarth Timber Group	WRAP
Hughes Craven Ltd	Wright Construction
Hull Road Planning Panel	Wrights of Crockey Hill Ltd
Ian Baseley Associates	WSP Development and Transportation
Iceni Projects Limited	WWF UK
Indigo Planning Ltd	Wyevale Garden Centres
Infinis	York & District Citizens Advice Bureau
Institute of Quarrying	York & District Trade Council
Jan Molyneux Planning	York & Ryedale Friends of the Earth
Jennifer Hubbard	York (Trenchard) Residents Company
Job Centre Plus	York Access Group
John G Hills	York Ainsty Rotary Club
John Smith & Sons Ltd	York and District Trades Union Council
Jones Day	York and North Yorkshire Local Nature Partnership
Joseph Rowntree Foundation	York Arc Light
Joseph Rowntree Housing Trust	York Archaeological and Yorkshire Architectural Society
Jubilee Mills Ltd	York Archaeological Forum
JWPC Limited	York Archaeological Trust
KA Anderson Metal Recyclers Ltd	York Autoport Garage
Kanaresborough Golf Club	York Blind & Partially Sighted Society
Keep Britain Tidy	York Business Park Developments Ltd
Kentmere House Gallery	York Carers Together
KeyLand Developments Ltd	York Central Landowners Group
King Sturge LLP	York Central MP
Kirkby Fleetham and District Angling Club	York City Centre Churches
Kirkby Fleetham Environmental Action Group	York City Centre Ministry Team/York Workplace Chaplaincy/One Voice
Kirkwells	York City Centre Partnership Ltd
KMR Skip Hire Ltd	York Civic Trust
Knapton Lane Residents Association	York College
Knight Frank LLP	York Conservation Trust
Kyle & Upper Ouse Internal Drainage Board	York Consortium of Drainage Boards
La Salle UK Ventures	York Council for Voluntary Service
Lafarge Aggregates	York Cycle Campaign
Lambert Smith Hampton	York Cycle Show Committee
Lancashire County Council	York Designer Outlet
Land Network International Ltd	York Diocesan Board of Finance
Land Regeneration and Development Ltd	York Diocesan Office
Land Securities Plc	York District Sports Federation
Land Securities Properties Ltd	York Environment Forum
Landmatch Ltd	York Georgian Society
Lands Improvement	York Green Party
Langleys	York Guild of Building

Leading Solvent Supplies Ltd	York Handmade Brick Co. York Health Services NHS Acute Trust
LEAF	York Health and Wellbeing Board
Leda Properties Ltd	York Hospitality Association
Leeds Bradford International Airport	York Hospitals NHS Foundation Trust
Leeman Road Community Association	York Hospitals NHS Trust
Leeman Road Millennium Green Trust	York House Leisure
Leeman Stores	York Housing Association Ltd
Lidgett Grove Scout Group	York in Transition
Lifelong Learning Partnership	York Independant Living Network
Lightwater Holdings Limited	York Leisure Partnership
Lightwater Quarries Ltd	York Minstermen
Linden Homes	York Mosque
Lindsey Residents Association	York Museums Trust
Lions Club	York Natural Environment Panel
Lister Haigh Ltd	York Natural Environment Trust
Littlethorpe Potteries	York Open Planning Forum
Lives Unlimited	York Ornithological Club
Local Access Forum	York Outer MP
Local Dialogue LLP	York People First 2000
Local Government Yorkshire and Humber	York Potash
Loxley Homes	York Practice Based Commissioning Group
LXB Properties Ltd	York Professional Initiative
M Metcalfe and Sons	York Property Forum
Mallorys Motors	York Racecourse Committee
Marks & Spencer plc	York Racial Equality Network
Marsden Homes Ltd	York Railway Institute
Matbo Limited	York Recycling Ltd
McArthur Glen Designer Outlet	York Residential Landlords Association
McCarthy & Stone Ltd	York Residents Against Incineration
McKechnie Plastic Components	York St John University
Meadlands Area Residents Association	York St John University
Melrose PLC	York Tomorrow
Mental Health Forum	York Traveller's Trust
Metro	York TV
Michael Townsend Planning & Development Consultant	York Youth Council
Micklegate Planning Panel	York@Large
Micro-Metalsmiths Ltd	York-Heworth Congregation of Jehovah's
	Witnesses
Middlesbrough South and East Cleveland MP	Yorks and North Yorkshire Waste Partnership
Middlethorpe Estates	Yorkshire Agricultural Society
Middleton Lodge Estates Ltd	Yorkshire Air Museum
Middleton Tyas Residents' Association	Yorkshire Ambulance Service NHS Trust
Miller Homes Ltd	Yorkshire and Humber Ecological Data Trust

Miller Homes Ltd	Yorkshire and the Humber TUC	
Mineral Valuer	Yorkshire Archaeological Society	
Minerals Products Association	Yorkshire Architectural and York Archaeological Society	
Ministry of Defence	Yorkshire Business Pride (City Centre Partnership)	
Minsters Rail Campaign	Yorkshire Coastliner	
Mitchells & Butlers (Property) Ltd	Yorkshire Footpath Trust	
MJF Architects	Yorkshire Gardens Trust	
Mone Brothers Excavations Ltd	Yorkshire Geological Society	
Monks Cross North Consortium	Yorkshire Housing	
Monks Cross Shopping Centre	Yorkshire Local Councils Association	
Monks Cross Shopping Park Trust	Yorkshire MESMAC	
	Yorkshire Mineral Company	
Morley Bros	Yorkshire Naturalists Union	
Morris & Co	Yorkshire Philosophical Society	
Mosley Waste Management	Yorkshire Tourist Board (Welcome to Yorkshire)	
Moverley Demolition and Skip Hire	Yorkshire Wildlife Trust	
	Yorwaste Ltd	
	Youth Forum	
	Youth Service - V & I Coordinator	

Appendix 2G: Deposit Locations – List of where paper copies of the First Consultation were made available for inspection

Craven District

Council Offices:

Craven District Council, 1 Belle Vue Square, Broughton Road, Skipton, BD23 1FJ. Tel: 01729 700600

Libraries and Information Centres:

- Bentham Library Main Street, High Bentham, Lancaster, LA2 7JU.
- Crosshills Library, Main Street, Crosshills, Keighley, BD20 8TQ.
- Embsay Library, The Institute, Main Street, Embsay-with-Eastby, Skipton, BD23 6RE.
- Gargrave Library, Gargrave village hall, West Street, Gargrave, Skipton, BD23 3RD
- Grassington Library, Garrs Lane, Grassington, Skipton, BD23 5AA.
- Ingleton Library, Main Street, Ingleton, Carnforth, Lancaster, LA6 3HG.
- Settle Library, 4 High Street, Settle, BD24 9EX.
- Skipton Library, High Street, Skipton, BD23 1JX.

Hambleton District

Council Offices:

Hambleton District Council, Civic Centre, Stone Cross, Northallerton, DL6 2UU. Tel: 0845 1211 555

Libraries and Information Centres:

- Bedale Library, Bedale Hall. Bedale, DL8 1AA. Tel:
- Easingwold Library, Market Place, Easingwold, York, YO6 3AN.
- Great Ayton Library, 105b High Street, Great Ayton, Middlesbrough, TS9 6NB.
- Northallerton Library, 1 Thirsk Road, Northallerton, DL6 1PT.
- Stokesley Library, Town Close, Manor Road, Stokesley, Middlesbrough, TS9 5DH.
- Thirsk Library, Finkle Street, Thirsk, YO7 1DA. Tel: 01845 522268

Harrogate Borough

Council Offices:

 Harrogate Borough Council, Council Offices, Crescent Gardens, Harrogate, HG1 2SG. Tel: 01423 500600

Libraries and Information Centres:

- Bilton Library, Bilton Lane, Harrogate, HG1 3DT.
- Boroughbridge Library, 17 St James Square, Boroughbridge, YO5 9AR.
- Harrogate Library, Victoria Avenue, Harrogate, HG1 1EG.
- Knaresborough Library, Market Place, Knaresborough, HG5 8AG.
- Masham Community Library, Mashamshire Community Office, Little Market Place, Masham, HG4 4DY.
- Pateley Bridge Library, 28 High Street, Pateley Bridge, Harrogate, HG3 5JU.
- Ripon Library, The Arcade, Ripon, HG4 1AG.
- Starbeck Library, 68A High Street, Starbeck, Harrogate, HG2 7LW

Richmondshire District

Council Offices:

Richmondshire District Council, Swale House, Frenchgate, DL10 4JE. Tel: 01748 829100

Libraries and Information Centres:

- Catterick Garrison Library, Gough Road, Catterick Garrison, DL9 3EL.
- Colburn Library, The Broadway, Colburn, Catterick Garrison, Catterick. DL9 4RF.
- Hawes Library, The Neukin Market Place, Hawes, DL8 3RA.
- Leyburn Library, Thornborough Hall, Leyburn, DL8 5AB.
- Richmond Library, Queen's Road Richmond, DL10 4AE.

Ryedale District

Council Offices:

• Ryedale District Council, Ryedale House, Malton, YO17 7HH. Tel: 01653 600666

Libraries and Information Centres:

- Helmsley Library, Town Hall, Helmsley, York, YO62 5BL. Tel: 01439 770619
- Kirkbymoorside Library, Church House, 7 Martet Place, Kirkbymoorside, York, YO6 6AT.
- Malton Library, St. Michael Street, Malton, YO17 7LJ.
- Norton Library, Commercial Centre, Norton, Malton, YO17 9ES,
- Pickering Library, The Ropery, Pickering, North Yorkshire, YO18 8DY.

North York Moors National Park (including part of Redcar and Cleveland)

Council Offices:

- North York Moors National Park Authority offices, The Old Vicarage, Bondgate, Helmsley, YO62 5BP
- The Moors National Park Centre, Lodge Lane, Danby, Whitby, YO21 2NB
- Sutton Bank National Park Centre, Sutton Bank, Thirsk, YO7 2EH

Libraries and Information Centres:

- Guisborough Library, 90 Westgate, Guisborough, TS14 6AP
- Loftus Library, Hall Grounds, Loftus, Saltburn, TS13 4HJ

Scarborough Borough

Council Offices:

• Scarborough Borough Council, Town Hall, St Nicholas Street, Scarborough, YO11 2HG. Tel: 01723 232323

Libraries and Information Centres:

- Derwent Valley Bridge Community Library, 3 Pickering Road, West Ayton, Scarborough, YO13 9JE.
- Eastfield Library, High Street, Scarborough, YO11 3LL.
- Scalby Library, 450 Scalby Road, ewby, Scarborough, YO12 6EE.
- Scarborough Library, Vernon Road, Scarborough, YO11 2NN. Tel:
- Whitby Library, Windsor Terrace, Whitby, YO2 1ET.
- Filey Library, Station Avenue, Filey, YO14 9AE.

Selby District

Council Offices:

Selby District Council, Portholme Road, Selby, YO8 4SB. Tel: 01757 705101

Libraries and Information Centres:

- Selby Library, 52 Micklegate, Selby, YO8 4EQ.
- Barlby Library, Howden Rd, Barlby, Selby, YO8 5JE.
- Sherburn-In-Elmet Library, Finkle Hill, Sherburn-In-Elmet, West Yorkshire LS25 6AE.
- Tadcaster Library, Station Road, Tadcaster, LS24 9JG.

City of York

Council Offices:

• West Offices, Station Rise, York, YO1 6GA

Libraries and Information Centres:


- Acomb library, Front Street, York, Y024 3BZ
- Bishopthorpe Library, Main Street, York, YO23 2RB
- Clifton Explore Library, Rawcliffe Lane, York, YO30 5SJ
- Copmanthorpe Library, Village Centre, Main Street, York, YO23 3SU
- Dringhouses Library, Tadcaster Road, York, YO24 1LR
- Dunnington Library, The Reading Room, Church Street, York, YO19 5PW
- Fulford Library, St Oswald's CE School, Heslington Lane, York, YO10 4LX
- Haxby Explore Library, Station Road, York, YO32 3LT
- Huntington Library, Garth Road, York, YO32 9QJ
- Mobile library
- New Earswick Library, Hawthorn Terrace, New Earswick Children's Centre, York, YO32 4BY

- Poppleton Library, The Village, York, YO26 6JT
- Rowntree Park Reading Cafe, Rowntree Park Lodge, Richardson Street, York, YO23 1JU
- Strensall Library, 19 The Village, York, YO32 5XS
- Sycamore House Reading Cafe, 30 Clarence Street, York, YO31 7EW
- Tang Hall Explore Library, Fifth Avenue, York, YO31 OPR
- York Explore Library, Library Square, York, YO1 7DS

Appendix 2H: Aggregate Industry Workshop Invitees

Darrington Quarries Ltd
Morley Brothers
Eggborough Power
UK Coal
Tarmac
Cemex
Aggregate Industries
Hanson
Lafarge- Tarmac
Sherburn Stone
Lightwater Quarries
Fenstone Quarries Ltd
W C Watts Ltd
S Smith and Son, The Old Brewery, Tadcaster,
Meakin Properties
DM Richardson, C/o Land and Development Practice
Drax Power Station
UK Coal
Minerals Product Association
Crown Estate
Marine Management Organisation
British Aggregates Association
Cook and Son
Plasmor

Appendix 2I- Sustainability Appraisal Web page (scoping)



been produced.

You can comment on the sustainability appraisal scoping report on the page

Government guidance recommends that sustainability appraisal should be supported by a strategic flood risk assessment (SFRA). SFRA will allow us to assess the vulnerability of potential minerals and waste sites to flood risk. Separate SFRAs have been carried out for the three authorities involved in the minerals and waste joint plan. For further information, please visit the following webpages:

- North Yorkshire strategic flood risk assessment
- North East Yorkshire strategic flood risk assessment [new window]
 York Strategic flood risk assessment [new window]

Habitats Regulations assessment

City of York Council: Alison Cooke integratedstrategy@york.gov.uk Tel: 01904 551467 Full details for City of York Council: Alison Cooke

NAME ASSESSMENT ASSESSMENT ASSESSMENT ASSESSMENT ASSESSMENT ASSESSMENT OF the minerals and waste joint plan on wildlife sites of European importance is required under the EU Habitats Directive, as transposed into UK law by the Habitats and Species Regulations, 2010. The Habitat Regulations assessment considers how significant any impacts are likely to be, and identifies whether they can be reduced (mitigated) to protect these sites or whether it is not possible to offset any likely adverse effects.

Internationally important nature sites include Special Areas of Conservation which have important habitat features. Special Protection Areas which relate to important bird populations and Ramsar sites which are internationally important wetlands. Further information on the Habitats Regulations assessment will be added as the plan progresses.

Minerals and waste site and area assessments

The minerals and waste joint plan is expected to identify broad areas and sites for minerals development and for the management of waste within the joint plan area. A minerals and waste sites and areas assessment methodology will be developed in order to assess sites and areas for their sustainability implications. This methodology will be consulted on in due course. Find out more information about site and area assessments here.



Appendix 2J List of respondents to Regualtion 18 First Consultation

Name	Responde nt No.
Samuel Smith Old Brewery	4.404
(Cunnane Town Planning LLP)	1461
Aggregate Industries	1100
Allerton Park Estate	1278
Amey Cespa Ltd (Allerton Waste Recovery Park)	2236
Barugh (Great & Little) Parish	
Council	412
Brompton on Swale Parish	
Council	445
Brotherton Parish Council	446
Buglife - The Invertebrate	
Conservation Trust	1389
Carperby-cum-Thoresby	
Parish Council	99
City of York Waste	
Management	2773
Civil Aviation Authority	289
Clapham cum Newby Parish	
Council	481
Cleveland Potash	1387
Clifton Planning Panel	747
Confederation of UK Coal	
Producers (CoalPro)	43
CPRE (Harrogate)	2197
Dalkia Bio Energy Ltd	2303
Doncaster Metropolitan	
Borough Council	95
Durham County Council	92
East & West Layton & Carkin	
Parish Council	519
Environment Agency	121
Fenstone Minerals Ltd	1134
Friends of the Earth -	
Yorkshire & Humber and the	
North East	2753
Green Hammerton Parish	
Council	585
Hambleton Sustainable	
Development and Planning	
Policy	1167
Harrogate Borough Council	330
Heineken UK	270
Historic England	120
Homes and Communities	
Agency	2202
Howardian Hills AONB	113
Hughes Craven Ltd	2240
Kirby Hill, Little Ouseburn &	
Thorpe Underwood Parish	
Council	734

Parish Council 713 Lancashire County Council 123 Leeds City Council 130 Lightwater Holdings Limited 2013 Marton-cum-Grafton Parish Council 766 Minerals Products Association 115 Natural England 119 Newton -le-Willows Climate Change Group 2757 Nidderdale AONB 134 North Yorkshire Waste Action Group (NYWAG) 171 NYCC Waste Management 1137 Peel Environmental Limited 2180 RSPB North 1112 Ryedale District Council 116 Scarborough Borough Council 286 Scotton (Boroughbridge) Parish Council 832 Selby District Council 74 Sibelco 1140 Tadcaster Town Council 886 Tees Valley Unlimited (Joint Strategy Unit) 333 The Coal Authority 1111 The Marine Management Organisation (MMO) 268 Thornton-le-Beans & Crosby with Cotcliffe Parish Council 902 Tockwith & Wilstrop Parish Council 911 United Utilities 327 West Tanfield Parish Council 948 Wheldrake Parish Council 952 Whitby (Part) Town Council 954 Wistow Parish Council 966 Womersley Parish Council 968 Yafforth Parish Meeting 970 York Green Party 9224 Yorkshire Gardens Trust 1998 Yorkshire Water Services 2239	Kirkby Fleetham with Fencote	
Lancashire County Council Leeds City Council Lightwater Holdings Limited Marton-cum-Grafton Parish Council Natural England Newton -le-Willows Climate Change Group Nidderdale AONB North Yorkshire Waste Action Group (NYWAG) NYCC Waste Management Peel Environmental Limited RSPB North Ryedale District Council Scarborough Borough Council Scalby District Council Tadcaster Town Council Tes Valley Unlimited (Joint Strategy Unit) The Marine Management Organisation (MMO) Thornton-le-Beans & Crosby with Cotcliffe Parish Council United Utilities West Tanfield Parish Council Wheldrake Parish Council Wheldrake Parish Council Wistow Parish Council Syles Waster Founcil Wistow Parish Council Wistow Parish Council Womersley Parish Council Womersley Parish Council Syles West Tanfield Parish Council Wistow Parish Council Wistow Parish Council Syles Workshire Gardens Trust Yorkshire Gardens Trust Yorkshire Water Services 2239		713
Leeds City Council Lightwater Holdings Limited Marton-cum-Grafton Parish Council Natural Products Association Natural England Newton -le-Willows Climate Change Group Nidderdale AONB North Yorkshire Waste Action Group (NYWAG) NYCC Waste Management Peel Environmental Limited RSPB North Ryedale District Council Scarborough Borough Council Scotton (Boroughbridge) Parish Council Selby District Council Tees Valley Unlimited (Joint Strategy Unit) The Marine Management Organisation (MMO) Thornton-le-Beans & Crosby with Cotcliffe Parish Council United Utilities West Tanfield Parish Council Wheldrake Parish Council Wheldrake Parish Council Wheldrake Parish Council Wistow Parish Council Womersley Parish Council Womersley Parish Council Womersley Parish Council 968 Yafforth Parish Meeting York Green Party Yorkshire Gardens Trust 1998 Yorkshire Water Services 2239		
Lightwater Holdings Limited Marton-cum-Grafton Parish Council Minerals Products Association Natural England Newton -le-Willows Climate Change Group Nidderdale AONB North Yorkshire Waste Action Group (NYWAG) NYCC Waste Management Peel Environmental Limited RSPB North Ryedale District Council Scarborough Borough Council Scotton (Boroughbridge) Parish Council Selby District Council Tadcaster Town Council Tees Valley Unlimited (Joint Strategy Unit) The Marine Management Organisation (MMO) Thornton-le-Beans & Crosby with Cotcliffe Parish Council United Utilities West Tanfield Parish Council Wheldrake Parish Council 954 Wistow Parish Council 968 Yafforth Parish Meeting York Green Party Yorkshire Water Services 2239		
Marton-cum-Grafton Parish Council 766 Minerals Products Association 115 Natural England 119 Newton -le-Willows Climate Change Group 2757 Nidderdale AONB 134 North Yorkshire Waste Action Group (NYWAG) 171 NYCC Waste Management 1137 Peel Environmental Limited 2180 RSPB North 1112 Ryedale District Council 116 Scarborough Borough Council 286 Scotton (Boroughbridge) Parish Council 74 Sibelco 1140 Tadcaster Town Council 886 Tees Valley Unlimited (Joint Strategy Unit) 1111 The Marine Management Organisation (MMO) 268 Thornton-le-Beans & Crosby with Cotcliffe Parish Council 902 Tockwith & Wilstrop Parish Council 911 United Utilities 327 West Tanfield Parish Council 948 Wheldrake Parish Council 952 Whitby (Part) Town Council 954 Wistow Parish Council 966 Womersley Parish Meeting 970 York Green Party 2224 Yorkshire Gardens Trust 1998 Yorkshire Water Services 2239		
Council 766 Minerals Products Association 115 Natural England 119 Newton -le-Willows Climate Change Group 2757 Nidderdale AONB 134 North Yorkshire Waste Action Group (NYWAG) 171 NYCC Waste Management 1137 Peel Environmental Limited 2180 RSPB North 1112 Ryedale District Council 116 Scarborough Borough Council 286 Scotton (Boroughbridge) Parish Council 332 Selby District Council 74 Sibelco 1140 Tadcaster Town Council 886 Tees Valley Unlimited (Joint Strategy Unit) 333 The Coal Authority 1111 The Marine Management Organisation (MMO) 268 Thornton-le-Beans & Crosby with Cotcliffe Parish Council 902 Tockwith & Wilstrop Parish Council 911 United Utilities 327 West Tanfield Parish Council 948 Wheldrake Parish Council 952 Whitby (Part) Town Council 954 Wistow Parish Council 966 Womersley Parish Council 968 Yafforth Parish Meeting 970 York Green Party 2224 Yorkshire Gardens Trust 1998 Yorkshire Water Services 2239		2013
Minerals Products Association Natural England Newton -le-Willows Climate Change Group Nidderdale AONB North Yorkshire Waste Action Group (NYWAG) NYCC Waste Management Peel Environmental Limited RSPB North Ryedale District Council Scarborough Borough Council Scarborough Borough Council Scotton (Boroughbridge) Parish Council Selby District Council Tadcaster Town Council Tees Valley Unlimited (Joint Strategy Unit) The Coal Authority The Marine Management Organisation (MMO) Thornton-le-Beans & Crosby with Cotcliffe Parish Council Tockwith & Wilstrop Parish Council United Utilities West Tanfield Parish Council 902 Tockwith Verty Town Council United Utilities Wheldrake Parish Council Wheldrake Parish Council Wistow Parish Council Wistow Parish Council 968 Yafforth Parish Meeting York Green Party Yorkshire Gardens Trust 1998 Yorkshire Water Services 2239		766
Natural England Newton -le-Willows Climate Change Group Nidderdale AONB North Yorkshire Waste Action Group (NYWAG) NYCC Waste Management Peel Environmental Limited RSPB North Ryedale District Council Scarborough Borough Council Scarborough Borough Council Scarborough Borough Council Sclby District Council Selby District Council Tadcaster Town Council Tees Valley Unlimited (Joint Strategy Unit) The Coal Authority The Marine Management Organisation (MMO) Thornton-le-Beans & Crosby with Cotcliffe Parish Council United Utilities Touncil United Utilities West Tanfield Parish Council Wheldrake Parish Council Wheldrake Parish Council Wheldrake Parish Council Whitby (Part) Town Council Wistow Parish Council Yafforth Parish Meeting York Green Party Yorkshire Gardens Trust Yorkshire Water Services 2239		
Newton -le-Willows Climate Change Group Nidderdale AONB North Yorkshire Waste Action Group (NYWAG) NYCC Waste Management Peel Environmental Limited RSPB North Ryedale District Council Scarborough Borough Council Scarborough Borough Council Scotton (Boroughbridge) Parish Council Selby District Council Tadcaster Town Council Strategy Unit) The Marine Management Organisation (MMO) Thornton-le-Beans & Crosby with Cotcliffe Parish Council Orockwith & Wilstrop Parish Council United Utilities West Tanfield Parish Council Wheldrake Parish Council Wheldrake Parish Council Whitby (Part) Town Council Wistow Parish Council Yafforth Parish Meeting York Green Party Yorkshire Gardens Trust Yorkshire Water Services 2239		
Change Group Nidderdale AONB North Yorkshire Waste Action Group (NYWAG) NYCC Waste Management Peel Environmental Limited RSPB North Ryedale District Council Scarborough Borough Council Scarborough Borough Council Scotton (Boroughbridge) Parish Council Selby District Council Tadcaster Town Council Tees Valley Unlimited (Joint Strategy Unit) The Marine Management Organisation (MMO) Thornton-le-Beans & Crosby with Cotcliffe Parish Council United Utilities West Tanfield Parish Council Wheldrake Parish Council Wheldrake Parish Council Whitby (Part) Town Council Wistow Parish Council York Green Party Yorkshire Gardens Trust Yorkshire Water Services 1134 171 172 1830 1832 1832 1832 1832 1832 1832 1832 1832		113
Nidderdale AONB North Yorkshire Waste Action Group (NYWAG) NYCC Waste Management Peel Environmental Limited RSPB North Ryedale District Council Scarborough Borough Council Scotton (Boroughbridge) Parish Council Selby District Council Tadcaster Town Council Tees Valley Unlimited (Joint Strategy Unit) The Marine Management Organisation (MMO) Thornton-le-Beans & Crosby with Cotcliffe Parish Council Tockwith & Wilstrop Parish Council United Utilities West Tanfield Parish Council Wheldrake Parish Council Wheldrake Parish Council Wheldrake Parish Council Whistow Parish Council Wistow Parish Council Womersley Parish Council York Green Party Yorkshire Gardens Trust Yorkshire Water Services 1140 286 286 287 288 288 288 288 288 288 288 288 288		2757
North Yorkshire Waste Action Group (NYWAG) NYCC Waste Management Peel Environmental Limited RSPB North Ryedale District Council Scarborough Borough Council Scotton (Boroughbridge) Parish Council Selby District Council Tadcaster Town Council Tees Valley Unlimited (Joint Strategy Unit) The Marine Management Organisation (MMO) Thornton-le-Beans & Crosby with Cotcliffe Parish Council Tockwith & Wilstrop Parish Council United Utilities West Tanfield Parish Council Wheldrake Parish Council Wheldrake Parish Council Wistow Parish Council Womersley Parish Council York Green Party Yorkshire Gardens Trust Yorkshire Water Services 1137 1111 116 2180 2180 2180 2180 2180 2180 2180 2180		
Group (NYWAG)171NYCC Waste Management1137Peel Environmental Limited2180RSPB North1112Ryedale District Council116Scarborough Borough Council286Scotton (Boroughbridge)832Parish Council74Sibelco1140Tadcaster Town Council886Tees Valley Unlimited (Joint Strategy Unit)333The Coal Authority1111The Marine Management Organisation (MMO)268Thornton-le-Beans & Crosby with Cotcliffe Parish Council902Tockwith & Wilstrop Parish Council911United Utilities327West Tanfield Parish Council948Wheldrake Parish Council952Whitby (Part) Town Council954Wistow Parish Council966Womersley Parish Council968Yafforth Parish Meeting970York Green Party2224Yorkshire Gardens Trust1998Yorkshire Water Services2239		104
NYCC Waste Management Peel Environmental Limited RSPB North 1112 Ryedale District Council Scarborough Borough Council Scotton (Boroughbridge) Parish Council Selby District Council Tadcaster Town Council Tees Valley Unlimited (Joint Strategy Unit) The Marine Management Organisation (MMO) Thornton-le-Beans & Crosby with Cotcliffe Parish Council United Utilities Touncil United Utilities West Tanfield Parish Council Wheldrake Parish Council Wheldrake Parish Council Wistow Parish Council Wistow Parish Council Wistow Parish Council Wistow Parish Council Womersley Parish Council Yafforth Parish Meeting York Green Party Yorkshire Gardens Trust 1998 Yorkshire Water Services		171
Peel Environmental Limited RSPB North 1112 Ryedale District Council Scarborough Borough Council Scotton (Boroughbridge) Parish Council Selby District Council Tadcaster Town Council Tees Valley Unlimited (Joint Strategy Unit) The Marine Management Organisation (MMO) Thornton-le-Beans & Crosby with Cotcliffe Parish Council United Utilities West Tanfield Parish Council Wheldrake Parish Council Wistow Parish Council Wistow Parish Council Wistow Parish Council Wistow Parish Council Womersley Parish Council 968 Yafforth Parish Meeting 970 York Green Party Yorkshire Gardens Trust 1998 Yorkshire Water Services		
RSPB North Ryedale District Council Scarborough Borough Council Scotton (Boroughbridge) Parish Council Selby District Council Tadcaster Town Council Tees Valley Unlimited (Joint Strategy Unit) The Marine Management Organisation (MMO) Tockwith & Wilstrop Parish Council United Utilities West Tanfield Parish Council Wheldrake Parish Council Wistow Parish Council Womersley Parish Council 968 Yafforth Parish Meeting 970 York Green Party Yorkshire Gardens Trust 1998 Yorkshire Water Services		
Ryedale District Council Scarborough Borough Council Scotton (Boroughbridge) Parish Council Selby District Council Tadcaster Town Council Tees Valley Unlimited (Joint Strategy Unit) The Marine Management Organisation (MMO) Tockwith & Wilstrop Parish Council United Utilities Wheldrake Parish Council Wheldrake Parish Council Wistow Parish Council Womersley Parish Council Yafforth Parish Meeting York Green Party Yorkshire Gardens Trust Yorkshire Water Services		
Scarborough Borough Council Scotton (Boroughbridge) Parish Council Selby District Council T4 Sibelco Tadcaster Town Council Strategy Unity The Coal Authority The Marine Management Organisation (MMO) Thornton-le-Beans & Crosby with Cotcliffe Parish Council United Utilities Tokwith & Wilstrop Parish Council United Utilities Wheldrake Parish Council Wheldrake Parish Council Whitby (Part) Town Council Wistow Parish Council 968 Yafforth Parish Meeting York Green Party Yorkshire Gardens Trust 1998 Yorkshire Water Services		
Scotton (Boroughbridge) Parish Council 832 Selby District Council 74 Sibelco 1140 Tadcaster Town Council 886 Tees Valley Unlimited (Joint Strategy Unit) 333 The Coal Authority 1111 The Marine Management Organisation (MMO) 268 Thornton-le-Beans & Crosby with Cotcliffe Parish Council 902 Tockwith & Wilstrop Parish Council 911 United Utilities 327 West Tanfield Parish Council 948 Wheldrake Parish Council 952 Whitby (Part) Town Council 954 Wistow Parish Council 966 Womersley Parish Council 968 Yafforth Parish Meeting 970 York Green Party 2224 Yorkshire Gardens Trust 1998 Yorkshire Water Services 2239		
Parish Council 832 Selby District Council 74 Sibelco 1140 Tadcaster Town Council 886 Tees Valley Unlimited (Joint Strategy Unit) 333 The Coal Authority 1111 The Marine Management Organisation (MMO) 268 Thornton-le-Beans & Crosby with Cotcliffe Parish Council 902 Tockwith & Wilstrop Parish Council 911 United Utilities 327 West Tanfield Parish Council 948 Wheldrake Parish Council 952 Whitby (Part) Town Council 954 Wistow Parish Council 966 Womersley Parish Meeting 970 York Green Party 2224 Yorkshire Gardens Trust 1998 Yorkshire Water Services 2239		200
Selby District Council Sibelco Tadcaster Town Council Tees Valley Unlimited (Joint Strategy Unit) The Coal Authority The Marine Management Organisation (MMO) Thornton-le-Beans & Crosby with Cotcliffe Parish Council Tockwith & Wilstrop Parish Council United Utilities West Tanfield Parish Council Wheldrake Parish Council Wheldrake Parish Council Wistow Parish Council Wistow Parish Council Wistow Parish Council 952 Whitby (Part) Town Council Wistow Parish Council 968 Yafforth Parish Meeting 970 York Green Party Yorkshire Gardens Trust 1998 Yorkshire Water Services		832
Sibelco Tadcaster Town Council Res Valley Unlimited (Joint Strategy Unit) Strategy Unit) The Coal Authority The Marine Management Organisation (MMO) Thornton-le-Beans & Crosby with Cotcliffe Parish Council Tockwith & Wilstrop Parish Council United Utilities West Tanfield Parish Council Wheldrake Parish Council Wheldrake Parish Council Whitby (Part) Town Council Wistow Parish Council Womersley Parish Council 968 Yafforth Parish Meeting York Green Party Yorkshire Gardens Trust 1998 Yorkshire Water Services		
Tadcaster Town Council Tees Valley Unlimited (Joint Strategy Unit) 333 The Coal Authority 1111 The Marine Management Organisation (MMO) 268 Thornton-le-Beans & Crosby with Cotcliffe Parish Council 902 Tockwith & Wilstrop Parish Council 911 United Utilities 327 West Tanfield Parish Council 948 Wheldrake Parish Council 952 Whitby (Part) Town Council 954 Wistow Parish Council 966 Womersley Parish Council 968 Yafforth Parish Meeting 970 York Green Party 2224 Yorkshire Gardens Trust 1998 Yorkshire Water Services		
Tees Valley Unlimited (Joint Strategy Unit) The Coal Authority The Marine Management Organisation (MMO) Thornton-le-Beans & Crosby with Cotcliffe Parish Council Tockwith & Wilstrop Parish Council United Utilities West Tanfield Parish Council Wheldrake Parish Council Wheldrake Parish Council Wistow Parish Council Wistow Parish Council Yafforth Parish Meeting York Green Party Yorkshire Gardens Trust 1998 Yorkshire Water Services		
Strategy Unit) 333 The Coal Authority 1111 The Marine Management Organisation (MMO) 268 Thornton-le-Beans & Crosby with Cotcliffe Parish Council 902 Tockwith & Wilstrop Parish Council 911 United Utilities 327 West Tanfield Parish Council 948 Wheldrake Parish Council 952 Whitby (Part) Town Council 954 Wistow Parish Council 966 Womersley Parish Council 968 Yafforth Parish Meeting 970 York Green Party 2224 Yorkshire Gardens Trust 1998 Yorkshire Water Services 2239		
The Coal Authority The Marine Management Organisation (MMO) Thornton-le-Beans & Crosby with Cotcliffe Parish Council Tockwith & Wilstrop Parish Council United Utilities West Tanfield Parish Council Wheldrake Parish Council Whitby (Part) Town Council Wistow Parish Council 954 Wistow Parish Council 966 Womersley Parish Council 968 Yafforth Parish Meeting 970 York Green Party Yorkshire Gardens Trust 1998 Yorkshire Water Services		333
The Marine Management Organisation (MMO) Thornton-le-Beans & Crosby with Cotcliffe Parish Council Tockwith & Wilstrop Parish Council United Utilities 327 West Tanfield Parish Council Wheldrake Parish Council 952 Whitby (Part) Town Council Wistow Parish Council 966 Womersley Parish Council 968 Yafforth Parish Meeting York Green Party Yorkshire Gardens Trust 1998 Yorkshire Water Services		
Organisation (MMO) 268 Thornton-le-Beans & Crosby with Cotcliffe Parish Council 902 Tockwith & Wilstrop Parish Council 911 United Utilities 327 West Tanfield Parish Council 948 Wheldrake Parish Council 952 Whitby (Part) Town Council 954 Wistow Parish Council 966 Womersley Parish Council 968 Yafforth Parish Meeting 970 York Green Party 2224 Yorkshire Gardens Trust 1998 Yorkshire Water Services 2239		
Thornton-le-Beans & Crosby with Cotcliffe Parish Council Tockwith & Wilstrop Parish Council United Utilities 327 West Tanfield Parish Council 948 Wheldrake Parish Council 952 Whitby (Part) Town Council 954 Wistow Parish Council 966 Womersley Parish Council 968 Yafforth Parish Meeting 970 York Green Party Yorkshire Gardens Trust 1998 Yorkshire Water Services		268
with Cotcliffe Parish Council Tockwith & Wilstrop Parish Council United Utilities 327 West Tanfield Parish Council 948 Wheldrake Parish Council 952 Whitby (Part) Town Council 954 Wistow Parish Council 966 Womersley Parish Council 968 Yafforth Parish Meeting 970 York Green Party Yorkshire Gardens Trust 1998 Yorkshire Water Services		
Tockwith & Wilstrop Parish Council 911 United Utilities 327 West Tanfield Parish Council 948 Wheldrake Parish Council 952 Whitby (Part) Town Council 954 Wistow Parish Council 966 Womersley Parish Council 968 Yafforth Parish Meeting 970 York Green Party 2224 Yorkshire Gardens Trust 1998 Yorkshire Water Services 2239		902
Council911United Utilities327West Tanfield Parish Council948Wheldrake Parish Council952Whitby (Part) Town Council954Wistow Parish Council966Womersley Parish Council968Yafforth Parish Meeting970York Green Party2224Yorkshire Gardens Trust1998Yorkshire Water Services2239		002
United Utilities 327 West Tanfield Parish Council 948 Wheldrake Parish Council 952 Whitby (Part) Town Council 954 Wistow Parish Council 966 Womersley Parish Council 968 Yafforth Parish Meeting 970 York Green Party 2224 Yorkshire Gardens Trust 1998 Yorkshire Water Services 2239		911
West Tanfield Parish Council 948 Wheldrake Parish Council 952 Whitby (Part) Town Council 954 Wistow Parish Council 966 Womersley Parish Council 968 Yafforth Parish Meeting 970 York Green Party 2224 Yorkshire Gardens Trust 1998 Yorkshire Water Services 2239		
Wheldrake Parish Council 952 Whitby (Part) Town Council 954 Wistow Parish Council 966 Womersley Parish Council 968 Yafforth Parish Meeting 970 York Green Party 2224 Yorkshire Gardens Trust 1998 Yorkshire Water Services 2239		
Whitby (Part) Town Council 954 Wistow Parish Council 966 Womersley Parish Council 968 Yafforth Parish Meeting 970 York Green Party 2224 Yorkshire Gardens Trust 1998 Yorkshire Water Services 2239		
Wistow Parish Council 966 Womersley Parish Council 968 Yafforth Parish Meeting 970 York Green Party 2224 Yorkshire Gardens Trust 1998 Yorkshire Water Services 2239		
Womersley Parish Council 968 Yafforth Parish Meeting 970 York Green Party 2224 Yorkshire Gardens Trust 1998 Yorkshire Water Services 2239		
Yafforth Parish Meeting970York Green Party2224Yorkshire Gardens Trust1998Yorkshire Water Services2239		
York Green Party2224Yorkshire Gardens Trust1998Yorkshire Water Services2239		
Yorkshire Gardens Trust 1998 Yorkshire Water Services 2239		
Yorkshire Water Services 2239		
	Yorkshire Wildlife Trust	128

In addition to those respondents above 21 Individuals responded to this consultation.

Appendix 2K Summary of Responses Received First Consultation

A more comprehensive summary of the comments received is available on our website:www.northyorks.gov.uk/mwjointplan

Question 1) Minerals		
Comments received	Response	
 Ensure flexibility within in the Plan to respond to changes in the economic climate. The on-going supply of sand and gravel to adjoining areas (North East Region and Tees Valley area) should be maintained at levels similar to existing demand. Additional provision should be provided from reserves from Tees Valley area and West Yorkshire. Crushed Rock- adequate provision should be made to prevent an increase in requirements from Durham area. Need to try and minimise the need for minerals extraction. The Plan needs to make clear predictions about requirements at the end of the Plan period. Future provision should be based on 2007 levels. 	Details of the importance of each mineral is set out in the Topic Papers which accompany the Issues and Options consultation and this has helped to inform the generation of options for each. The options presented in Chapter 5 consider different approaches to a spatial strategy for each mineral type. An analysis of the amount of future housing and employment land coming forward in district and borough local plans has been carried out and forms part of the evidence base. The Issues and Options document recognises circumstances where the Plan area is a net exporter of particular types of minerals and the options take account of the continuation of this approach. The Issues and Options document presents options for the future supply of a range of minerals. National planning policy sets certain requirements in relation to providing for a steady supply of minerals National policy requires supply of aggregates to take into account historic sales. The supply of aggregates options are set out in Chapter 5 and these are based on the requirements in the NPPF to maintain landbanks of 7 years for sand and gravel and 10 years for crushed rock. However the Maintenance of Landbanks options provide an element of flexibility to respond to changes in demand	
Support the division of landbanks into North/South distribution areas.	North and south sand distribution areas are included in the options.	
The Plan should recognise the wider uses of silica sand and Magnesian limestone.	The Issues and Options document recognises that silica sand can serve a variety of end uses, with more details provided in the accompanying Topic Paper.	
 Ensure supply of locally sourced building and roofing stone is maintained, especially for local use. 	Options for building stone are contained in Chapter	

 Do not support the continued use of fossil fuels (coal, oil, gas including conventional and unconventional gas) 	The Plan must be in accordance with national policy and can therefore not be based on an approach which is not consistent with national energy policy.
 Representations considered that the strategy should encourage the uses of alternatives to primary aggregates and adopt an approach which concentrates on maximising use of alternatives. 	The Issues and Options document contains options relating to reuse of minerals including through the supply of secondary and recycled aggregates and through options relating to sustainable design which include use of previously used minerals. The sand and gravel options assume that in the short term there is not unlikely to be an increase in provision in marine dredged sand and gravel but over the longer term this may increase.
It was identified that the Joint Plan needs to address the issues associated with fracking. There was an overall view that fracking should not be permitted within the Plan area.	Chapter 5 of the Issues and Options document contains options relating to gas extraction including fracking. It is recognised in the text relating to options for unconventional hydrocarbon extraction that there are some uncertainties surrounding the actual effects of extraction of these minerals. Should more information on likely effects become available during the production of the Plan this will be taken into account. Options relating to shale gas, including avoiding certain locations are included. However, it is considered that an option precluding shale gas extraction entirely would not be realistic as it would not be compliant with National Policy and would not represent a 'positively prepared' strategy.
 Support safeguarding of important minerals to ensure continuity of supply. A range of views were expressed on a suitable approach to safeguarding, suggestions included: small-scale quarries which may only be used for specific projects and existing and potential mineral sites should be safeguarded. Specific mention was given to the safeguarding of underground coal resources. 	The Issues and Options document sets out options in relation to the safeguarding of minerals and infrastructure Options are also put forward for preventing the sterilisation of deep minerals from other forms of deep mineral extraction, based on the recommendations of the Minerals Safeguarding
 A range of views were received in relation to an appropriate approach to restoration however the predominant view was for a preference towards 	Chapter 8 includes options for reclamation and afteruse precise details of schemes would be agreed as part of the planning application process.

restoration which includes habitat creation with aims to achieve biodiversity enhancements. Other views were expressed about restoration to wetland to contribute to flood mitigation, and restoration to previous state thorough the use of landfill.

- Representations recommended that the Joint Plan should identify a strategic approach to restoration though a coordinated restoration led plan.
- Representations sought to reduce the distances travelled and maximise the use of alternatives to road transport.
- Respondents identified a number of environment and amenity issues including- the protection of landscape, specifically in the National Parks, AONBs, the protection of BMV land and the protection of historic assets and designations.
- There should be no further minerals development supported in the National Park.

The Development Management chapter contains options which include the consideration of impacts on soil, biodiversity (including local priority habitats) and landscape, including effects on these in relation to reclamation and afteruse. The reclamation and afteruse options include specific consideration of the potential to contribute to biodiversity enhancement, green infrastructure provision and soil enhancement.

It is often difficult, if not impossible, to restore sites back to their original condition and therefore other options relating to enhancements for sites have been put forward.

Chapter 7 contains options relating to transport infrastructure which includes an options which would give preference to transporting minerals by rail, water or pipeline, including new facilities.

The Issues and Options document contains sets of options related to the overall spatial approach to planning for certain minerals and these include options which would preclude development in AONBs (and the National Park). Policies precluding minerals development entirely from the National Park would be contrary to national policy, but a number of different options set out approaches which would aim to direct extraction away from the National Park in relation to certain minerals.

The Issues and Options document contains options relating to consideration of impacts on the environment, including landscape (in the Development Management section). Options relating to the historic environment include consideration of any impact upon the setting of historic assets and options relating to landscape include consideration of impacts on the setting of both statutory and non-statutory designated landscapes.

Question 2) Waste

- Locate waste management facilities close to sources of arisings (major population/ economic areas)
- Consider co-location of new waste sites with existing sites or with complementary uses.
- The Joint Plan should adhere to the proximity principle and treat waste as close to source as possible, reducing

Chapter 6 contains options related to Overall Locational Principles for Provision of New Waste Capacity which includes support for managing waste close to where it arises. The options provide support for re-use and recycling and for the use of secondary and recycled aggregates.

Options in the Overall Locational Principles for Provision of New Waste Capacity include possibilities for supporting facilities which would serve the local area. Work has been undertaken by Urban Vision to identify waste

transport distances and carbon emissions. projections and capacity gaps - this is contained in the evidence base and has informed the waste options. Provide a good distribution of localised solutions across the Plan area. The Joint Plan authorities will need to allocations and consider Identify specific sites within the Plan. development proposed in local plans when considering the allocation of Locate sites away from residential dwellings. minerals and waste sites, and this is contained in the draft Site Provide facilities to enable local residents to recycle as Assessment Methodology. much waste as possible. Enable energy from waste provision to be maximised Maximise use of waste management facilities at sites Chapter 6 includes a set of options related to the Strategic Role of the Plan Area in the Management of Waste which considers the role the Plan area outside the Plan area (north and south) should have in importing and exporting waste. The major cross-boundary Do not allow importation of waste into the Plan area. movements have been identified. It is necessary to ensure the Plan is aligned with neighbouring authorities' plans in meeting the requirements of the Duty to Cooperate. Incineration is considered in the options related to the approach to the A range of waste management technologies should be waste hierarchy. It would not be realistic to preclude any form of considered. incineration in the Plan area as national policy aims to move management A range of views in relation to the use of incineration were of waste up the hierarchy which would support the principle of incineration raised. Some support was expressed for incineration with energy recovery. A more restrictive approach to incineration without although the majority of respondents who raised this issue considered incineration should not be included within the energy recovery is presented in the options. Plan. Chapter 6 contains options relating to an approach to landfill. A range of views were expressed with regards to the The Plan's policies will relate broadly to types of waste management but continued use of landfill. Although some recognition for the Plan will not set out preferences for specific technologies but will the on-going need for landfill was identified, most provide policies related to specific strands of the waste hierarchy, respondents preferred not to allow landfill in the plan area. providing a degree of flexibility for specific technologies. Actual technologies will be considered through the planning application process. The Development Management chapter contains options relating to Protect, conserve and enhance the local natural and historic environment including habitats and water. consideration of impacts relating to pollution, health and traffic. Consider the operation and management of facilities to reduce environmental and amenity impacts Consideration is given to the transport effects of waste management through the options relating to locational principles and site identification Reduce traffic impacts including carbon emissions. principles. In addition, Chapter 8 Development Management contains options relating to transport of minerals and waste. Chapter 6 contains options related to Overall Approach to the Waste There should be a preference in the plan to treat waste as

high up the hierarchy as possible, prevent waste from arising. Reuse and recycling should be a priority.

 Local Authority Collected Waste, Hazardous Waste and Waste Water needs to be addressed in the Joint Plan

Hierarchy which support managing waste further up the hierarchy. The reduction of waste is however largely outwith the scope of this Plan.

Sets of options are contained in Chapter 6 relating to Local Authority Collected Waste and Waste Water, with hazardous waste being considered within other sets of options including Commercial and Industrial Waste and Construction, Demolition and Excavation Waste.

Question 3) Priorities for the Plan

Minerals

- Restoration should be a priority for the Joint Plan, including restoration to previous state, providing opportunities for biodiversity enhancements, recreation facilities and maximising benefits for local communities.
- Provide appropriate sites across the whole of the plan area.
- Provide flexibility in supply to take account of changing circumstances
- Site management, operation and restoration

Chapter 8 contains options relating to the environment and landscape the options relating to reclamation focus on a range of opportunities including enhancements.

The Plan will allocate sites for minerals extraction, the selection of which will be informed by the Site Assessment Methodology.

The supply requirements for aggregates set out in the Issues and Options document are based on national policy for maintaining landbanks, however an element of flexibility is built into the options relating to maintaining landbanks for crushed rock and sand and gravel.

The Issues and Options document presents options related to ensuring the on-going supply of minerals and balancing this with minimising effects on the environment and communities.

Waste

- Cross-boundary issues maximise waste management facilities at sites outside the Plan area.
- Move waste up the hierarchy prioritising waste reduction and encouraging re-use /recycling
- Plan for a number of small facilities across the plan area
- Maximise opportunities from waste-related development, e.g. energy from waste (EFW)

Environment and Amenity

- Protect, conserve and enhance the local natural and historic environment including habitats, water and soil.
- Maximise benefits from minerals and waste developments, including EFW, environmental enhancements, potential for mitigation to climate change

Chapter 6 identifies the main imports and exports of waste and sets out options relating to the continued of use of such facilities.

Many of the options in Chapter 6 relate to the waste hierarchy, particularly Overall Approach to the Waste Hierarchy.

Options relating to energy from waste are considered under Overall Approach to the Waste Hierarchy in Chapter 6 which gives an appropriate level of support to energy from waste sites in terms of the waste hierarchy

The Issues and Options document contains options relating to how considerations for protecting the environment will be made and how impacts on the local economy will be considered (in the Development Management chapter).

and employment opportunities.	The Issues and Options document includes options relating to a range of Development Management topics including impacts on the natural environment, historic environment, landscape and amenity. The Development Management chapter also includes options relating to the sustainable design of buildings.
Sustainable Development Ensure the plan clearly defines sustainable development and the appropriate balance between economic, environment and social consideration.	The Issues and Options document presents options that aim to balance the need for minerals and waste developments with protecting and enhancing the environment. The Joint Plan will contribute to sustainable development as set out in the National Planning Policy Framework by providing for minerals and waste developments to support the economy. The economic and environmental impacts of mineral extraction have been considered throughout the options contained in Chapter 6 and Chapter 8.
Question 4: Sustainability Scoping Report	
A number of respondents provided comments in relation to the Sustainability appraisal and Scoping report.	Any responses to the Sustainability Appraisal questionnaire, and details of how these have been addressed, are detailed in the Sustainability Appraisal Consultation Outcomes report.







Minerals and Waste Joint Plan

Dear Sir/Madam Ref: MWJP/I&O/Feb.2014

Minerals and Waste Joint Plan - Issues and Options Consultation (February- April 2014)

North Yorkshire County Council, City of York Council and the North York Moors National Park Authority are working together to produce a Minerals and Waste Joint Plan covering all three planning authority areas. When finalised the new Plan will help the three authorities take decisions on planning applications for minerals and waste development over the next 15 years. We are writing to you because you have either responded to previous consultations on policy matters, or the authorities believe you may have an interest in minerals and waste planning policy matters.

This letter provides information on the Issues and Options consultation currently being undertaken as part of the preparation of the Joint Plan. Work on the Joint Plan commenced in May 2013 with the First Consultation seeking views on what the Plan should contain. We have considered the responses received together with other available evidence and are now seeking your further views on the issues and possible policy options for the Plan.

The enclosed consultation leaflet provides an overview of the Issues and Options Consultation and explains how you can make your views known. Full consultation details, including the main consultation document are available on our website www.northvorks.gov.uk/mwconsult. Paper copies are available to view in all libraries, including mobile libraries and at all main offices of the three authorities, as well as at district and borough councils main offices and the National Park Centres

As part of the Issues and Options Consultation, we are also consulting on the Sustainability Appraisal of the Issues and Options document and a Site Assessment Methodology. Both of these documents are available to view on the Joint Plan website: www.northyorks.gov.uk/ mwconsult

Representations should preferably be made on the comments form, which is available electronically on the Joint Plan website: www.northyorks.gov.uk/mwconsult where it can either be emailed to mwjointplan@northyorks.gov.uk, or downloaded and returned to us using the postal contact details below (no stamp is required). Separate comments forms are available on the website for any comments relating to the Sustainability Appraisal and the Site Assessment Methodology.

The consultation will run for a period of 8 weeks until Friday 11th April and all responses must be received by 5pm on that day.

Business Reply Service, Licence No DL358, Minerals and Waste Joint Plan, Planning Services, North Yorkshire County Council, County Hall, Northallerton, North Yorkshire, DL7 8AH Tel: 0845 8727374 Email: mwjointplan@northyorks.gov.uk

City of York Council North York Moors National Park Authority

North Yorkshire County Council

Cont...

If you have any queries about this consultation please contact us using the details on the bottom of the front page of this letter.

As part of this consultation we are holding a number of drop-in sessions in local libraries across the Joint Plan area. The sessions are being held from the 24th February—7th March and will provide an opportunity for anyone who may want to meet the team to discuss the consultation or to find out more. The table below provides details of these events;

Library	Address	Date	Time of Event
Selby	52 Micklegate, Selby, YO8 4EQ	Monday 24 th Feb	2pm – 7pm
Malton	St. Michael Street, Malton, YO17 7LJ	Tuesday 25 ^m Feb	2pm – 7pm
Skipton	High Street, Skipton, BD23 1JX	Wednesday 26 th Feb	2pm – 7pm
Scarborough	Vernon Road, Scarborough, YO11 2NN	Thursday 27 th Feb	2pm – 7pm
Helmsley	Town Hall, Helmsley, YO62 5BL	Friday 28 th Feb	1pm – 6pm
Bentham	Main Street, High Bentham, LA2 7JU	Monday 3 ^{re} March	2.30pm – 7pm
Whitby	Windsor Terrace, Whitby, YO21 1ET	Tuesday 4 th March	2pm – 7pm
Northallerton	1 Thirsk Road, Northallerton, DL6 1PT	Wednesday 5 th March	1pm – 6pm
Richmond	Queen's Road, Richmond, DL10 4AE	Thursday 6 th March	1pm – 6pm
Harrogate	Victoria Avenue, Harrogate, HG1 1EG	Friday 7 th March	2pm – 7pm
York*	West Offices, Station Rise , York, YO1 6GA	Monday 3rd March	1pm – 6pm

^{*} please note this event will take place at the City Council offices

Your response will help us identify our preferred policy options and will help shape future decisions on where, when and how much minerals and waste related development takes place. A further Consultation on the preferred options for new policies is likely to take place later in 2014.

For further information about the Minerals and Waste Joint Plan please visit our website: www.northyorks.gov.uk/mwjointplan

If you would like to speak to someone in any of the authorities please use the contact details below.

Yours faithfully

BH.

Plans and Technical Services Team Leader, North Yorkshire County Council

On behalf of:

City of York Council – Rebecca Harrison – 01904 551667 North York Moors National Park Authority – Andrea McMillan - 01439 772700 North Yorkshire County Council – Minerals and Waste Policy - 0845 8727374

Views are needed on county plan

RESIDENTS can have their say on how issues such as fracking, quarrying and waste disposal are approached in part of the region.

A minerals and waste plan is being put together by North Yorkshire County Council, York City Council and the North York Moors National Park Authority.

It will contain policies and guidelines to help planning applications up to 2030 and identify development sites.

Initial consultation was carried out last year. Now the plan is being amended in light of the feedback.

People can make their views known on the latest version through drop-in sessions at 11 locations this month and next

Consultation sessions will be held from 1pm to 6pm in Helmsley library on February 28, Northallerton library on March 5 and Richmond library on March 6.

For details of the plan and other sessions, go to north yorks.gov.uk/mwconsult

Northern Echo (15th February 2014)

Public have a say on plan tor resources

RESIDENTS can have their say on how major issues such as fracking, quarrying and waste disposal are approached in North Yorkshire.

North Yorkshire.

A Minerals and Waste Joint Plan is being put together by North Yorkshire County Council, City of York Council and the North York Moors National Park Authority.

It will contain policies and guidelines to inform decisions on planning applications up to 2030 and identify suitable sites for such developments such as mineral and gas extraction and could potentially affect issues such as fracking.

extraction and could potentially affect is-sues such as fracking.

The first consultation on a draft of a doc-ument was carried out in May and June last year. Now the authorities are refining the document in light of the feedback received.

document in agir of the resultant received.

People can make their views known on
the latest version through a series of dropin sessions held at 11 locations across York
and North Yorkshire throughout February

and North Yorkshire throughout February and March.
Views on a range of possible sites submitted for consideration for mineral and waste development are also being sought.
The park authority will produce a separate plan covering minerals and waste activity within its boundaries.
The consultation sessions will be held in the county's libraries and will be visiting Helmsley Library next Friday, Northallerton Library on March 5 and Richmond Library on March 5 and Richmond Library on March 6, between 1pm and 6pm.
Drop-in sessions will also be held at other libraries in North Yorkshire.
The consultation documents and further

The consultation documents and further details about the consultation can be viewed at northyorks.gov.uk/mwconsult.

Darlington and Stockton Times

A chance to have a say on planning

Drop-in sessions are to be held in Skipton and Bentham for people to have their say on planning policies covering major issues such as quarry-ing, mineral and gas extraction and waste disposal.

North Yorkshire County Council, City of York Council and the North York Moors National Park Authority are working together to produce a Minerals and Waste Joint

It will contain policies and guidelines to help take decisions on planning applications covering the period up to 2030 and will also identify suitable sites for such developments.

ments.

A preliminary public consultation on the plan took place in May and June last year. Now, the three authorities are refining the document in the light of observations received during the first consultation. sultation.

People will be given the opportunity to make their views known on the latest version of the plan at a series of drop-in sessions including at Skipton Library on Wednesday from 2pm to 7pm and at Bentham Library on Monday, March 3, from 2.30pm to 7pm.

As well as inviting com-ments on the policy options outlined in the plan, the authorities will also seek views on a range of possible sites submitted for consideration for mineral and waste development.

Craven Herald

Meeting outlines fracking fears for district

Public urged to share views on council plan

orried about the People worried about the threat of fracking for shale gas in the Ryedalo area have been arged to have their say on the new Minerals and Waste Joint Plan being pro-duced by North Yorkshire County Council, North York Minors Miritonal Park and York oors National Park and York

The cell was made at a packed public meeting held at The Frienda Meeting House in Malton last Friday night when leaders of Friends of the Earth and anti-fracking groups spelled out their opposition to the possibility of sites be-

ing established in the county, including the Ryedale area. The plan aims to provide policies and guidelines to interm decisions on planning applications up to argo and purpoint sites for such developments such as mineral and gas extraction and could potentially affect issues such as fracking.

The meeting heard that some licences had been sold in the Yorkshire and Humber region and the areas affected outdi include the Howardian Hills Areas of Outstanding Natural Beauty, Pickering, Helmsley and Dalby Forest.

Oppoments said they were concerns an many aspects of fracking including the potential impact on tourism and scars being created in the Ryedale landscape.

Response from the meeting

Masterplan for waste disposal

PLANS for quarrying, mineral and gas extraction and how rubbish is disposed of across North Yorkshire are to go out to public consultation for the second

North Yorkshire County Council, City of York Council and the North York Moors National Park Authority are producing a minerals and waste joint plan which will help the authorities outline suitable sites for such developments up

Drop-in sessions displaying the pro-posals will be held at Selby Library on

York Press (17th February 2014)

today and Malton Library on tomorrow, both from 2pm to 7pm, and at Helmsley Library on February 28 and City of York Council's West Offices HQ on March 3, both from 1pm to 6pm. There will also be sessions at Scarborough and Harrogate Libraries on February 27 and March 7 respectively, between 2pm and 7pm. Comments must be made by April 11, after which the authorities will decide on their approach and hold a third round of consultation with the preferred options. More information at northyorks.gov.uk/mwconsult







Minerals and Waste Joint Plan

Have your Say!

On new planning policies for minerals extraction and waste facilities

You can tell us what you think by responding to the Minerals and Waste Joint Plan

Issues and Options Consultation








You can view the consultation documents on the Joint Plan website www.northyorks.gov.uk/mwjointplan

Visit us at one of our drop-in sessions where we will be available to answer your questions

For further information please visit our website
Or, call us on 0845 8727374 or, email mwjointplan@northyorks.gov.uk

Send us your views by 11 April 2014

Appendix 3D: Joint Plan consultation webpage (Issues and Options Consultation)



plan issues and options document which can be viewed here Issues and options consultation documents

The current documents available for consultation are available to view below along with an accompanying sustainability appraisal and habitats regulation assessment report and comments forms to help give your views.



Closing date

This consultation will run until 5pm Friday 11 April 2014.

Consultation events

We have arranged a number of drop in sessions at libraries around the area where you can talk to members of the team about the minerals and waste joint plan. Details of the drop in sessions can be found here. Please feel free to come along.

Give us your views

We would prefer to receive your comments on the comments forms, but you may respond via email: nmyointplan@northyorks.gov.uk or in writing to

BUSINESS REPLY SERVICE, Licence Number DL358
Joint Minerals and Waste Plan
Planning Services
North Yorkshire County Council
County Hall
Northalilerton
DL7 8BR

If you wish to speak to someone about the minerals and waste joint plan please use the contact details on the right of this page.

Previous consultation

Work on the minerals and waste joint plan started in May 2013, when we sought views on what a minerals and waste plan for the area should contain. The feedback we received during this first consultation has helped us identify the issues on which the plan should focus. The previous consultation documents, including a summary of the responses we received can be found here.

Further information

You can view further details on the sustainability appraisal and habitats regulation assessment here. Consultation is also taking place on the draft site assessment methodology which can be viewed here.

Appendix 3E: Consultees (Issues and Option Consultation)

Specific, General and Duty to Cooperate Consultees

Consultee name English Heritage Natural England Environment Agency Hambleton District Council (planning) Scarborough Borough Council (planning) Ryedale District Council (planning) Craven District Council (planning) Harrogate Borough Council (planning) Selby District Council (planning) Richmondshire District Council (planning) East Riding of Yorkshire Council	Consultee Type Specific / DtC
Bradford City Council Doncaster Metropolitan Borough Council Leeds City Council Pendle Borough Council Wakefield City Council Eden District Council Cumbria County Council	Specific / DtC
Darlington Borough Council Ribble Valley Borough Council Yorkshire Dales National Park Authority Lancaster City Council Lancashire County Council Middlesbrough Council Stockton-on-Tees Borough Council Durham County Council	Specific / DtC
Redcar & Cleveland Borough Council (planning) NYCC Highways Redcar & Cleveland Borough Council (Highways) Highways Agency Network Rail Office of Rail Regulation York, North Yorkshire and East Riding Local Enterprise Partnership	Specific / DtC DtC DtC Specific Specific DtC DtC DtC
Tees Valley Unlimited Leeds City Region LEP Civil Aviation Authority Homes and Communities Agency National Grid Gas and Electric Third Energy / Viking Gas Egdon Resources Dart Energy Moorland Energy	DtC DtC Specific / DtC Specific Specific Specific Specific Specific Specific Specific Specific Specific
Yorkshire Water Services Northumbrian Water Ltd The Marine Management Organisation (MMO) NHS Clinical Commissioning Group - Airedale, Wharfedale and Craven NHS Clinical Commissioning Group - Vale of York Health and Wellbeing Board - North Yorkshire NHS Redcar and Cleveland - South Tees Clinical Commissioning	Specific Specific / DtC Specific Specific Specific Specific Specific Specific

Group NHS- North Yorkshire Clinical Commissioning Group Specific NHS Clinical Commissioning Group- Harrogate and Rural Specific HNS Clinical Commissioning Group- Scarborough and Ryedale Specific NHS Clinical Commissioning Group- Cumbria Specific NHS Clinical Commissioning Group- Hambleton, Richmondshire Specific and Whitby Redcar and Cleveland Health and Wellbeing Board Specific Specific North Yorkshire Health and Wellbeing Board North Yorkshire Police and Crime Commissioner Specific North Yorkshire Police Specific North Yorkshire Fire and Rescue Service Specific Police and Crime Commissioner for Cleveland Specific Specific Cleveland Fire and Rescue Service Cleveland Police Specific BT Group plc Specific CE Electric UK Specific Specific National Grid Property Ltd Scottish Power Specific Specific Northern Powergrid British Gas Plc Specific RWE Npower Plc. Specific Cable and Wireless World Wide Specific Mobile Operators Association Specific Virgin Media Specific Cable and Wireless Specific Castle Transmission Int Ltd Specific Specific The Coal Authority Parish Councils within or adjoining the Plan area Specific

General and Other Consultees

Voluntary Sector Forum for Learning Difficulties Federation of Small Businesses Redcar and Cleveland Voluntary Development Agency The Leeds, York and North Yorkshire Chamber of Commerce Ryedale Voluntary Action Whitby and District Disablement Action Group York City Centre Churches Churches Together in York Clifton Moor Business Association Include Us In - York Council for Voluntary Service York Coalition of Disabled People Disabled Persons Advisory Group AMEC	
Redcar and Cleveland Voluntary Development Agency The Leeds, York and North Yorkshire Chamber of Commerce Ryedale Voluntary Action Whitby and District Disablement Action Group York City Centre Churches Churches Together in York Clifton Moor Business Association Include Us In - York Council for Voluntary Service York Coalition of Disabled People Disabled Persons Advisory Group	,
Development Agency The Leeds, York and North Yorkshire Chamber of Commerce Ryedale Voluntary Action Whitby and District Disablement Action Group York City Centre Churches Churches Together in York Clifton Moor Business Association Include Us In - York Council for Voluntary Service York Coalition of Disabled People Disabled Persons Advisory Group	Federation of Small Businesses
Chamber of Commerce Ryedale Voluntary Action Whitby and District Disablement Action Group York City Centre Churches Churches Together in York Clifton Moor Business Association Include Us In - York Council for Voluntary Service York Coalition of Disabled People Disabled Persons Advisory Group	· ·
Whitby and District Disablement Action Group York City Centre Churches Churches Together in York Clifton Moor Business Association Include Us In - York Council for Voluntary Service York Coalition of Disabled People Disabled Persons Advisory Group	
Group York City Centre Churches Churches Together in York Clifton Moor Business Association Include Us In - York Council for Voluntary Service York Coalition of Disabled People Disabled Persons Advisory Group	Ryedale Voluntary Action
Churches Together in York Clifton Moor Business Association Include Us In - York Council for Voluntary Service York Coalition of Disabled People Disabled Persons Advisory Group	
Clifton Moor Business Association Include Us In - York Council for Voluntary Service York Coalition of Disabled People Disabled Persons Advisory Group	York City Centre Churches
Include Us In - York Council for Voluntary Service York Coalition of Disabled People Disabled Persons Advisory Group	Churches Together in York
Service York Coalition of Disabled People Disabled Persons Advisory Group	Clifton Moor Business Association
Disabled Persons Advisory Group	
<u> </u>	York Coalition of Disabled People
AMEC	Disabled Persons Advisory Group
	AMEC
South Lakeland District Council	South Lakeland District Council
Nottinghamshire County Council	Nottinghamshire County Council

Derbyshire County Council
South Tyneside Council
Norfolk County Council
Hertfordshire County Council
Dorset County Council
Kent County Council
North East Lincolnshire Council
5 LLP
AAH Planning
Alliance Planning
Andrew Martin Associates
Atisreal UK
Atisreal UK (Consultants)
Aviva Life
Blackett, Hart & Pratt LLP
Halletec Environmental
Jennifer Hubbard
Wardell Armstrong
C B Richard Ellis Ltd

Carter Towler Cass Associates	G L Hearn Property Consultants Stephenson- Halliday
The Mineral Planning Group	England and Lyle
FTMINS Ltd	
	The Minerals Planning Group
Cunnane Town Planning	CB Richard Ellis
Chris Blandford Associates	DPP
Carter Jonas	Land Regeneration and Development Ltd
SLR Consulting Ltd	Hughes Craven Ltd
DPDS Consulting Group	Drivers Jonas Deloitte
Fennell Green & Bates	Land Network International Ltd
BDS	Dacre Son & Hartley
Bolton Emery Partnership	Dales Planning Services
Weatherall Green & Smith	Directions Planning
Peacock & Smith	DLP Planning Ltd
Glen Kemp	DPDS Consulting Group
RPS Consultants	DPP Consulting Group
Capita Symonds	Drivers Jonas Deloitte
Robert Long Consultancy Ltd	FRD Ltd
Michael Townsend Planning & Development Consultant	Gordons LLP
Davis Planning Partnership	Green Land & Property Holding Ltd Harris Lamb Ltd
Barton Wilmore Partnership	
Jones Day	Hartley Planning Consultants
Wardell Armstrong	Ian Baseley Associates
CgMs	Jan Molyneux Planning JWPC Limited
Colliers CRE	
Colliers International	Krisht Frank
CPP Group Plc	Knight Frank
Barton Willmore	Knight Frank
George F White	Knight Frank LLP
Carter Jonas	La Salle UK Ventures
Concept Town Planning Ltd	Lister Haigh Ltd
Strutt and Parker	O'Neill Associates
HIVES Planning Ltd	Planning Potential
Sanderson Weatherall	Planning Potential Ltd
Enviros Consulting Ltd	Planning Potential Ltd
Stuart Ross Associates	Rapleys LLP
Enviros Consulting Ltd.	Raymond Barnes Town Planning Consultar
RPS Consultants	Rollinson Planning Consultancy
O'Neill Associates	RPS Planning & Development
Peacock and Smith	Sanderson Weatherall
Turley Associates	
WA Fairhurst & Partners	Scott Wilson
Glen Kemp	Skelton Consultancy
AmeyCespa	Smiths Gore
Enviros Consulting	Smiths Gore
Peel Environmental Limited	Spawforth Associates

Storeys:ssp Ltd	Sport England
SWLaw Solicitors Limited (incorporating Eric	North East Civic Trust
Cowsill Solicitors)	York Georgian Society
The Planning Bureau	York Archaeological Trust
The Planning Bureau Limited	The Garden History Society
W A Fairhurst & Partners	Forestry Commission (Northumbria and Yorkshire)
Ward Associates Planning Consultants	Ancient Monuments Society
WR Dunn & Co. Ltd.	Council for British Archaeology
Indigo Planning Ltd	The Georgian Group
King Sturge LLP	
Nathaniel Lichfield & Partners	Society for the Protection of Ancient Building
Gregory Gray Associates	N. (I. V. I. I.) and a little from Occasion
Planning Prospects Ltd	North Yorkshire & Cleveland Heritage Coast
Signet Planning	The Ramblers' Association
Savills	Selby Waste Minimisation Group
MJCA	Friends of the Earth Whitby and District
Cromwell Wood Estate Co Ltd	East Riding Minerals
Stephenson & Son	North Yorkshire Moors Association
Hambleton Sustainable Development and Planning Policy	Harrogate Friends of the Earth
Acomb Green Residents Association	Middleton Tyas Residents' Association
Acomb Planning Panel	Barton Residents' Association
Acomb Residents	Barton Rooldonto / toccolditon
Action Access A1079	North Yorkshire Geodiversity Partnership
Active York	North East Yorkshire Geology Trust
Bell Farm Residents Association	High Batts Nature Reserve
Belvoir Farm Partners	CPRE (Hambleton District)
Bishophill Action Group	Chapelfields Residents Association
York & Ryedale Friends of the Earth	
The National Trust	Clementhorpe Community Association
	Clifton Planning Panel
Cambridge Street Residents Association	Clifton Residents Association
Campaign for Better Transport (Formerly Transport 2000)	Community Rangers
Howardian Hills AONB	Conservation Area Advisory Panel
	Conservation Areas Advisory Panel
CPRE (North Yorkshire)	Conmentherne Desidente Association
British Horse Society	Copmanthorpe Residents Association
Yorkshire Wildlife Trust	Copmanthorpe Wind Farm Action Group
Nidderdale AONB	Cornlands Residents Association
North Yorkshire Waste Action Group (NYWAG)	CTC North Yorkshire
The Ramblers Association - Harrogate	Yorkshire Geological Society
Ramblers Group	The Carbon Trust
CPRE (Waste Co-ordinator)	North Yorkshire and York Forum for Volunta
The Inland Waterways Association	Organisations
Yorkshire Local Councils Association	Forest of Bowland AONB
Canal & River Trust	RSPB North
National Farmers Union	Woodland Trust

The Conservation Volunteers	
Yorkshire Tourist Board (Welcome to	Friends of the Settle-Carlisle Railway Line
Yorkshire)	CPRE (Hambleton Branch)
Keep Britain Tidy	RSPB/Nature After Minerals
The Geological Society	Thornborough Heritage Trust
Rural Action Yorkshire	CPRE (Ryedale)
The Council for British Archaeology	Renewable UK
Save Crimple Valley	York and North Yorkshire Local Nature Partnership
PLANET	Faithership
The Friends of Thornborough Henges	Cyclists Touring Club (North Yorkshire)
Residents' Action To stop Trial by Yorwaste (RATTY)	Cyclists Touring Club (York Section)
Kirkby Fleetham Environmental Action Group	Dodsworth Area Residents Association
National Trust	Dringhouses and Woodthorpe Planning Panel
East Yorkshire Regionally Important Geological Sites	Dringhouses West Community Association
RATTY	Dunnington Residents Association
	Foxwood Residents Association
Helperby and Brafferton Local History Group	Friends Families & Travellers
Kirkhy Flootham and District Angling Club	Friends of St Nicholas Fields
Kirkby Fleetham and District Angling Club The Ramblers Association - North Yorkshire	GARLAND (The Garden and Landscape
and South Durham Area	Heritage Trust)
Harrogate District Action for the Environment Group	Greenwood Residents Association
Selby Golf Club Limited	Groves Neighbourhood Association
	Guildhall Planning Panel
Tees Valley Wildlife Trust	Harrogate Architectural
Tees Valley Wildlife Trust	Haxby & Wigginton Youth & Community Association
Buglife - The Invertebrate Conservation Trust	Heslington East Community Forum
CPRE (York & Selby Branch)	Heslington Sports Field Management Committee
Northallerton & District Local History Society	Heslington Village Trust
Royal Yachting Association	Heworth Planning Panel
DISC	Hull Road Planning Panel
Ripon Youth Centre	Knapton Lane Residents Association
Sports Marketing Network	·
Bradford City Angling Association	Leeman Road Community Association
Yorkshire Gardens Trust	Lagran Band Miller in Co. T. d
Kanaresborough Golf Club	Leeman Road Millennium Green Trust
CPRE (North Yorkshire Region)	Lindsey Residents Association
CPRE	Meadlands Area Residents Association
Local Access Forum	Micklegate Planning Panel
Tockwith Residents Association	Muncaster Residents Association
CPRE (Harrogate)	National Playing Fields Associations
CPRE	
Boroughbridge & District Historical Society B.L.A.G	Navigation Residents Association Osbaldwick Parish Council & Meadlands Area Residents Association

Park Grove Residents Association	D M Richardson
PLACE/Yorkshire Wildlife Trust	Hall Construction Services Ltd
Poppleton Ward Residents Association	Wentvalley Aggregates
Railway Heritage Trust	UK Waste Management Ltd
Ramblers Association (York Area)	Bedale Skip Hire
Residents of Runswick Avenue, Beckfield Lane	Plasmor Ltd
& Wetherby Road	Drax Power Ltd
River Foss Society	Eggborough Power Ltd
RSPB (York)	Minerals Products Association
Stockholme Environment Institute	UK Coal Operations Ltd
Sustrans	Yorwaste Ltd
The Castle Area Campaign Group	FCC Environment
The JTS Partnership	Sita
Wheatlands Community Woodland	Biker Wenwaste Ltd
World Heritage Working Group	Tancred Gravel Company
York Access Group	Cleartop Ltd
York Ainsty Rotary Club	Anytime Waste Transfer Ltd
York Conservation Trust	WRAP
York Environment Forum	
York Environment Forum	Yorks and North Yorkshire Waste Partnersh
York Natural Environment Panel	York Potash
	A Reynard
York Natural Environment Trust	Lafarge Aggregates
York Residents Against Incineration Yorkshire Architectural and York	Clarke Plant Hire & Contractors
Archaeological Society	Murray Brown & Son
A.I.R.E Environmental Group	Oakley Plant Ltd
Friends of the Earth - Yorkshire & Humber and	Tarmac
the North East	HACS Ltd
	Earthstrip Waste Disposal
Newton -le-Willows Climate Change Group	C F Harris Ltd
Frack Free North Yorkshire	Environmental Services Association
Harrogate Sustainability Group	Bailey Skip Hire
NYCC- Natural Environment Team	Sherburn Stone Co. Ltd
NYCC Waste Management	KMR Skip Hire Ltd
NYCC Economic Development Unit	York Handmade Brick Co.
NYCC Education	Mone Brothers Excavations Ltd
NYCC PRoW	Wrights of Crockey Hill Ltd
NYCC Policy Performance and Partnership Unit	Peacock Brothers
Flood Management Officer	David L Walker Limited
NYCC Planning DC (all DC officers)	Banks Development Division
MWDF Members Working Group	FCC Environment (Northern Division)
NYCC- WACS Development and Ooutreach	Scottish and Southern Plc
Team	Peacock & Smith (on behalf of J & L Pigg &
NYCC Historic Environment Team	Sons)
NYCC Highways	Aggregate Industries
City of York Waste Management	Hanson UK
Block Stone Ltd	Yorkshire Mineral Company

Littlethorpe Potteries	Andy's Motor Spares
Architectural Stone Supplies	Bean Sheaf Garage
Cook & Son (Sand Suppliers) Ltd	Brompton Autos
FD Todd & Sons Ltd	C Addyman
Fenstone Minerals Ltd	Coastal Breakers
Lightwater Quarries Ltd	D Green & Sons (Greens of Skipton)
Sibelco	Ecoplas
Silica and Moulding Sands Association	Harpers Waste Management Ltd
(SAMSA)	Harrogate Vehicle Recycle
New Earth Solutions Ltd	KA Anderson Metal Recyclers Ltd
W Clifford Watts & Co Ltd	Leading Solvent Supplies Ltd
CEMEX	M Metcalfe and Sons
FTMINS Limited (on behalf of Mrs R Gibbon)	Mallorys Motors
Savills (L&P) Ltd	Micro-Metalsmiths Ltd
Allerton Park Estate	Morris & Co
, motorr an Louis	Mr BT Neal & Mr JP Skaife
Mytum & Selby Waste Management Ltd	Mr P Barker
RMC Aggregates (Northern Ltd)	NF Seymour and Son
Cleveland Potash	Oak City Ltd
Lafargetarmac	Owen Environmental Services
Lightwater Holdings Limited	P Farrow & Sons Ltd
Green Bank Farm Quarry	
Morley Bros	Greystones Aggregates and Recycling
Tadcaster Building Limestone	Porkys Auto Spares
Fitzwilliam (Malton) Estates	R&I Heugh
Cropton Lane Quarry	Ripon Recycling Ltd
The Potter Group Ltd	Ryedale Skip Hire
R Elliott Associates Ltd	Smiths Metals
British Aggregates Association	Taperell Environmental
Institute of Quarrying	Thorne Environmental
British Ceramic Confederation	Bradley Brothers
British Marine Aggregate Producers	W Norths (PV) Ltd
Association	Whitby Salvage
Stone Federation GB	Whites Recycling Solutions Ltd
Donarbon Ltd	Wright Construction
Moverley Demolition and Skip Hire	York Recycling Ltd
Settle Coal Company Ltd	Folkton Wold Quarry Ltd
Gwilliam Recycling	CW Skips Ltd
Genta Environmental Ltd	Dalkia Bio Energy Ltd
Ripon Car and Commercial Spares	Escrick Environmental Services
Amey Cespa Ltd (Allerton Waste Recovery Park)	Mosley Waste Management W Dale & Son Ltd
Jubilee Mills Ltd	Sedacol
Infinis	R & J Farrow
ENERG Group	
A1 Skip Hire	British Gypsum Savills
A F Calvert	Savills

Composite Energy Ltd	Company of Merchant Adventurers of the of York
Wintringham Estate	Confederation of Passenger Transport
White Quarry Farm	(Yorkshire)
3rd Energy	Constructive Individuals
20th Century Society	Countryside Properties (Northern) Ltd
3Ps People Promoting Participation	CRED Ltd (Carbon Reduction)
Age UK (Scarborough)	Crosby Homes
Age UK York	CSSC Properties Ltd
Amec	Redcar & Cleveland Partnership
Arriva Yorkshire	Campaign for Real Ale
Ashtenne Asset Management Ltd	Yorkshire and the Humber TUC
Aviva	Ryedale Community Planning
BBC Radio York	WWF UK
Beck Developments	VVVVI OIC
Bellway Homes Ltd	Country Land and Business Association
Bishop of Selby (Diocese of York)	Freight Transport Association
	Department for Education
Confederation of UK Coal Producers (CoalPro)	Tees, East and North Yorkshire Ambulance
Leeds Bradford International Airport	Service
Yorkshire Agricultural Society	
CSL Surveys	Hambleton Local Strategic Partnership
British Geological Survey	Harrogate Local Strategic Partnership
Mineral Valuer	rianogate Local Strategio i artiferomp
Buckley Burnett Limited	Richmondshire Local Strategic Partnership
Campaign for Real Ale	Ryedale Local Strategic Partnership
Carr Junior Council	
	Scarborough Local Strategic Partnership
Yorkshire and Humber Ecological Data Trust	Selby Local Strategic Partnership
York in Transition	Confederation of British Industry
BEST (Bentham: An Environmentally Sustainable Town)	Harrogate Borough Council (Ecology) Turley Associates for Durham Tees Valley
The Crown Estate	Airport
Council for National Parks	Northern Trust
The Home Builders' Federation	Rural Housing Enabler (Scarborough)
Rural Development Commission	
Harrogate LA21 Group	Tees Valley Rural Community Council
Scarborough LA21 Group	Home Energy Advice
Selby LA21 Group	North Yorkshire Moors Railway
Ryedale LA21 Group	Yorkshire Archaeological Society
	Tees Archaeology
Scarborough Borough Council (Ecology)	North Yorkshire Sport
Centros	Broadacres
City of York Labour Party	
Claxton Construction Ltd	Boroughbridge & District Chamber of Trade
	York Civic Trust
Commercial Development Projects Limited	York Civic Trust
Commercial Estates Group and Hallam Land	Stephensons Estate Agents

Fitzgerald-Harts Solicitors	Road Haulage Association
CO2 Sense	Poval Institute of Chartered Surveyors
Cunnane Town Planning	Royal Institute of Chartered Surveyors RTPI Yorkshire
National Fadoration of Consultainon Crausa	
National Federation of Gypsy Liaison Groups	Safer York Partnership
Parish Council Group Against Allerton Waste Incinerator	Safer York Partnership
Saint Gobain Glass UK	Science City York
Saint State St	Shepherd Design Group
Commercial Boat Operators Association	Shepherd Group Properties
Economic Development Board	Siemens Transportation Systems
Energy Efficiency Advice Centre	Stephenson & Son
	The Helmsley Group Ltd
Equality and Human Rights Commission	Valuing People Partnership Board
EWS	Visit York
Farming & Wildlife Advisory Group	
Federation of Residents and Community	Visit York (formerly York Tourism Partnershi
Associations	Walton & Co
First/Keolis Transpennine Ltd	Welcome to Yorkshire
Flanagan James Limited	White Young Green Planning
Gerald eve	Without Walls Partnership
GVA Grimley Ltd	WOD D
Healthy City Board	WSP Development and Transportation
Higher York	York & District Citizens Advice Bureau
Higher York Joint Student Union	York & District Trade Council
Home Housing Association	Tork a District Trade Scarron
Housing Corporation	York and District Trades Union Council
Job Centre Plus	York Archaeological and Yorkshire
Joseph Rowntree Foundation	Architectural Society
Joseph Rowntree Housing Trust	York Archaeological Forum
Joseph Rowntree Housing Trust	Vaul Dlind 9 Dantially Ciabted Caniety
LEAF	York Situ Centre Ministry Team Vork
Mental Health Forum	York City Centre Ministry Team/York Workplace Chaplaincy/One Voice
Metro	York City Centre Partnership Ltd
Minsters Rail Campaign	York Council for Voluntary Service
National Federation of Bus Users	York Cycle Campaign
	York Diocesan Office
National Museum of Science & Industry	York District Sports Federation
Northern Rail	York Guild of Building
Office of Government Commerce	TOIR Guild of Building
Older Citizens Advocacy York	York Health Services NHS Acute Trust
Older People's Assembly	York Hospitality Association
Parochial Church Council Church of the Holy	York Hospitals NHS Trust
Redeemer	York Housing Association Ltd
Passenger Transport Network	York Independent Living Network
Places for People	York Leisure Partnership
	York Mosque
Pocklington and Wolds Gateway Partnership	·
	York Open Planning Forum

Vork Proporty Forum	Kyle & Upper Ouse Internal Drainage Boar
York Property Forum	Northern Gas Networks
York Racial Equality Network	Npower Renewables
York St John University	York Consortium of Drainage Boards
York-Heworth Congregation of Jehovah's Witnesses	Forest Enterprise
VVIII 100000	Thirsk and Malton MP
Yorkshire Ambulance Service NHS Trust	THIRDK GITG MARCH WI
Yorkshire Business Pride (City Centre Partnership)	Middlesbrough South and East Cleveland (
Yorkshire Footpath Trust	Lambert Smith Hampton
Archdeacon of York	P&HS Architects
	Harrogate and Knaresborough MP
Church Commissioners for England	Sanctuary
Her Majesty's Courts Service	North Star
National Offender Management Service	Stephenson and Son
Redcar and Cleveland Borough Council	Fusion Online Ltd
(Neighbourhoods)	BHD Partnership
Northallerton and District Voluntary Service	Scarborough and Whitby MP
Association	MP Richmond (Yorks)
Redcar and Cleveland Borough Council	Boulton and Cooper
-	Seachange
Pickering Civic Society	HLL Humberts Leisure
North Yorkshire Timber Freight Partnership	Eak Valley Beilway Dayslanment Company
Settle Freight Quality Partnership	Esk Valley Railway Development Company
V-1-11	Whitby Seafoods
York Hospitals NHS Foundation Trust	Middlethorpe Estates Persimmon Homes
York Practice Based Commissioning Group	
<u>g</u> p	HartLaw LLP
Department for Business Innovation and Skills	Coors Brewery Chatsworth Settlement Trustees - Bolton
Health and Safety Executive	Abbey
Ministry of Defence	Middleton Lodge Estates Ltd
Defence Estates	Dacre, Son & Hartley
NHS England- North	Scottish & Newcastle UK
The Planning Inspectorate	Heineken UK
	Wm Morrison Supermarkets Plc
Local Government Yorkshire and Humber	Severfield Reeves Projects Ltd
Department for Transport	MJF Architects
York Helath and Wellbeing Board	Asda St James Ltd
DEFRA	Petroleum Safety Services Ltd
National Health Service Commissioning Board	Samuel Smith Old Brewery
E On	Selby and Ainsty MP
Electricity North West Ltd	Northminster Properties Ltd
United Utilities	Barratt Developments PLC
British Telecommunications Plc	Barratt Homes (York) Ltd
	Skipon and Ripon MP
Association of Drainage Authorities	York Central MP
NYnet	York Outer MP

Quod Ingeni	Theatre Royal
Architectural & Creative Design & Ekorex Homes Ltd	Tower Estates (York) Ltd
	York Arc Light
Askham Bryan College	York Autoport Garage
Askham Grange	York Minstermen
Bellway Homes Yorkshire Ltd	York People First 2000
Boots plc	York Railway Institute
BRE	York St John University
Craftsmen in Wood	York Tomorrow
P&O Estates	York Youth Council
Opus Land (North) Ltd	Yorkshire MESMAC
Pilcher Properties	Yorkshire Philosophical Society
York Green Party	Barratt Homes, Persimmon Homes, Miller
DWA Architects	Homes, Shepherd Homes, Taylor Wimpey
Euro Car Parks Ltd	Helmsley Group
Evans of Leeds Ltd	Bio-Rad Laboratories Limited
Family Mediation	Cadbury Trebor Bassett Ltd
Fenwick Ltd	Commercial Estates Group
Future Prospects	Commercial Estates Group
Gillygate Surgery	Consortium of Landowners of Land South
Halcrow	Moor Lane
Kentmere House Gallery	Costco Wholesale UK Ltd
King Sturge	Crockey Hill Properties Limited
King Sturge LLP	Diocese of Ripon and Leeds
Laverack Associates Architects	Elvington Park Ltd
Leeman Stores	F & B Simpson, Mrs Kay and J Exton
Lidgett Grove Scout Group	First York
Lives Unlimited	GHT Developments Ltd
Local Dialogue LLP	Halifax Estates
National Rail Supplies Ltd	Hallam Land Management Ltd
National Railway Museum	Harworth Estates
Piccadilly Autos	Howarth Timber Group
Pioneer	KeyLand Developments Ltd
	Land Securities Plc
Potts Parry & Ives Chartered Architects	Landmatch Ltd
Purey Cust Nuffield Hospital	Lands Improvement
Quintain Estates & Development plc	Leda Properties Ltd
Royal Mail Group Plc	·
ASDA Stores Ltd	LXB Properties Ltd Marsden Homes Ltd
Tesco Stores Limited	
The College of Law	McCarthy & Stone Ltd
The Co-operative Group	Melrose PLC
The General Store	Miller Homes Ltd
The Groves Residents Association	Miller Homes Ltd
The Market Garden	Monks Cross North Consortium
The Showmen's Guild of Great Britain	Monks Cross Shopping Park Trust
	Mitchells & Butlers (Property) Ltd
The Theatres Trust	Novus Investments Ltd

R S Cockerill (York) Ltd REIT	York Residential Landlords Association
Royal Mail Group Property	Yorkshire Housing
· · · · ·	Linden Homes
Sainsbury's Supermarket Ltd Shepherd Construction	Monks Cross Shopping Centre
•	Youth Forum
Shepherd Homes Ltd Shirethorn Ltd	Youth Service - V & I Coordinator
Shirethorn Ltd Ashtenne Industrial Fund LLP	Rushbond Group
	NMSI Planning & Development Unit
Associated British Foods plc	Victorian Society
The Grimston Bar Development Group	Bramhall Blenkharn Architects Ltd
The Landowners Consortium	Yorkshire Coastliner
The Moor Lane Consortium	Loxley Homes
The Retreat Ltd	Redrow Homes (North) Ltd
The Wilberforce Trust	Ward Hadaway Solicitors
Thomlinsons Solicitors of Wetherby	George F White
Tiger Developments	George Wimpey West Yorkshire Ltd
Trustees of Mrs G M Ward Trust	The Lawn Tennis Association
W M Birch & Sons Ltd	Tangent Properties
Water Lane Ltd	Robinson Design Group
vvator Edilo Eta	George F White
William Birch & Sons & Other Clients	Pre-School Learning Alliance
Wimpey Homes	FLP
Wyevale Garden Centres	Chris Thomas Ltd Outdoor Advertising
	Consultants
York Business Park Developments Ltd	Hogg Builders (York) Ltd
York Central Landowners Group	George Wimpey Strategic Land
York Designer Outlet	Redrow Homes Yorkshire
York Diocesan Board of Finance	Stewart Ross Associates
Iceni Projects Limited	National Car Parks Ltd
Daniel Gath Homes	Land Securities Properties Ltd
Hotel Solutions	Lifelong Learning Partnership
David Chapman Associates2488	Lions Club
Terence O'Rourke	McArthur Glen Designer Outlet
George Wimpey North Yorkshire Ltd	National Centre of Early Music
Bovis Homes Ltd	Newsquest (York) Ltd
NorthCountry Homes Group Ltd	O'Neil, Beechey, O'Neil Architects
Faber Maunsell	Ware and Kay LLP
FLP	
Gladman Developments	York (Trenchard) Residents Company
Banks Group	York Carers Together
T H Hobson Ltd	York Cycle Show Committee
Halcrow Group Ltd	York Museums Trust
United Co-operatives Ltd	York Racecourse Committee
Strathmore Estates	York Traveller's Trust
Science City York	York@Large
University of York	Yorkshire Air Museum

Where to see the Minerals and Waste Joint Plan

The Issues and Options Consultation and all supporting documents may be seen on the web site: www.northyorks.gov.uk/mwconsult

The main Issues and Options Consultation is also available for inspection at the following locations during their normal opening times:

Craven District

Council Offices:

Craven District Council, 1 Belle Vue Square, Broughton Road, Skipton, BD23 1FJ. Tel: 01729 700600

Libraries and Information Centres:

- Bentham Library Main Street, High Bentham, Lancaster, LA2 7JU.
- Crosshills Library, Main Street, Crosshills, Keighley, BD20 8TQ.
- Embsay Library, The Institute, Main Street, Embsay-with-Eastby, Skipton, BD23 6RE.
- Gargrave Library, Gargrave village hall, West Street, Gargrave, Skipton, BD23 3RD
- Grassington Library, Garrs Lane, Grassington, Skipton, BD23 5AA.
- Ingleton Library, Main Street, Ingleton, Carnforth, Lancaster, LA6 3HG.
- Settle Library, 4 High Street, Settle, BD24 9EX.
- Skipton Library, High Street, Skipton, BD23 1JX.

Hambleton District

Council Offices:

Hambleton District Council, Civic Centre, Stone Cross, Northallerton, DL6 2UU. Tel: 0845 1211 555

Libraries and Information Centres:

- Bedale Library, Bedale Hall. Bedale, DL8 1AA. Tel:
- Easingwold Library, Market Place, Easingwold, York, YO6 3AN.
- Great Ayton Library, 105b High Street, Great Ayton, Middlesbrough, TS9 6NB.
- Northallerton Library, 1 Thirsk Road, Northallerton, DL6 1PT.
- Stokesley Library, Town Close, Manor Road, Stokesley, Middlesbrough, TS9 5DH.
- Thirsk Library, Finkle Street, Thirsk, YO7 1DA. Tel: 01845 522268

Harrogate Borough

Council Offices:

Harrogate Borough Council, Council Offices, Crescent Gardens, Harrogate, HG1 2SG. Tel: 01423
 500600

Libraries and Information Centres:

- Bilton Library, Bilton Lane, Harrogate, HG1 3DT.
- Boroughbridge Library, 17 St James Square, Boroughbridge, YO5 9AR.
- Harrogate Library, Victoria Avenue, Harrogate, HG1 1EG.
- Knaresborough Library, Market Place, Knaresborough, HG5 8AG.
- Masham Community Library, Mashamshire Community Office, Little Market Place, Masham, HG4 4DY.
- Pateley Bridge Library, 28 High Street, Pateley Bridge, Harrogate, HG3 5JU.
- Ripon Library, The Arcade, Ripon, HG4 1AG.
- Starbeck Library, 68A High Street, Starbeck, Harrogate, HG2 7LW

Richmondshire District

Council Offices:

• Richmondshire District Council, Swale House, Frenchgate, DL10 4JE. Tel: 01748 829100

Libraries and Information Centres:

- Catterick Garrison Library, Gough Road, Catterick Garrison, DL9 3EL.
- Colburn Library, The Broadway, Colburn, Catterick Garrison, Catterick. DL9 4RF.
- Hawes Library, The Neukin Market Place, Hawes, DL8 3RA.
- Leyburn Library, Thornborough Hall, Leyburn, DL8 5AB.
- Richmond Library, Queen's Road Richmond, DL10 4AE.

Ryedale District

Council Offices:

• Ryedale District Council, Ryedale House, Malton, YO17 7HH. Tel: 01653 600666

Libraries and Information Centres:

- Helmsley Library, Town Hall, Helmsley, York, YO62 5BL. Tel: 01439 770619
- Kirkbymoorside Library, Church House, 7 Martet Place, Kirkbymoorside, York, YO6 6AT.
- Malton Library, St. Michael Street, Malton, YO17 7LJ.
- Norton Library, Commercial Centre, Norton, Malton, YO17 9ES,
- Pickering Library, The Ropery, Pickering, North Yorkshire, YO18 8DY.

North York Moors National Park (including part of Redcar and Cleveland)

Council Offices:

- North York Moors National Park Authority offices, The Old Vicarage, Bondgate, Helmsley, YO62 5BP
- The Moors National Park Centre, Lodge Lane, Danby, Whitby, YO21 2NB
- Sutton Bank National Park Centre, Sutton Bank, Thirsk, YO7 2EH

Libraries and Information Centres:

- Guisborough Library, 90 Westgate, Guisborough, TS14 6AP
- Loftus Library, Hall Grounds, Loftus, Saltburn, TS13 4HJ

Scarborough Borough

Council Offices:

Scarborough Borough Council, Town Hall, St Nicholas Street, Scarborough, YO11 2HG. Tel: 01723
 232323

Libraries and Information Centres:

- Derwent Valley Bridge Community Library, 3 Pickering Road, West Ayton, Scarborough, YO13 9JE.
- Eastfield Library, High Street, Scarborough, YO11 3LL.
- Scalby Library, 450 Scalby Road, ewby, Scarborough, YO12 6EE.
- Scarborough Library, Vernon Road, Scarborough, YO11 2NN. Tel:
- Whitby Library, Windsor Terrace, Whitby, YO2 1ET.
- Filey Library, Station Avenue, Filey, YO14 9AE.

Selby District

Council Offices:

• Selby District Council, Portholme Road, Selby, YO8 4SB. Tel: 01757 705101

Libraries and Information Centres:

- Selby Library, 52 Micklegate, Selby, YO8 4EQ.
- Barlby Library, Howden Rd, Barlby, Selby, YO8 5JE.
- Sherburn-In-Elmet Library, Finkle Hill, Sherburn-In-Elmet, West Yorkshire LS25 6AE.
- Tadcaster Library, Station Road, Tadcaster, LS24 9JG.

City of York

Council Offices:

• West Offices, Station Rise, York, YO1 6GA

Libraries and Information Centres:

- Acomb library, Front Street, York, Y024 3BZ
- Bishopthorpe Library, Main Street, York, YO23 2RB
- Clifton Explore Library, Rawcliffe Lane, York, YO30 5SJ
- Copmanthorpe Library, Village Centre, Main Street, York, YO23 3SU
- Dringhouses Library, Tadcaster Road, York, YO24 1LR

- Dunnington Library, The Reading Room, Church Street, York, YO19 5PW
- Fulford Library, St Oswald's CE School, Heslington Lane, York, YO10 4LX
- Haxby Explore Library, Station Road, York, YO32 3LT
- Huntington Library, Garth Road, York, YO32 9QJ
- Mobile library
- New Earswick Library, Hawthorn Terrace, New Earswick Children's Centre, York, YO32 4BY
- Poppleton Library, The Village, York, YO26 6JT
- Rowntree Park Reading Cafe, Rowntree Park Lodge, Richardson Street, York, YO23 1JU
- Strensall Library, 19 The Village, York, YO32 5XS
- Sycamore House Reading Cafe, 30 Clarence Street, York, YO31 7EW
- Tang Hall Explore Library, Fifth Avenue, York, YO31 OPR
- York Explore Library, Library Square, York, YO1 7DS

Appendix 3G: Summary of Drop-in session (Issues and Option Consultation)

Number of Visitors and Key themes

Drop-In Event Location Number of Visitors		Consultee Types
Selby Library	4	3 General, 1 Parish Cllr
Malton Library	4	3 General, 1 Parish Clerk
Skipton Library	3	3 General
Scarborough Library 24		21 General, 1 County Cllr, 2 Borough Cllrs
Helmsley Library	10	9 General, 1 County Cllr
Bentham Library 5 4 General,1 District Cllr		4 General,1 District Cllr
York Council Offices	12	12 General
Whitby Library 8		8 General
Northallerton Library 11		1 PC, 2 EAG, 8 General
Richmond Library	8	5 General, 3 Parish Cllrs
Harrogate Library	3	2 EAG, 1 land owner
Total	92	76 General, 5 Parish Cllr, 1 Parish Clerk, 2 County Cllrs, 3 Borough/District Cllrs, 4 EAG, 1 land owner

Total Issues	Total Number
Opposition to, concerned about or general enquiries regarding Fracking / Shale Gas Extraction	35
Protection of communities and environment from gas development	1
Information requests about Potash	10
Supports Recycling of waste	3
In favour of incineration of Waste if properly regulated	1
Information request about waste matters	4
Enquiries about Incineration of waste, Including AWRP	5
Enforcing the restoration of mineral sites once working completed	2
Re-opening of dormant sites	1
Interaction of the Plan with the Yorkshire Dales	1
Information request about mineral matters	2
General enquiry about open cast mining	1
Enquiry about Marine Conservation Areas	1
Enquiry about Building Stone	2
Issues relating to PROW	1
Proposals in the Copmanthorpe area	1

General discussion about issues in the Kirkby Fleetham area, including drainage and flooding issues and Highways issues	4
Proposals in the Craven area	1
General sites enquiry	5
Request for more information about site west of Scruton	1
Site Submission in the Harrogate area	1
Concerns about proposal at Whitewall	1
General enquiry about the timescales, issues and considerations of clay sites including the economic viability of the sites	1
Provide adequate information so that respondents can make an informed response	1
General enquiry about the Joint Plan	13

Appendix 3H List of Respondents. (Issues and Options Stage)

Responden t Number	Name
2766	Derbyshire County Council
96	Cumbria County Council
92	Durham County Council
2768	Norfolk County Council
	· · · · · · · · · · · · · · · · · · ·
118	East Riding of Yorkshire Council
306	Redcar & Cleveland Council
2991	Envireau Water
2864	Coke Turner & Co Limited
2781	Cromwell Wood Estate Co Ltd
94	Craven District Council
330	Harrogate Borough Council
116	Ryedale District Council
1167	Hambleton Sustainable Development and Planning Policy
286	Scarborough Borough Council
97	Richmondshire District Council
74	Selby District Council
122	CPRE (Swaledale Branch)
128	Yorkshire Wildlife Trust
113	Howardian Hills AONB
134	Nidderdale AONB
2776	Frack Free North Yorkshire
362	Harrogate Friends of the Earth
2854	Norton Action Group
297	National Farmers Union
294	Canal & River Trust
2812	Trans Pennine Trail Office
2814	Scruton Quarry Action
2996	Group Scruton Playing Fields Association
2992	Friends of the Earth
2970	Frack Free York
2982	Friends of the Earth
171	North Yorkshire Waste Action Group (NYWAG)
2215	CPRE (Hambleton Branch)
1033	CTC North Yorkshire
1000	OTO HOLLI TORROLLIO

Friends of the Earth - Yorkshire & Humber and to North East 2918 Wensleydale Railway plc 2333 Dringhouses and Woodthorpe Planning Par 2609 York Environment Forum 1112 RSPB North 1101 Yorkshire Geological Society 1270 Kirkby Fleetham Environmental Action Gro 2145 Petroleum Safety Services Ltd 2966 Green Party 2865 Zurich Assurance Ltd 2841 Scarborough, Whitby and Ryedale Green Party 2950 Blue Lagoon Diving & Leisure Ltd	nel
North East 2918 Wensleydale Railway plc 2333 Dringhouses and Woodthorpe Planning Par 2609 York Environment Forum 1112 RSPB North 1101 Yorkshire Geological Society 1270 Kirkby Fleetham Environmental Action Gro 2145 Petroleum Safety Services Ltd 2966 Green Party 2865 Zurich Assurance Ltd 2841 Scarborough, Whitby and Ryedale Green Party 2950 Blue Lagoon Diving &	nel
2918 Wensleydale Railway plc 2333 Dringhouses and Woodthorpe Planning Par 2609 York Environment Forum 1112 RSPB North 1101 Yorkshire Geological Society 1270 Kirkby Fleetham Environmental Action Gro 2145 Petroleum Safety Services Ltd 2966 Green Party 2865 Zurich Assurance Ltd 2841 Scarborough, Whitby and Ryedale Green Party 2950 Blue Lagoon Diving &	up
2333 Dringhouses and Woodthorpe Planning Par 2609 York Environment Forum 1112 RSPB North 1101 Yorkshire Geological Society 1270 Kirkby Fleetham Environmental Action Gro 2145 Petroleum Safety Services Ltd 2966 Green Party 2865 Zurich Assurance Ltd 2841 Scarborough, Whitby and Ryedale Green Party 2950 Blue Lagoon Diving &	up
Woodthorpe Planning Par 2609 York Environment Forum 1112 RSPB North 1101 Yorkshire Geological Society 1270 Kirkby Fleetham Environmental Action Gro 2145 Petroleum Safety Services Ltd 2966 Green Party 2865 Zurich Assurance Ltd 2841 Scarborough, Whitby and Ryedale Green Party 2950 Blue Lagoon Diving &	up
2609 York Environment Forum 1112 RSPB North 1101 Yorkshire Geological Society 1270 Kirkby Fleetham Environmental Action Gro 2145 Petroleum Safety Services Ltd 2966 Green Party 2865 Zurich Assurance Ltd 2841 Scarborough, Whitby and Ryedale Green Party 2950 Blue Lagoon Diving &	up
1112 RSPB North 1101 Yorkshire Geological Society 1270 Kirkby Fleetham Environmental Action Gro 2145 Petroleum Safety Services Ltd 2966 Green Party 2865 Zurich Assurance Ltd 2841 Scarborough, Whitby and Ryedale Green Party 2950 Blue Lagoon Diving &	•
1101 Yorkshire Geological Society 1270 Kirkby Fleetham Environmental Action Gro 2145 Petroleum Safety Services Ltd 2966 Green Party 2865 Zurich Assurance Ltd 2841 Scarborough, Whitby and Ryedale Green Party 2950 Blue Lagoon Diving &	•
Society 1270 Kirkby Fleetham Environmental Action Gro 2145 Petroleum Safety Services Ltd 2966 Green Party 2865 Zurich Assurance Ltd 2841 Scarborough, Whitby and Ryedale Green Party 2950 Blue Lagoon Diving &	•
1270 Kirkby Fleetham Environmental Action Gro 2145 Petroleum Safety Services Ltd 2966 Green Party 2865 Zurich Assurance Ltd 2841 Scarborough, Whitby and Ryedale Green Party 2950 Blue Lagoon Diving &	•
2145 Petroleum Safety Services Ltd 2966 Green Party 2865 Zurich Assurance Ltd 2841 Scarborough, Whitby and Ryedale Green Party 2950 Blue Lagoon Diving &	•
Ltd 2966 Green Party 2865 Zurich Assurance Ltd 2841 Scarborough, Whitby and Ryedale Green Party 2950 Blue Lagoon Diving &	S
2966 Green Party 2865 Zurich Assurance Ltd 2841 Scarborough, Whitby and Ryedale Green Party 2950 Blue Lagoon Diving &	
2841 Scarborough, Whitby and Ryedale Green Party 2950 Blue Lagoon Diving &	
Ryedale Green Party 2950 Blue Lagoon Diving &	
2950 Blue Lagoon Diving &	
Laigura Ltd	
2993 Dawnay Estates	
,	
1461 Cunnane Town Planning LLP (on behalf of Samuel	
Smith Old Brewery)	
1541	
2968 York Green Party	
1153 NYCC Highways	
1140 Sibelco	
1135 Lightwater Quarries Ltd	
127 UK Coal Operations Ltd	
1102 Hanson UK	
129 Yorwaste Ltd	
115 Minerals Products	
Association 135 FCC Environment	
150 Barton Willmore LLP on behalf of Egdon Resource	20
(UK) Limited	,,,
57 Plasmor Ltd	
1100 Aggregate Industries	
1577 Lafarge Tarmac	
1157 W Clifford Watts & Co Ltd	
2760 White Quarry Farm	

3023	Chas Long & Son (Aggregates) Ltd
2759	Wintringham Estate
312	Clarke Plant Hire &
	Contractors
419	Scottish and Southern Plc
2180	Peel Environmental Limited
2840	Stubbs, Raine & Dennison
252	York Potash
250	Dart Energy (Europe) Ltd
2236	Amey Cespa Ltd (Allerton Waste Recovery Park)
2762	Third Energy Limited
341	York Handmade Brick Co.
2994	Inland Waterways Association- West Riding Branch
2943	Yorkshire Coast Minerals Association
2310	Commercial Boat Operators Association
2250	York, North Yorkshire and East Riding Local Enterprise Partnership (YNYER LEP)
292	The Crown Estate
2921	The Strickland Estate
1022	Constructive Individuals
2779	Pickering Civic Society
836	Scruton Parish Council
422	Bilton-in-Ainsty with Bickerton Parish Council
497	Cridling Stubbs Parish Council
546	Farnham Parish Meeting
585	Green Hammerton Parish Council
623	Hovingham & Scackleton Parish Council
636	Huttons Ambo Parish Council
670	North Stainley-with- Slenningford Parish Council
713	Kirkby Fleetham with Fencote Parish Council
734	Kirby Hall, Little Ouseburn & Thorpe Underwood Parish Council
520	East Ayton Parish Council
801	Pickering Town Council

969	Wykeham Parish Council
883	Sutton-under- Whitestonecliffe Parish Council
897	Thornton le Dale Parish Council
911	Tockwith & Wilstrop Parish Council
968	Womersley Parish Council
766	Marton-cum-Grafton Parish Council
1097	Rufforth and Knapton Parish Council
121	Environment Agency
120	English Heritage
119	Natural England
1111	The Coal Authority
112	Highways Agency
61	National Grid Gas and Electric
295	Northumbrian Water Ltd

In addition to those respondents above 222 Individuals responded to the consultation

Appendix 3I: Joint Authorities Response to Consultation comments. (Issues and Options Stage)

The following table presents a condensed summary of comments received at Issues and options stage, together with a response by the Joint Plan Authorities.

A more comprehensive summary of comments received is available on the Joint plan webpage www.northyorks.gov.uk/mwjointplan

The Responses are grouped based on the relevant question and the Option Id Box (as presented in the main Issues and Options consultation document) to which they were made, or have been subsequently considered. To help identify main issues and responses a list of Id boxes and titles presented in the Issues and Options consultation is included below.

id	Issue title
ld01	Broad geographical approach to
	supply of aggregates
ld02	Locational approach to new
	sources of supply of aggregate
ld03	Calculating sand and gravel
	provision
ld04	Overall distribution of sand and
	gravel provision
ld05	Landbanks for sand and gravel
ld06	Safeguarding of sand and gravel
	resources
ld07	Provision of crushed rock
ld08	Maintenance of landbanks for
	crushed rock
Id09	Safeguarding crushed rock
ld10	Concreting sand and gravel
ld11	Building sand delivery
ld12	Magnesian limestone delivery

ld13	Unallocated extensions to existing
	aggregate quarries
ld14	Supply of alternatives to landwon
	primary aggregates
ld15	Continuity of supply of silica sand
ld16	Silica sand resources safeguarding
ld17	Continuity of supply of clay
ld18	Incidental working of clay in
	association with other minerals
ld19	Clay resources safeguarding
ld20	Continuity of supply of building
	stone
ld21	Use of building stone
ld22	Safeguarding building stone
ld23	Overall spatial options for oil and
	gas
ld24	Co-ordination of gas extraction and
	processing
ld25	Gas developments (Exploration and
	appraisal)

ld26	Gas developments (Production and
	processing)
ld27	Coal mine methane
ld28	Coal bed methane, underground
	coal gasification, shale gas and
	carbon and gas storage
ld29	Continuity of supply of deep coal
ld30	Shallow coal
ld31	Safeguarding shallow coal
ld32	Safeguarding deep coal
ld33	Disposal of colliery spoil
ld34	Potash supply
ld35	Safeguarding potash
ld36	Supply of gypsum
ld37	Gypsum safeguarding
ld38	Safeguarding of deep mineral
	resources
ld39	Supply of vein minerals
ld40	Safeguarding vein minerals
	· · · · · · · · · · · · · · · · · · ·

ld41	Borrow pits
ld42	Overall approach to the waste
	hierarchy
ld43	Strategic role of the Plan area in
	the management of waste
ld44	Meeting waste management
	capacity requirements – Local
	Authority Collected Waste
ld45	Meeting waste management
	capacity requirements –
	Commercial and Industrial waste
ld46	Meeting waste management
	capacity requirements –
	Construction Demolition and
1147	Excavation waste
Id47	Managing agricultural waste
ld48	Managing Low Level (Non-nuclear)
1.140	Radioactive waste
ld49	Managing waste water (sewage
Id50	Sludge)
Id50	Managing power station ash
1051	Overall locational principle for
ld52	provision of new waste capacity
Id52	Waste site identification principles
1053	Waste management facility
Id54	safeguarding
Id54	Transport infrastructure
เนออ	Transport infrastructure
Id56	safeguarding Locations for ancillary minerals
1030	infrastructure
ld57	Minerals ancillary infrastructure
lus/	safeguarding
ld58	0 0
เนอช	Presumption in favour of

	sustainable development	
ld59	Local amenity and cumulative	
	impacts	
Id60 Transport of minerals and waste		
	and associated traffic impacts	
ld61	North York Moors National Park	
	and AONBs	
ld62	Minerals and waste development in	
	the Green Belt	
ld63	Landscape	
Id64	Biodiversity and Geodiversity	
ld65	Historic environment	
ld66	Water environment	
ld67	Strategic approach to reclamation	
	and afteruse	
ld68	Sustainable design, construction	
	and operation of development	
ld69	Other criteria for minerals and	
	waste development	
Id70 Developments proposed within		
	Mineral Safeguarding Areas	
ld71	Consideration of applications in	
	minerals consultation areas	
ld72	Coal mining legacy	

ld Box	Brief overview of consultation responses	Joint Authorities Response to Comments Received Against Each id Box
Id01	Key Messages Q7: Several responses suggested that there should be no restriction on where aggregates are worked and that the City of York should contribute to aggregate supply. Converse views were also received which sought to see a restriction of working within the North York Moors National Park and AONBs. Developing a policy which locates sites close to markets was also raised and supported in some consultation responses. One representation sought to clarify the interpretation of the NPPF within the consultation and suggested that whilst the NPPF states that 'as far as practical' landbanks should be maintained outside the National Park and AONBs this does not necessarily mean that there should be a blanket ban of working in these areas. Key Messages Q8: A range of alternative options were suggested in the responses along with justification as to why they have or have not been taken forward, are detailed in the 'The Identification of Alternative Options and Progression to Preferred Options Paper' available to view on www.northyorks.gov.uk/mwevidence	Whilst mixed views were received on the degree of constraint that should be applied in the NP and AONBs, it is considered that a relatively high level of constraint is appropriate, taking into account the requirements of national minerals policy. It is acknowledged that it may be reasonable to allow some more flexibility in AONBs in relation to the approach towards existing aggregates quarries and this distinction could be reflected in policy. It is agreed that incidental extraction of aggregate in association with building stone in these areas could be appropriate in some circumstances. It is also accepted that it would be appropriate in principle to support sand and gravel working within the City of York area, taking into account national policy and guidance. In practice opportunities for working in this area are likely to be very limited.
Id02	Key Messages Q9: Responses expressed mixed views on which option is preferred. Support was given to option 3 because of the flexibility it provides. Responses which supported option 1 did so as it as it would reduce the overall transport distances and those that did not specify a particular option did express support for sourcing aggregates as near as possible to intended markets or that environmental factors should be taken into account. One respondent did not express support for any of the options presented because it was considered that they do not take account of the importance of existing supply patterns in relation to respective markets. Support was also expressed for option 2 as this approach would help NY continue with the north/south landbanks which would help the MPAs in the NE region meet their needs. Concern was expressed about the traffic impact of this option upon the A1 and concentrations of heritage assets within this area.	The range of views received is likely to reflect the wide range of considerations that may be impacted by an overall locational approach to new sources of supply. The need for a degree of flexibility in any approach is acknowledged, in order to reflect the relative lack of detailed knowledge of resource quantity/quality across the Plan area. It is also acknowledged that the existing distribution of sites will already, to some extent, represent a reasonable match between sources of supply and locations of demand, as industry is likely to seek to locate quarries as near as practicable to key markets to help minimise transport costs, which are particularly significant for aggregates as low value materials. Inevitably other factors, such as detailed environmental and amenity considerations, will

	Key Messages Q10: A range of alternative options were suggested in the responses, these are detailed in The Identification of Alternative Options and Progression to Preferred Options Paper' available to view on www.northyorks.gov.uk/mwevidence	need to be taken into account when specific site locations are being considered through allocations or planning applications.
Id03	General Comments: The suggestion in option 6 that Derbyshire CC may increase supply of sand and gravel into West Yorkshire is unlikely to occur. Key messages Q 11: Respondents views were mixed on which option is preferred. Both option 6 and 4 were most preferred as they were seen to provide the greatest flexibility in terms of reviews to take account of uncertainties in supply. Some support was given for option 6 based on the view that this provided the 'least worst' option. Preference was also given to a combination of options 1 and 3, taking into account other relevant factors in the calculation of supply, such as national infrastructure projects, any increase such as that proposed in option 3 must be based on local information and can be fully justified. Respondents who either didn't support any of the options or did not express a preference suggested that future sand and gravel provision should be calculated with a forecast of demand in mind and not just an average of the last 10 years sales data. The forecast should take account of other relevant local information such as housing requirements. One respondent deemed that any option which affected the marine environment should not be considered.	It is agreed that factors other than historic sales should be taken into account in deriving the scale of future provision to be made for sand and gravel and that any approach should consider external supply and demand factors where practicable. The range of specific views relevant to this issue are noted and have generally been reflected in discussion contained in the Local Aggregates Assessment for North Yorkshire, which will form a key part of the evidence base for the Plan. It is also agreed that there will be a need for on-going monitoring of sand and gravel provision and supply and that an element of flexibility in any approach could be appropriate in order to reflect the range of uncertainties that exist.
	Key Messages Q12: A range of alternative options were suggested in the responses, along with justification as to why they have or have not been taken forward, are detailed in 'The Identification of Alternative Options and Progression to Preferred Options Paper' available to view on www.northyorks.gov.uk/mwevidence	
ld04	General Comments:	The preference for distributing provision in line with the
	Concern about any action to limit exports to adjoining areas in the short	previous approach and in order to maintain existing supply

	to medium term. Option 3 suggests there is potential for an increase in supply of sand and gravel from East Midlands to west and south Yorkshire but this is unlikely to occur from Derbyshire. Extraction should only occur where there is adequate means of restoration identified.	patterns is noted. It is agreed that it may be appropriate to make provision across the whole of the Plan area if it is not practicable to make sufficient provision within either subdivision. This could help avoid an undue burden being placed on any particular distribution area in order to meet expected requirements.
	Key Messages Q13: The majority of respondents expressed a preference for the continuation of the existing northward and southward supply patterns areas based on Option 1. One respondent did not support any of the options put forward and instead would like to see provision made from across the whole of the Plan area.	
	Key Messages Q14: A range of alternative options were suggested in the responses, along with justification as to why they have or have not been taken forward, are detailed in 'The Identification of Alternative Options and Progression to Preferred Options Paper' available to view on www.northyorks.gov.uk/mwevidence	
Id05	Key messages Q15: The majority of respondents expressed a preference for a combination of the options put forward. 5 respondents considered a combination of Option 1 and 3 would provide the most appropriate Option whilst a further 2 respondents considered a combination of Option 2 and 3 would be the most appropriate.	The preference of the majority of consultees for a combination of Options 1 and 3 is noted. This approach (in relation to maintenance of a landbank) would also be more in line with other proposed policies relating to the provision of sand and gravel.
	Key Messages Q16: Two alternative were suggested in the responses, along with justification as to why they have or have not been taken forward, are detailed in 'The Identification of Alternative Options and Progression to Preferred Options Paper' available to view on www.northyorks.gov.uk/mwevidence	
Id06	Key messages Q17: Respondents views were mixed with Option 1 and a combination of Options being preferred. Of the combination of options which were put forward by respondents 4 favoured an approach based on Option 1 and Option 5, 1 respondent suggested an approach based	The preference of the majority of consultees to either Option 1 or a combination of Options 1 and 5 is noted. It is agreed that such an approach would be most in line with the BGS good practice guidance on minerals safeguarding

on Options 2 and 5 and 1 respondent preferred an approach based on Options 1 and 4.

3 respondents did not support an approach which included Option 3 as it is considered that safeguarding should not exclude mineral resources within environmentally important areas and that the matter of maintaining 'landbanks', as used in the justification, should be kept separate to the matter of 'safeguarding'.

One respondent considered that threshold used in Option 4 is incorrect and that prior extraction does not have to be in economically viable quantities. The material could be processed on site and used as part of the development, or moved off site for processing. The threshold proposed is only relevant if the site were to become a traditional mineral operation.

Key message Q18:

A range of alternative options were suggested in the responses, these are detailed in The Identification of Alternative Options and Progression to Preferred Options Paper' available to view on

www.northyorks.gov.uk/mwevidence

Key Messages Q19: Mixed views were received across the options presented. The majority of respondents favoured Option 2, one respondent expressed concerns about the impact this option may have on the assets and designations of the Southern Magnesian Limestone Ridge. Mixed views were received in relation to Option 3, with 5 respondents expressing support. However a number of respondents expressed concerns that an approach based on Option 3 may result in the requirement to import high quality resources for use as low grade products if there is insufficient secondary and recycled material available.

Key Messages Q20:

A range of alternative options were suggested in the responses, along with justification as to why they have or have not been taken forward, are detailed in the 'The Identification of Alternative Options and Progression to Preferred Options Paper' available to view on

(2011) and work undertaken on safeguarding by BGS on behalf of the Joint Plan authorities. It is not considered that a 500m safeguarding buffer for sand and gravel would be appropriate taking into account the working methods typically used in sand and gravel extraction and the comparatively lower amenity impacts that tend to arise compared with certain types of stone quarries.

Discussion on the identification of future requirements for crushed rock is contained in the Local Aggregates Assessment for the NY Sub-region. The range of responses to consultation at Issues and Options stage is noted, including the lack of any clear consensus on the way forward in relation to overall identification of future requirements. Consultation during preparation of the Local Aggregates Assessment 2015 update indicated that industry did not necessarily favour an approach based on a more objective forecasting of demand, as was advocated for sand and gravel, particularly taking into account the substantial reserves of crushed rock with planning permission. Accordingly in preparing the LAA a range of potential methods were looked at and the conclusion reached that an indicative level of 4mt per annum would be appropriate, representing a mid-point between the various

Id07

	www.northyorks.gov.uk/mwevidence	methods considered.
	Key messages Q21 Should include a policy allowing local building stone extraction if it is needed.	A number of consultation responses supported the identification of provision for Magnesian Limestone separate from other crushed rock and this issue was also considered in preparing the LAA. It is agreed that, taking into account specific circumstances relating to Magnesian Limestone, that it would be appropriate to make separate provision.
Id08	Key Messages Q22: Several respondents suggested approaches which involved a combination of the Options presented. 3 respondents suggested an approach based on a combination of Options 2 and 3 and 1 respondent suggested an approach based on combining Options 1, 2 and 4. Some respondents suggest that an approach based on option 3 would not be the most sustainable as there are some important operations with the AONBs and continuation of these may be the most appropriate to ensure continuation of supply. The MPA would need to consider what alternatives are available if operations in these areas were to cease. Key Messages Q23: A range of alternative options were suggested in the responses, along with justification as to why they have or have not been taken forward, are detailed in the 'The Identification of Alternative Options and Progression to Preferred Options Paper' available to view on www.northyorks.gov.uk/mwevidence	The support of the majority of consultees to the identification of a separate landbank of Magnesian Limestone is noted. In overall terms, a balance needs to be struck between the need to maintain an adequate landbank and the need to reflect the national policy approach which seeks to ensure that, so far as practicable, landbanks of aggregate are maintained outside NPs and AONBs. Whilst other policy in the Plan seeks to provide a degree of flexibility in relation to further working of crushed rock at existing quarries in the AONBs, in order to help sustain local economic benefits, it is not considered that, as a matter of policy, support should be provided for working in these areas solely for the purpose of maintaining an adequate landbank.
Id09	Key Messages Q24: in addition to the support given to Options 1 and 3 several combinations were suggested. 3 respondents expressed a preference for an approach based on Options 1 and 4, 1 respondents suggested an approach based on Options 1 and 3 and one respondent indicated a preference for and approach based on 3 and 4. Two respondents were opposed to Options 3 and 4 as these are not considered to be necessary or consistent with national policy.	Whilst the support indicated by some consultees for Option 3 is noted, it is considered that such an approach would be less consistent with national good practice guidance on minerals safeguarding (BGS 2011). The support for a 500m buffer zone is noted and such an approach would be in line with advice on safeguarding produced by BGS for the Joint Plan authorities.
	Key Message Q25: One alternative option was suggested in the responses this are detailed in 'The	

	Identification of Alternative Options and Progression to Preferred	
	Options Paper' available to view on	
	www.northyorks.gov.uk/mwevidence. The option suggested was not realistic	
	and so was discounted.	
ld10	Key messages Q26: The majority of respondents expressed support for option 1 as it is considered that this Option provides the greatest degree of certainty and conforms with national policy. Two respondents expressed support for either option 1 or option 2 identifying no preference between the two. One responded considered Option 2 provided greater flexibility for smaller scale sites, and one respondent preferred option 3 as it was considered this provided the greatest flexibility.	The support of the majority of respondents to the inclusion of site allocations where possible is noted and such an approach would be most consistent with national guidance. It is therefore considered that where practicable provision in the plan should be made through specific allocations, with use of preferred areas or areas of search as an alternative only if necessary.
	Key Message Q27: A range of alternative options were suggested in the responses, along with justification as to why they have or have not been taken forward, are detailed in 'The Identification of Alternative Options and Progression to Preferred Options Paper' available to view on www.northyorks.gov.uk/mwevidence	
	Key Message Q28: Supports specific allocations as opposed to areas of search which can lead to uncertainty.	
ld11	Key messages Q29: The majority of respondents expressed a preference for Option 1. Two respondents suggested following an approach which combined Option 1 and 2. One respondent raised concern about the interpretation of 'strategic': although the amount of sand required may be small it could still be considered strategically important.	Consultees and the SA generally favoured option 1 and this is more in line with the most recent national planning guidance, which indicates a priority for the identification of specific sites and preferred areas over areas of search. Whilst some sites for building sand extraction have been submitted by industry for consideration in response to calls for sites, it is not yet clear whether all additional
	Key messages Q30: A range of alternative options were suggested in the responses, along with justification as to why they have or have not been taken forward, are detailed in 'The Identification of Alternative Options and Progression	requirements for building sand can be met through site allocations, although for the purpose of this current preferred options consultation it is assumed that this is likely to be the case. Other policy in the Plan will support

	to Preferred Options Paper' available to view on www.northyorks.gov.uk/mwevidence	the principle of delivery of additional building sand resources within the City of York area.
ld12	Key Messages Q31: The majority of respondents expressed support for Option 1. Key Message Q32: One alternative option was suggested under ID12 in the responses, and another one relating to Magnesian Limestone was submitted under another option. These are detailed in 'The Identification of Alternative Options and Progression to Preferred Options Paper' available to view	The support of the majority of respondents for the identification of specific allocations where possible is noted. It is agreed that, if deliverable, such an approach would be more in line with national policy.
	on www.northyorks.gov.uk/mwevidence	
ld13	Key messages Q33: Mixed views were received with the majority of respondents preferring Option 3. Three respondents did not express any support for any of the options put forward. Instead these respondents considered that if the plan were updated regularly, as required by national guidance, there would not be a need for this policy. One respondent considered that each proposal should be determined on its own merits and that there should not be any presumption in favour of expansion. Respondent also suggested that appropriate extensions should be included in the plan. One respondent expressed a preference for option 2 as this would support the release of unallocated extensions to existing quarries where reserves are not necessary to maintain a landbank of reserves above the minimum requirement. Key Messages Q34 A range of alternative options were suggested in the responses, along with justification as to why they have or have not been taken forward, are detailed in 'The Identification of Alternative Options and Progression to Preferred Options Paper' available to view on www.northyorks.gov.uk/mwevidence Key Messages Q35: Those who responded to this question considered it appropriate for the MWJP to contain a policy relating to applications for aggregates working on unallocated sites.	A wide range of views were expressed in response to consultation on this issue and no clear consensus emerged. Whilst it is recognised that updating of the Plan, potentially including the bringing forward of more allocations where necessary, could suggest that there is no need for a policy relating to unallocated extensions, it is considered that including a policy would help ensure that the Plan contains an degree of on-going flexibility which could help ensure that proposals which are generally consistent with Plan objectives can be considered within a supportive policy context. This would generally be in line with the presumption in favour of sustainable development. It is also not considered practicable to identify and potentially allocate every suitable future extension in the Plan at the outset and such an approach could again lack a degree of flexibility.
ld14	Key messages Q36: Overall a combination of the two options was	The general support for the range of measures proposed is

preferred by respondents. Several respondents supported option 2 as this provides greater use of secondary aggregates.

Key messages Q37: A range of alternative options were suggested in the responses, along with justification as to why they have or have not been taken forward, are detailed in 'The Identification of Alternative Options and Progression to Preferred Options Paper' available to view on www.northyorks.gov.uk/mwevidence

Key messages Q38: One respondent identified the possibility that Ferrybridge Power station could close by 2023 without government direction on energy policy. Two respondents could not envisage any major changes in supply unless the regulations on quality of products and specifications change or technical innovations occur.

Key messages Q39: One responded considered a stable energy policy which generates investment for the existing power plants. One respondent offered no additional measures but expressed a lack of support for the reworking of previously disposed colliery spoil. **General:** The use of colliery spoil as a secondary aggregate is supported but the working of previously tipped material is not. One respondent expressed concern about the use of aggregates quarries as locations for the reception, processing and onward sale of aggregate, indicating that countryside locations, particularly Green Belt, would not be appropriate for this kind of activity.

acknowledged, as is the concern expressed about use of previously tipped material as a potential source of secondary aggregate. It is agreed that reworking of restored and landscaped features would not be appropriate, and that it will often be preferable to source secondary aggregates direct from the point of origin rather than sites where it is disposed of. However, in some cases it may be acceptable and in the interests of the sustainable use of materials to supply secondary materials from disposal sites provided that they are not taken from restored and landscaped areas. With regard to use of aggregates guarries for the reception, processing and onward sale of aggregate, it is considered that these can represent suitable locations. It is increasingly common for recycled materials to be blended with primary aggregates as part of a more sustainable overall mix of materials. which is sometimes needed to meet market specifications. Blending of recycled aggregate materials within a guarry is a form of activity very similar in nature to the types of activity already likely to be taking place and in many cases would be unlikely to add significantly to impacts on environment and amenity. Provided that any such activity is ancillary to the scale and nature of activity already taking place then is likely to be an acceptable form of development. It is further considered that, where it is ancillary to the main quarry development it is unlikely in many cases to represent inappropriate development in the Green Belt. However, the potential for increased traffic movements may be a particular consideration and any sites used for such purposes should be well located of the main road network so that additional impacts are not caused.

Key Messages Q40: Views were mixed in relation to which option would be preferred. There was concern about the potential working of Blubberhouses and the impact on the environmental designations. It

The very limited distribution of silica sand in the plan area means there are substantial limitations on the options available for future supply. Silica sand is a scarce

ld15

	was considered that further understanding of the national silica sand supply is needed in order to properly assess if the reopening of Blubberhouses is necessary, or achieved within the principles of sustainable development. Further comments included the need for the plan to acknowledge that minerals can only be worked where they occur. Key Messages Q41: One alternative was suggested which was site specific and not strategic and therefore not taken forward as an alternative option. This is available in 'The Identification of Alternative Options and Progression to Preferred Options Paper' available to view on www.northyorks.gov.uk/mwevidence	resource nationally and a positive approach to its future extraction is appropriate in principle, where constraints allow. However, in the case of those resources located in the Nidderdale AONB, there will be need to balance the potential benefits of development of the minerals resource with other important considerations including landscape and tourism/recreation. Proposals would need to demonstrate compliance with the major development test set out in national planning policy. Because of the proximity of the resource to internationally important nature conservation designations it is also likely that Appropriate Assessment under the Habitats Regulations would be needed. As these tests, which are fundamental to development of the resource, can only be meaningfully addressed via specific, detailed, proposals through a planning application, the suitability in principle cannot be established with any certainty at this stage.
ld16	Key Message Q42: Mixed views were received in relation to safeguarding of Silica Sand, especially resources with areas of environmental designations. Some respondents considered it necessary to include all areas of the resource included environmentally designated areas as safeguarding does not create a presumption that the resource will be worked. Some objection was received to Option 2 as this was thought to be in conflict with European Guidance and it only would protect the resource which is currently permitted to be worked. Key Message Q43: No alternative options were put forward	Current best practice advice suggests that sensitive areas such as environmental designations should not be excluded from safeguarding as the resource is being safeguarded for the long term. Silica sand is a nationally important, and relatively scarce, resource and it will be particularly important to ensure a robust approach towards its' safeguarding. For the same reason it is considered important to include a buffer zone around the safeguarded area in order to provide further protection to the resource from sterilisation, although it is recognised that, because of the isolated location and high level of constraints that apply to the resource in the Blubberhouses area the potential for sterilisation through other forms of development is relatively low
ld17	Key messages Q44: The majority of respondents expressed a preference toward Option 1 as it was considered this provided the greatest certainty. Two respondents suggested a combination of Options should be taken forward, one suggesting a combination of Option 2 and	It is acknowledged that any policy should provide clarity as to the circumstances where future development will be acceptable in principle and that it could be appropriate to take forward a combination of options. It is considered that

	3 and the other preferring a combination of Option 1 and 2. Key Message Q45: One alternative option was put forward. This is available in 'The Identification of Alternative Options and Progression to Preferred Options Paper' available to view on www.northyorks.gov.uk/mwevidence	the relationship between restoration and habitat connectivity is an issue which is best addressed in the development management policies in the plan as it may be relevant to other types of mineral besides clay.
ld18	Key Messages Q46: 2 respondents made representations against Q46 but no comments were made. Key Messages Q47: No alternative options were submitted in response to this question.	Although support was expressed for both options 1 and 2 no specific comments were made and therefore no clear view or consensus emerged from consultation on this issue.
ld19	Key Messages Q48: The majority of respondents expressed a preference for option 1. One respondent suggested an approach based on a combination of Options 1 and 4 as this was would allow maximum resources with the inclusion of a buffer and any additional resources unidentified on the resource map. Key Messages Q49: One comment was received in relation to this question, expressing an opinion that there should be a presumption against extraction in protected landscapes and international and national statutory protected sites. This was not considered to be a significantly different direction of approaches and therefore was not taken forward as an alternative option.	Option 1, which was supported by the majority of consultees, is also in line with good practice guidance on mineral safeguarding (BGS 2011). Support was also expressed for an option of not providing a buffer zone, and for not safeguarding clay in urban areas, National Parks and AONBs. It is considered that provision of a buffer zone would be in line with practice guidance and work undertaken on mineral safeguarding in North Yorkshire by BGS. It would also help provide maximum protection to the resource. Similarly it is considered that excluding certain areas would be less consistent with current practice guidance and the long term purpose of minerals safeguarding.
Id20	Key messages Q50: The majority of respondents expressed a preference for Option 2. It was considered that a better understanding of the likely demand for these materials is needed as there is currently a weakness in the evidence base. It was also considered that building stone should not just be reserved for the repair and restoration market and new build requirements should also be taken into account. One respondent considered that extraction of building stone should be done on a site by site basis as this acknowledges the need to source appropriate local building stone. Key Message Q51: A range of alternative options were suggested in	The Howardian Hills AONB has pointed out that the plan needs to ensure that building stone available in the National Park should be made available for work in the AONB as this is likely to be the closest match. Similarly English Heritage have said it is important to set a framework to support the delivery of matching stone needed for the repair of the areas heritage assets. It is considered that the preferred policy provides sufficient flexibility to maintain existing supplies and ensure their availability for the use in the repair of historic assets.

the responses, along with justification as to why they have or have not been taken forward, are detailed in 'The Identification of Alternative Options and Progression to Preferred Options Paper' available to view on www.northyorks.gov.uk/mwevidence

Key Message Q52: 2 respondents agreed with the criteria. However one respondent considered that the availability of stone at alternative sites should not be a consideration.

A number of consultees have raised concerns about the restriction of use in the policy to repair, however it is considered that the extraction of building stone for unlimited use outside of the plan area will conflict with National Park purposes and could limit the availability of future resources for the repair of historic assets.

Id21 Key Messages Q53: Views received from respondents in relation to the use of building stone were mixed. A number of respondents suggested approaches based on a combination of the Options presented but no consensus view, about which combination would be most appropriate, could be drawn. The combinations which were suggested included combinations of Option 1 and 2, Options 1 and 4, Option 3 and 4, and

Options 2 and 4.

One respondent (Mineral Product Association) considered that Options 1 and 2 would be unworkable as the level of investment required to develop a site would mean it is impossible to limit sales to a small geographical area. English Heritage considered that there are two separate issues relating to building stone that should be considered. Firstly, what approach should be taken to opening up, or extending building stone guarries where stone is extracted for sale on the open market. Secondly, what approach should be taken to applications which propose the re-opening of former quarries in order to provide a source of building stone for a clearly defined need for repair or restoration of a particular building or structure. Depending on which issue is being addressed a different policy approach may be appropriate. It was considered that building stone applications for sale on the open market should be provided from across the whole joint plan area, excluding the NP and ANOBs. For application involving the opening of new and former quarries for the purpose of repair or restoration to a particular structure it was considered that a criteria based policy would be appropriate. The criteria identified included: if the application can demonstrate the quarry is the original source or it provides a directly

The narrowest majority of respondents considered a combination of the proposed options as being the most suitable. On one hand statutory consultees such as RSPB and EH are concerned that building stone is a finite resources and should be limited in its use while on the other hand a number of operators have raised concerns about the viability of quarries if they are restricted in terms of areas they can sell to. The preferred option is considered to comply with the approach set out in paragraph 142 which says that as minerals are a finite resource it is important to make best use of them to secure their long-term conservation. The preferred options policy has been drafted in order to be sufficiently flexible for the industry but also to ensure levels of extraction are commensurate with the requirements of the plan area. The preferred option policy also responds to concerns from the Howardian Hills AONB that stone from the National Park should be made available to this area as the character of the building stone is the same.

_		
	equivalent product which is no longer available from the original source, and the scale of extraction is commensurate with the expected requirements of the development for which it is proposed to be used.	
	Key Messages Q54 A range of alternative options were suggested in the responses, these are detailed in The Identification of Alternative Options and Progression to Preferred Options Paper' available to view on www.northyorks.gov.uk/mwevidence	
	The Mineral Products Association stated in their response that sale of building stone for use on historic sites is only 10%, so the greater proportion is used for new build; this should be explained when progressing this policy to the Preferred Option stage.	
ld22	Key Messages Q55: The majority of respondents identified a preference for a combination of Options. Three respondents expressed a preference for Option 3 combined with Option 4. One respondent suggested a combination of Option 2 and 3, one respondent suggested a combination of Options 1 and 3 and one respondent suggested a combination of Options 1, 3 and 4.	There was a general consensus from consultees that building stone resources should be safeguarded with different views on whether this should apply to existing or all sources. The MPA state that all sources should be safeguarded due to the cost implications involved in searching for new building stone.
	Key Messages Q56: The one respondent to this question suggested the MWJP adopt an approach which requires applicants proposing development which could affect former building stone quarries to either demonstrate that the stone is no longer viable or not likely to be needed in the foreseeable future, or in cases where there is likely to be a need for that stone, extract it prior to development. This approach is more relevant to ID70 – Developments proposed within Mineral Safeguarding Areas in the Development Management section and so is considered as an alternative there.	
	Key Messages Q57: No Comments were received	
	Key Messages Q58: Respondents considered a consistent approach	

	across the whole plan area is appropriate.	
ld23	Key messages Q59: The Majority of respondents expressed a preference for Option 1. However some respondents considered that Option 1 should not be considered as gas exploration and production has been taking place in the National Park for nearly 50 years. Those respondents who expressed a preference for Option 2 considered that with appropriate location, mitigation and design, development could take place with the National Park and AONBs. There was some concern that an approach which directed developments away from these areas would result in large unnecessary developments occurring outside these areas causing greater environmental impacts. One respondent suggested an approach based on a combination of Options 2 and 3. Some respondents considered that the setting and townscape of the City of York should not take precedence over the setting of other historic towns and other historic towns and villages, and clarification is need on this. Several respondents did not express support for any of the options as they were considered to be contrary to National Policy. Key Message Q60 A range of alternative options were suggested in the responses, along with justification as to why they have or have not been taken forward, are detailed in 'The Identification of Alternative Options and Progression to Preferred Options Paper' available to view on www.northyorks.gov.uk/mwevidence	A number of respondents suggested that no fracking should be supported within the entire plan area not just the AONBs and National Park. In light of the amendments to the Infrastructure Bill it is considered that the only option is to draft a policy which is not supportive of proposals for fracking in the national parks, AONBS, SACs, SPAs and SSSIs but in relation to National Parks and AONBs is still supportive of proposals for conventional oil and gas exploitation where the Major Development Test is met. Some concern has also been raised that the reference to the requirement for particularly high standards of design near to designated areas and the City of York undermines the requirement to seek good quality design across the plan area. It is agreed that clear policy wording would be required in order to ensure that appropriate protection is also provided to other parts of the Plan area, including areas outside NPs and AONBs.
ld24	Key messages Q61: The Majority of respondents expressed a preference for Option 1. Some respondents considered that the policy wording could be strengthened as the use of 'support' and 'encourage' being considered as weak. Option 2 provides flexibility to developers to identify sites for new infrastructure. It was considered that an approach seeking coordination could be restrictive and could only be achieved where realistic and commercially viable. One respondent who did not express a preference for either option suggested the Plan should remain flexible in order to take account of	The preferred option of the majority of respondents was option 1, which supported a co-ordinated approach to gas extraction and processing. Option 1 was also considered to have more positive effects in terms of the Sustainability Appraisal. It is difficult to separate out this requirement from the overall approach to gas extraction and processing and therefore it is considered that the criteria of this is incorporate into id 26 to avoid duplication. The wording of

any potential new PEDL being granted.

Key messages Q62: A range of alternative options were suggested in the responses, these are detailed 'The Identification of Alternative Options and Progression to Preferred Options Paper' available to view on www.northyorks.gov.uk/mwevidence There were no realistic alternatives which could be taken forward as policy options but points were raised to be considered during the progression to Preferred Options. It was considered by one respondent that the words 'support' and 'encourage' were too weak and stranger terms should be used. Flexibility should be built into the policy to allow for any new licencing areas which come forward and also the expansion of the gas extraction business. The term hydrocarbon should be used instead of gas.

this preferred policy has been changed to include the words "where practical" as a means to provide more flexibility on the use of shared facilities. The wording has also be changed from "oil and gas" to "hydrocarbons" in response to the comments received. The wording has also been strengthened from "support" and "encourage" to "should be adopted".

Id25 **General:** One respondent considered this id box to contradict Option 1 of id23 and expressed no further views.

Key Messages Q63: Opinion was broadly mixed regarding the suitability of the Option presented. One respondent highlighted that the landscape and visual intrusion impacts of exploration and appraisal are temporary and reversible.

Key Messages Q64: A range of alternative options were suggested in the responses, along with justification as to why they have or have not been taken forward, are detailed in 'The Identification of Alternative Options and Progression to Preferred Options Paper' available to view on www.northyorks.gov.uk/mwevidence

Key Messages Q65: A wide range of views regarding possible additional criteria that could be included were received but the existing option already included minimising impact on environment, amenity and transport.

The views of many respondents were that fracking should not be supported at all. Although the Government has set out its intention to ban fracking in National Parks, AONB's and on SSSIs they remain clear that fracking in other areas remains a priority. If the Joint Minerals and Waste Plan included a policy which banned fracking across the plan area it would be considered contrary to National Policy Guidance. The preferred option policy is considered to set robust criteria against which proposals will be considered. Although this policy does not ban fracking it will ensure that a robust assessment is undertaken to address the fears that are associated with the process of fracking.

One of the comments raised which opposed the proposed option was that proposals for exploration and appraisal were temporary and therefore had limited impact on the landscape. Although many proposals of a temporary nature may not have adverse impacts each case will need to be assessed on its individual merits. The preferred option policy is intended to support proposals where they do not cause harm.

One suggestion from respondents was that the term hydrocarbons should be used instead of gas and this has been carried forward in the drafting of the preferred options policies. A number of alternatives were suggested one of which was that conventional and unconventional gas should be treated separately in terms of policy. Although the process for the appraisal and extraction of unconventional hydrocarbon development is different from that of conventional hydrocarbons the criteria against which applications will be assessed are the same. For this reason it was not considered appropriate to set different policies for conventional and unconventional hydrocarbons. ld26 **Key Messages Q66:** Several respondents suggested specific wording Some respondents felt that the wording which requires which should be incorporated into the policy if policy 2 were to be taken particularly high standards of design within or in close proximity to the National Park, AONBs or the setting of forward, including replacement of 'minimise' with 'mitigate' and removal of the phrase 'or in close proximity to...' (Referring to the National Park York essentially waters down the standards expected or AONBs). It was considered that the requirement for 'particular high elsewhere in the plan area. This issue is now addressed in standards' (Option 1) should be applied consistently across the whole the policy for the overall spatial options for hydrocarbons Plan area. It was also considered that the Plan should be flexible to but now refers to the "special care" which needs to be allow schemes with the least environmental effects to be taken forward. taken where proposals are in close proximity to these Several respondents disagreed with the presumption in favour of areas. More explicit reference is now also given in the development, oil and gas is not considered to be 'sustainable'. policy on the standards expected across the plan area. **Key Messages Q67:** A range of alternative options were suggested in In order to address concerns about the terminology of the the responses, these are detailed in The Identification of Alternative options the preferred options policy now refers to Options and Progression to Preferred Options Paper' available to view "hydrocarbons". on www.northyorks.gov.uk/mwevidence, Along with justification as to why they have or have not been taken forward. No realistic alternative options have been put forward to be considered but some points were raised which need to be considered during the progression to Preferred Options. The term 'hydrocarbons' instead of gas, the word 'minimise' in the policy should be replaced with 'mitigate' and consideration should be

	given to the issue of coal mining legacy when developers are considering processing and production of gas.	
ld27	Key Messages Q68: Limited comments were received in relation Q68. However, three respondents did express support for CCM. One respondent considered that the Plan should remain flexible to take account of new licences which may be granted. Key Message Q69: Two alternative comments were put forward; one suggested banning gas extraction and the other suggested supporting	As set out in the responses to comments on other hydrocarbon options the government has made it clear that Minerals Planning Authorities should support proposals in principle for hydraulic fracking where they are outside of designated areas. Any policies which are contrary to this approach would not be considered sound.
	development on greenfield sites. Banning gas extraction cannot be taken forward as it is against Government policy; the second suggestion can be taken forward and has been worked up into an alternative policy and is detailed The Identification of Alternative Options and Progression to Preferred Options Paper' available to view on www.northyorks.gov.uk/mwevidence , . A point which was raised for consideration was using the term 'hydrocarbon' instead of 'gas'.	In response to the comments made the preferred options policies refer to hydrocarbons rather than oil and gas.
ld28	General Comments against id 28: Concerned about fracking and the risks associated with developments, including water contamination, impact on the environment and the impact on climate change (20)	Many of the respondents expressed concerns about fracking and the associated risks. Although the Government has recently set out its intention to ban fracking in designated areas through the Infrastructure Bill,
	Key messages Q70: Mixed views were received in relation to which option is preferred. 14 respondents suggested an approach based on a combination of Option 1 and Option 3. However, several respondents considered that Option 3 could be strengthened by including greater restrictions. A number of respondents expressed opposition to all forms of unconventional gas developments and concerns about the potential risks associated with fracking whilst several respondents considered that	the exploitation of unconventional hydrocarbon resources remains a priority for the government. The National Planning Guidance states that Local Plans should take account of Government energy policy, which makes it clear that energy supplies should come from a variety of sources and therefore it a plan which does not support fracking would be contrary to national policy.
	CCS should be addressed separately. One respondent considered a criteria based policy based on option 1 would be most appropriate. One respondent considered that Option 2 contradicts itself in relation to CBM. One respondent considered that each method should be considered under a separate policy. A number of respondents considered the plan should take a precautionary approach to these forms of development.	However the concerns of respondents in relation to the associated risks of fracking have now been set out in the preferred option policies. Further information has also been set out in the preferred policies supporting text which explains the role of the other regulatory regimes which will

Key Messages Q71: A range of alternative options were suggested in the responses, along with justification as to why they have or have not been taken forward, are detailed in 'The Identification of Alternative Options and Progression to Preferred Options Paper' available to view on www.northyorks.gov.uk/mwevidence

be involved in any proposals for fracking. Although there were a range of responses received it is hoped that the preferred options policy addresses most if not all of these comments.

Key Messages Q72: Three respondents disagreed with the approach. Two of those disagreed on the grounds that paragraph 143 of the NPPF requires MPAs to define mineral safeguarding areas and adopt appropriate policies in order that known locations of minerals are not needlessly sterilised. Work undertaken by BGS for NYCC and the NYMNPA on minerals safeguarding states that hydrocarbons have not been considered as locations for surface infrastructure are considered to be flexible so the resources are not susceptible to the risks proposed by sterilisation by other non-mineral development. Both respondents considered this to be wrong and that siting of surface infrastructure cannot always be flexible given planning and environmental constraints.

The limited knowledge available of the distribution of potential underground resources of hydrocarbons suggests that it is unlikely to be practicable to safeguard them. The potential to use directional drilling and the small surface area requirements of well sites, also helps provide a degree of flexibility in the locating of surface infrastructure, although it is acknowledged that other factors may constrain the locational flexibility for surface well sites. Taking these factors into account, including advice to the planning authorities in the report of mineral safeguarding by BGS, it is not considered necessary to safeguard hydrocarbons in the Joint Plan area. It is however agreed that it would be appropriate to safeguard important surface processing infrastructure locations for gas and this is addressed elsewhere in the Joint Plan.

Key Messages Q73: Only one response was entered under Q73. This suggested that the safeguarding of other minerals should not hinder oil and gas development. An alternative was also suggested under Q72 whereby the surface infrastructure for oil and gas developments should be safeguarded, this is considered under ID38 – Safeguarding of deep mineral resources.

ld29

Key Messages Q74: Mixed views were received in relation to the ongoing extraction of fossil fuels, some comments expressing a preference for limited extraction and conversely some support for on-going extraction should be encouraged. It was considered that the plan should recognise the uncertainty over the future of Kellingley Colliery and provide sufficient flexibility to reflect this.

Key Messages Q75: A range of alternative options were suggested in

Whilst it is recognised that some organisations and individuals have concerns about the principle of fossil fuel extraction national planning policy does not support a position where all further working of such minerals is resisted. It is also recognised that coal mining supports significant numbers of jobs and makes a substantial contribution to the local and wider economy. Since undertaking consultation at Issues and Options

	the responses, along with justification as to why they have or have not been taken forward, are detailed in 'The Identification of Alternative Options and Progression to Preferred Options Paper' available to view on www.northyorks.gov.uk/mwevidence General Comments: Four respondents considered that secondary aggregates should be provided from source and not extracted from existing tip sites.	stage the intended closure of Kellingley Colliery at the end of 2015 has been announced. At the date of intended closure it is anticipated that substantial reserves will remain within the existing permitted area. This changed position is likely to impact on the proposed policy approach.
Id30	Key Messages Q76: The majority of respondents did not express support for open cast mining. One respondent did not support either of the options put forward as it was considered the environmental impacts of shallow coal working will depend on the location of proposals. Support was also expressed for Option 2 as it would allow flexibility for both prior extraction (to avoid sterilisation) and stand-alone working of shallow coal. One consultee suggested that flexibility is desirable because of the expected cessation of underground mining of coal in the area. Key Messages Q77: No realistic alternative options were put forward.	It is acknowledged that working of shallow coal can give rise to significant impacts on the environment and amenity, as well as bringing benefits in terms of contributing to the economy and employment. Environment and amenity impacts in particular will be determined by the scale and location of any development. Although there is no recent history of working of shallow coal in the Plan area, and no expectation of future development, it is nevertheless considered important to include a policy in the Plan to help take decisions on any proposals that may come forward and to provide an element of flexibility, particularly taking into account current uncertainty about the future of underground coal mining in the area.
ld31	Key Messages Q78: The Coal Authority considered Option 3 to be unsound and would not be consistent with the NPPF. Mixed views in relation to the inclusion of a buffer were received. One respondent considered it appropriate to extend the presumption against extraction in protected landscapes to include international and nationally protects sites. Key Message Q79: No realistic alternative options were put forward. Key Message Q80: No comments received.	It is acknowledged that excluding certain areas, such as environmental designations and urban areas, from safeguarding would not be consistent with good practice guidance on minerals safeguarding (BGS 2011). Whilst mixed views on buffer zones were received, a 250m buffer zone was recommended in evidence work for minerals safeguarding undertaken for NYCC and NYMNPA by BGS in 2011, which included consultation with the minerals industry and certain other stakeholders.
ld32	Key Messages Q81: The Coal Authority recommends only safeguarding areas under licence in combination with Option 5 which seeks to apply a buffer zone.	Whilst a range of options were put forward, it is considered that significant weight should be given to the views of the Coal Authority, who support a combination of Options 4

	Key Messages Q82: A range of alternative options were suggested in the responses, these are detailed The Identification of Alternative Options and Progression to Preferred Options Paper' available to view on www.northyorks.gov.uk/mwevidence No realistic alternative options were put forward. Key Messages Q83: One comment was received, in relation to this question, which suggested that the plan must be able to demonstrate the need to support the application of a buffer.	and 5. It is acknowledged that justification will be required if a buffer zone is to be included in relation to the safeguarding of an underground resource. In this particular case, deep mining of coal can lead to surface subsidence which extends outward beyond the extent of the area actually undermined. Any safeguarding of the resource form the sterilising effects of sensitive surface development should therefore have regard to this issue.
ld33	Key Messages Q84: Option 1 was considered by 7 respondents to be unacceptable on the basis of environmental and amenity impacts. UK Coal indicated that without adequate disposal capacity the remaining future of the Colliery is in doubt. One respondent considered that operators should have to provide clear evidence of the short, medium and long term disposal options. Key Messages Q85: A range of alternative options were suggested in the responses, these are detailed in the Identification of Alternative Options and Progression to Preferred Options Paper' available to view on www.northyorks.gov.uk/mwevidence General Comments: The Plan should set targets to incentivise the use of secondary aggregates rather than developing a strategy which supports the reworking of previously tipped material.	Significant concern was expressed by some respondents about environmental and amenity impacts associated with continued utilisation of the Womersley spoil disposal site. At the time of drafting preferred options a planning application for a relatively small increase in capacity is under consideration. If permitted this scheme would provide sufficient capacity for the expected remaining life of Kellingley Colliery. It is expected that this application will be determined before the Plan is finalised and any decision will need to have regard to impacts of the development, on environment and amenity. It is acknowledged that a wide range of considerations including accessibility would be important in determining the acceptability of any new locations for spoil disposal. It is also acknowledged that the Plan should encourage the greater use of secondary aggregates and that re-working previously tipped spoil material may not be a sustainable way of facilitating this. This issue is addressed more specifically in policy relating to Supply of Alternatives to Land Won Primary Aggregate.
ld34	Key Messages Q86: Option 2 received greatest support, as it was considered that providing several sources of supply would mitigate risk to supply. Option 2 was considered to be the only option consistent with national policy. Option 4 was considered to be unworkable as Boulby would require new infrastructure in the longer term to continue working.	The support for Option 2 is noted. Whilst this option may perform well in relation to national policy concerning the supply of minerals and the provision of support for the economy, it could potentially lead to the most significant adverse impacts on the environment if it resulted in increased development in the National Park. The limited

	Key Messages Q87: A range of alternative options were suggested in the responses, along with justification as to why they have or have not been taken forward, are detailed in the 'The Identification of Alternative Options and Progression to Preferred Options Paper' available to view A point which was put forward under the alternative options was that where potash extraction is being proposed consideration should be given to the impact the development may have on designations and an Appropriate Assessment under the HRA should be undertaken before an application is granted.	scope for provision of surface infrastructure outside the National park area is also noted. National policy indicates that it is not appropriate to identify site allocations in NPs so it is considered that any policy in the Plan should be criteria based. Taking into account the potential for development proposals in the NP area it is agreed that reference in policy to the major development test would be appropriate.
	General Comments: The Plan must recognise the long term social and economic benefits that can arise from mineral extraction and that importance of the Potash resource to the UK. It is considered that the rationale for not allocating land for the extraction of potash within the plan is inconsistent with the requirement of the NPPF to ensure that there is an adequate and steady supply.	
ld35	Key Messages Q88: Option 2 received the greatest support. One respondent considered that neither Option were satisfactory as they are predicated on the assumption that subsidence will occur and one respondent considered that Option 1 does not comply with paragraph 143 of the NPPF. Key Messages Q89: No alternative options were put forward	The majority support for Option 2 is noted. It is acknowledged that the potential for subsidence damage as a result of the underground working of potash and polyhalite is low, and the likelihood of major or sensitive surface development proposals, potentially vulnerable to subsidence effects, coming forward are relatively low taking into account the highly constrained nature of much of the area. However, potash and polyhalite is a scarce
		resource and the deposits in the Plan area are of strategic significance. It is therefore considered appropriate to ensure a degree of safeguarding.
ld36	Key Messages Q90: Only very limited views were received in relation to which option respondents preferred and no additional comments were received.	It is agreed that provision of support for the economic benefits of minerals and waste development and the sustainable use of materials should be included in the Plan. This is likely to be relevant to a range of policy areas
	Key Messages Q91: One comment was received which considered the Plan should support employment opportunities at power stations, sustainable growth and the use of by-products. The continued supply of	addressed in the Plan.

	gypsum from power stations is covered by proposed Option 3 and so does not provide an added alternative option.	
ld37	Key Messages Q92: The majority of respondents preferred options 1, no specific comments were received.	No specific comments were received. The majority support for Option 1 is noted
	Key Messages Q93: No comments were received.	
ld38	Key Messages Q94: Option 1 was considered most appropriate. It was raised that a key issue would be where potential conflict arises between the extraction of two types of mineral, greater weight should be given to the mineral which is scarcest and most economically significant. The purpose of the buffer zone is unclear.	There is a need to ensure a reasonable balance between protecting important resources whilst not unnecessarily preventing extraction of other minerals that may exist in close proximity. It is considered that the main potential for conflict that could arise is between potash/polyhalite resources and gas. Active extraction of both minerals
	Key Messages Q95: Two alternative options were put forward included in the responses to Question 94 but only one is considered realistic in terms of this option and so can to be taken forward, the alternative option has been summarised and is detailed in the Identification of Alternative Options and Progression to Preferred Options Paper' available to view on www.northyorks.gov.uk/mwevidence	takes place in the Plan area and there are current proposals for further development of both resources within the Joint Plan area. The purpose of a buffer zone would be to help maintain an appropriate standoff between two potentially conflicting forms of underground development to help ensure that one is not adversely impacted by another.
	Key Messages Q96: Implementing exclusion zones would imply a presumption in favour of potash extraction over oil and gas. Whilst not against fracking exclusion zones from existing development such as mines the distance imposed must be based on science.	
ld39	Key Messages Q97: The Plan should not support the extraction of vein minerals due to the overlap with such minerals and sensitive locations. Key Messages Q98: One suggestion was put forward which can be	It is acknowledged that development of vein mineral resources could impact on important assets and designations and could, potentially require Appropriate Assessment under the Habitats Regulations. It is
	found in the The Identification of Alternative Options and Progression to Preferred Options Pap	considered that these matters could be addressed through appropriate caveats/criteria in any preferred policy approach.
ld40	Key Messages Q99: Durham CC intend to safeguard all known	The support of the majority of consultees to a policy

	fluorspar vein minerals and undertake further work on vein minerals to prepare a DM Policy on vein minerals.	approach which does safeguard vein minerals is noted.
	Key Messages Q100: no alternative options were put forward.	
ld41	Key Messages Q101: Option 1 is preferred as it helps reduce transport distances. There is some concern that using existing quarries to supply additional material would distort local markets and lead to conflicts with local communities regarding traffic routing. Limited support for option 2 was received. One respondent highlighted the potential biodiversity benefits of borrow pits, especially as a result of restoration to ponds. Key Messages Q102: One alternative option was suggested which was to discourage migrating quarries, this is not an option as such but should	The support of the majority of respondents for Option 1 is noted and it is agreed that reliance on existing quarries could in some circumstances have impacts on local markets and impacts from traffic movements. Any tendency for borrow pits to become established as longer term quarries could be addressed by inclusion of suitable criteria in policy and through the development management process. Restoration and afteruse policy is addressed elsewhere in the Plan, including provision of
	be taken into consideration when progressing this policy to Preferred Options.	support for biodiversity restoration in appropriate circumstances.
ld42	 Key Messages Q103:	The high level of support amongst some stakeholders for Option 2 is noted, as is the support from some stakeholders for the greater flexibility offered by Option 3. It is agreed that any approach should seek to move the area closer to a zero waste economy, in accordance with the vision and objectives for the Plan, but a degree of flexibility will need to be retained in order to ensure than an appropriate mix of facilities can be provided. It is also recognised that implementation of the waste hierarchy is an obligation which falls on the producers of waste and which needs to be addressed in strategic plans for waste but should not be addressed through development management policy. This distinction will need to be reflected in the wording of any waste hierarchy policy included in the Plan. It is agreed that the Plan should support the use of heat where EfW takes place as this helps maximise the benefits of energy recovery. It is not accepted that there should be a presumption against EfW as national policy and strategy acknowledges that this can

- EfW facilities should use the heat generated
- Landfilling of inert/processed C&D waste and restoration cannot be totally eliminated
- Focus upon prevention, preparation for re-use and recycling
- None of the options presented at I&O stage are supported as they are not supported by legislation or policy as they place the onus of delivering the waste hierarchy on the developer and not within the Plan.

Key Messages Q104:

A range of alternative options were suggested in the responses, along with justification as to why they have or have not been taken forward, are detailed in 'The Identification of Alternative Options and Progression to Preferred Options Paper' available to view on www.northyorks.gov.uk/mwevidence

form part of an appropriate mix of methods of waste management and can help move residual waste management up the hierarchy, although it is agreed that further large scale capacity should be linked to the delivery of useable heat to help ensure the maximum efficiency of the process. Similarly, whilst it is agreed that the Plan should contain policy to discourage the landfilling of biodegradeable waste, it is not considered appropriate to include a presumption against as this may lack necessary flexibility to deal with waste management needs for waste which cannot be dealt with by other means.

ld43 **Key Messages Q105**:

Option 1:

- Greatest possible advantage in terms of reducing transport of waste
- Accepts that specialist waste, and other streams, may be met outside Plan area

Option 2:

- Minimise imports of waste
- Export waste to neighbouring areas, develop an option that provides for this
- Provide recycling and recovery facilities throughout the Plan area
- Self-sufficiency may not always result in the most sustainable waste management

Option 3:

- Co-ordinate waste management with neighbouring authorities to minimise cost
- Need should be proved when approving a waste facility *Option 1+3:*
- Supports proximity principle and net self-sufficiency

The support of the majority of consultees to Option 2 is noted. It is considered that any policy approach should be consistent with the national policy objective of dealing with waste near to where it arises and therefore should reflect a net self-sufficiency approach as far as practicable. However, it is acknowledged that commercial considerations will continue to play a significant role in determining where waste is actually managed and that cross boundary movements (both imports and exports) will continue to occur. Any policy approach will therefore need to incorporate a degree of flexibility to accommodate this. It is not considered reasonable to require need to be proven in most cases, provided proposals are consistent with any strategic approach incorporated in the Plan. Such an approach would be in line with national policy. The approach for individual waste streams is addressed under separate policy topic areas.

- Greater consideration of C&I waste management
- The market ultimately determines the commercial case for new infrastructure

Option 2+3:

 Waste needs to be exported out of the Yorkshire Dales National Park

General Comments on Options:

- Potential over-provision of incineration capacity
- Opposes AWRP
- Allow landfill and land restoration to meet sustainability objectives
- Clarify the amount of waste imported/exported from the Plan area

Key Messages Q106:

A range of alternative options were suggested in the responses, along with justification as to why they have or have not been taken forward, are detailed in the 'The Identification of Alternative Options and Progression to Preferred Options Paper' available to view on www.northyorks.gov.uk/mwevidence

Key Messages Q106:

No responses received

ld44 Key Messages Q108:

Option 1:

- The targeted approach provides greater certainty
- Development at Harewood Whin should take account of green belt policies and commitments made by the LPA to cease operations and reinstate the site by 2017
- Clarify which bodies will contribute towards costs of implementing strategic waste facilities

Option 2:

- HBC only supports Option 2 if AWRP is developed
- Flexibility in delivering infrastructure

The preference of the majority of respondents for the flexibility provided in Option 2 is noted. However, it is also acknowledged that the more specific guidance provided through option 1 may also be beneficial. The support of some respondents for a combination of the two option sis also noted. It is agreed that any further development at the Harewood Whin site would need to take account of Green Belt designation. Clarification of which bodies will contribute to the costs of implementing strategic waste facilities is not considered appropriate as it is not directly relevant to development of the Plan. The overall locational approach to provision of waste management capacity and

- Option 2 is too vague and needs to be extended, based upon a modular localised approach
- Support facilities which manage waste locally
- Is supported as provides greater flexibility but do not agree with the current wording or the approach to the waste hierarchy.
- Current policy wording is too vague and inadequate *Options 1+2:*
- Extensions to landfill sites is preferred over a new waste incinerator
- · Waste transfer capacity is required

General comments on the Options:

- Present alternative options to AWRP if it does not proceed
- Given the rural nature of the area a combination of the options may be appropriate.

Key Messages Q109:

A range of alternative options were suggested in the responses, along with justification as to why they have or have not been taken forward, are detailed in the 'The Identification of Alternative Options and Progression to Preferred Options Paper' available to view on www.northyorks.gov.uk/mwevidence

Many Consultees suggested having a 'Plan b' in case AWRP did not go ahead. However, development of the AWRP facility has now commenced so this approach has been discounted. Any realistic alternatives are summarised and worked up below:

the movement of waste up the hierarchy are addressed in other policy areas in the Plan.

ld45 Key Messages Q110)

Option 1:

 Option 1 adheres to proximity principle and prevents the importation of waste

Option 2:

• Option 2 provides the most flexible approach

The lack of a clear preference from respondents is noted. Since completion of Issues and Options consultation a decision to proceed with the AWRP development has been taken and the Plan cannot influence this matter. It is agreed that planned capacity for C&I waste should take into account expected future increases in recycling and recovery rates. It is agreed that there should not be a specific requirement placed on developers to demonstrate

	 Option 2 would reduce overall waste transportation miles as authority boundaries would not override managing waste at the nearest appropriate installation Importation of waste allows management through the most sustainable approach Options 1+2: Provides the most flexible approach General Comments on the Options: Too great a reliance upon the delivery of AWRP Evidence of C&I capacity requirements and scenarios are unduly complex Future capacity requirements of C&I should plan for as much recycling and recovery as possible Should not place requirement on developers to demonstrate waste cannot be dealt with further up the waste hierarchy Neither option supported due to management of C&I waste at AWRP and the importation of waste from outside the Plan area Hazardous C&I waste management at AWRP is in conflict with the Sustainability Appraisal objectives Key Messages Q111) A range of alternative options were suggested in the responses, along with justification as to why they have or have not been taken forward, are detailed in the 'The Identification of Alternative Options and Progression to Preferred Options Paper' available to view on www.northyorks.gov.uk/mwevidence 	that waste cannot be dealt with further up the hierarchy. It will not be possible for the Plan to prevent importation of C&I waste, even if further provision for C&I capacity is not made in the Plan, as the market will influence the extent to which this happens.
Id46	Key Messages Q112) Option 1: This Option is more positive in terms of waste transportation miles Option 2: Has the potential to increase the negative effects of transporting	The support of respondents for Option 1 or a combination of Options 1 and 2 is noted. It is agreed that policies in the Plan should provide support for moving waste further up the hierarchy. This is addressed in specific policy dealing with this topic.

waste through imports

Options 1+2:

• Supports managing this waste stream further up the waste hierarchy

General comments on the Options:

- Support solutions which maximise CD&E waste minimisation and recovery
- Greater encouragement of CD&E waste recovery schemes in quarries would result in improved restoration and help meet the Plans objectives
- No preference expresses as both are positive in allowing restoration
 of quarry voids with inert waste dedicated for that need rather than
 relying upon national capacity for landfill space. Any assistance the
 MPAs can give to encourage recovery schemes in quarries would be
 appreciated and these contribute to improved restoration and meet
 plan objectives.

Key Messages Q113)

No specific comments were submitted against this question, but a comment was submitted against id51 which is applicable to this section, that suggested Developing an alternative option for hazardous waste which would be restrictive in relation to provision of any new facilities.

ld47 Key Messages Q114)

Option 1:

- Supports managing waste close to where it arises reducing waste transport miles
- AD facilities should be excluded from using food crops as this may lead to reduced food production capacity

Option 1+2:

- AD facilities can accept local food waste and residual waste can be applied to farmland
- Supports the development of AD facilities

It is agreed that it would be necessary to ensure that amenity and ground and surface water is adequately protected from impacts from development. This is addressed in other policy areas in the Plan. The preference for excluding food crops from AD is noted but is outside the direct control of the Plan, which is concerned with management of waste.

	 General comments on the Options: Key concern, ensuring no detrimental impact upon amenity and no pollution of water 	
	Key Messages Q115) Alternative options were suggested in the responses these are detailed in the 'The Identification of Alternative Options and Progression to Preferred Options Paper' available to view on www.northyorks.gov.uk/mwevidence	
ld48	Key Messages Q116)	The preference of respondents for Option 1 is noted.
	 Option 1: Manage waste outside the Plan area Option 2: No specific comments about option 2 were raised. Key Messages Q117) Only one alternative was put forward which was to not allow fracking as it might produce LLR waste. This was not considered a reasonable alternative and so was discounted and not taken forward. 	
Id49	 Key Messages Q118) Option 2: Additional capacity of WWTW likely to be sought from expansion of existing sites Flexibility in the policy is required for new sites if needed, including innovative forms of treatment Option 1+2: New development will lead to higher levels of sewage sludge New sites in appropriate locations are acceptable in principle 	It is agreed that it is likely to be appropriate to incorporate some flexibility in policy to allow the development of capacity at new sites where necessary. The potential for siting of AD facilities at Waste Water Treatment Works is a matter which could be considered under policy dealing with waste site identification principles.
	Key Messages Q119) Two alternative options were suggested in the responses, these are detailed in The Identification of Alternative Options and Progression to Preferred Options Paper' available to view on	

	www.northyorks.gov.uk/mwevidence	
ld50	 Key Messages Q120) Oppose increased management of power station ash, as a byproduct of incineration Support increased availability of material for secondary aggregates Support continued use of existing power station ash disposal sites (Gale Common, Barlow and Brotherton Ings) Producers of power station ash should maximise treatment and use as secondary aggregate or mineral site restoration material Key Messages Q121) Any alternative options which were suggested in the responses are 	The general support for the option presented is noted. Other policy in the plan addresses the issue of encouraging utilisation of power station ash as secondary aggregate. The co-disposal of ash with inert waste in landfill is not supported as it may act as a disincentive to the re-use of the material.
	detailed in The Identification of Alternative Options and Progression to Preferred Options Paper' available to view on www.northyorks.gov.uk/mwevidence	
Id51	 Key Messages Q122) Option 2: Supports the proximity principle Option 3: Supports the approach of a number of smaller scale facilities close to areas of waste production which have the greatest chance of sustainability Option 4: Welcomes option 4 as this directs waste developments away from protected landscapes Options 2+3: Supports the proximity principle. Provide smaller sites near points of waste production Options 3+4: The combination presents the optimum environmental solution to locating new sites as close as practical to source of arising and the strategic highway network 	The preference of a number of respondents for a combination of options is noted, as well as the significant degree of support for Option 3. It is agreed that any preferred policy should be relatively flexible, including in relation to the distance of sites from the primary road network, and also support delivery of an approach which is consistent with the proximity principle and allows the development of small scale sites in appropriate locations. Whilst the support of some respondents for an approach which relies primarily of development management criteria to determine the location of sites is noted, it is considered that the Plan should provide more specific spatial guidance on the locating of new waste facilities, supported by relevant development management criteria, as this will help provide greater certainty to developers and other users of the Plan. It is not agreed that there is no justification for considering the role of strategic scale facilities to help meet needs, as some waste management

- Landfill should not be undertaken on sites which are valuable for biodiversity (such as quarries)
- Supports the proximity principle
- Would also support a general presumption against such development in national parks and AONBs

Options 2+4:

- Minimisation of transport impacts is important for strategic scale facilities
- Suitably sized facilities should not be ruled out in protected landscapes

Options 1+4:

- Supports a flexible approach
- Supports the recognition that an element of waste can be managed outside the Plan area

Option 1 in combination with option 2 (part)

 Support is given to the recognition that strategic sites can come forward during the life of the Plan (opt1) and it is agreed these should be located were transport impacts can be minimised (opt2(part))

General comments on the options:

- All the options presented are limited and too similar and should provide a greater level of flexibility
- AWRP is a mistake and should be excluded

Key Messages Q123)

A range of alternative options were suggested in the responses, these are detailed in The Identification of Alternative Options and Progression to Preferred Options Paper' available to view on www.northyorks.gov.uk/mwevidence

Key Messages Q124)

 Definition of 'strategic facility' is dependent upon the context of the Plan area needs, such as more specialised waste processing and treatment, can sometimes only be delivered through economies of scale. It is agreed that on-going reliance on export to meet some waste management capacity requirements is likely to occur, including as a result of operation of the market.

- Likely criteria include anticipated throughput; scale and likely site requirements; facility characteristics (traffic generation, emissions etc.); waste catchment area (i.e. beyond the Plan area)
- A modular based strategy, with elements of export, is preferable to a singular strategic facility
- Strategic scale should not be include in the Plan

Key Messages Q125)

- Dependent upon local geography and population density, the distance should be a guideline
- Agree with 5km as a starting point
- The critical distance is that which enables recovery of CHP
- Any pipework should not adversely impact habitats, landscape and the environment
- Opposes Option 3, each site should be considered on its own merits with transport implications considered in the overall planning balance rather than imposing an arbitrary figure
- Suitability of the road network is as important as proximity to the primary road network
- Shorter the distance is better
- 3km is a reasonable limit
- 2km is preferred as this takes account of the rural nature of the roads

General)

- The convenience of expanding existing sites, such as Harewood Whin, should not override unacceptable environmental and/or amenity impacts
- Allocate AWRP as a Strategic Facility

ld52 Key Messages Q126)

Option 1:

- Option 1 is supported as it provides greater flexibility
- Local specific policy needs to evolve with national policy

Option 2:

Option 2 is supported for its preference for the restoration of quarries

The support of the majority of respondents for Option 2 is noted. Transport considerations including support for use of alternative transport modes is covered in other policies areas in the Plan. Policy protection for ground and surface water is also addressed within the development management policies in the Plan. The waste site identification principles need also to be considered alongside the locational principles, which deal with issues

- with inert waste prior to 'land restoration' schemes
- Co-location, end use of energy and re-use of existing facilities are important considerations
- This option should consider non road transport and make greater use of rail to transport waste and non-road transport
- Support the provision of additional landfill capacity through the infilling of quarry voids with inert CD&E waste
- Support siting CD&E waste reuse and recycling facilities at active mineral workings
- Support consideration of cumulative impact from other waste facilities
- would benefit from additional guidance on SPZ1, impact on the water environment from infilling quarry voids and, expectation of CHP integration on EfW facilities which should be sited fewer than 15km from large heat users
- Favours option 2 as it is a robust approach tailored to reflect the character of the Plan area

General comments on options:

- The site selection process must not be arranged to meet a predetermined conclusion
- Minimise transportation distances and lessen impact on road networks
- Support proximity principle
- · Aim for zero waste
- Opposed to AWRP as it breaches the proximity principle, is inappropriately scaled and is of an obtrusive design
- Assess the future demand and capacity of regional RDF waste facilities

Key Messages Q127)

A range of alternative options were suggested in the responses, these are detailed in The Identification of Alternative Options and Progression to Preferred Options Paper' available to view on

relating to proximity and reducing transport distances. The biodiversity benefits and potential of specific sites is a matter to be addressed through the site assessment process and, in relation to development proposals, through the development management policies in the Plan.

	www.northyorks.gov.uk/mwevidence	
Id53	 Key Messages Q128) Option 1: This policy provides greater certainty Amend Option 1 to include reference to potential harm to the environment or amenities of the local community from the proposed us of the site Strategic sites should not be limited to those for the management of LACW Allerton park quarry should not be identified as strategically important as there are many other such quarries in the NY area. Only safeguarding a limited number of facilities provides a greater risk than a modular approach to safeguarding Option 2: Allerton Park site should not be considered a strategically significant site All waste facilities that can be safeguarded should be Special safeguarding should not be provided to strategic sites General comments on options: Any DM policy developed should seek to safeguard facilities with a clearly defined buffer. No strategic sites should also be safeguarded within the policy Strategic sized facilities are not in keeping with the key tenet of the MWJP to support appropriately sized local facilities Overall objective to minimise risk by adopting a modular approach to number of sites Safeguarding only a limited number of strategic sites goes against the view of appropriately scaled facilities near to sources of arisings Key Messages Q129) A range of alternative options were suggested in the responses, these are detailed in The Identification of Alternative Options and Progression to Preferred Options Paper' available to view on 	The lack of a clear preference amongst consultees for either option is noted. It is agreed that a specific policy would allow provision of greater clarity on the approach to safeguarding than could be provided through reliance on national policy. It is not considered appropriate to make reference to environment or amenity in safeguarding policy as these are dealt with in other policies in the Plan. It is agreed that strategic sites need not be limited to those receiving LACW. However, the justification for strategic sites (as opposed to consideration of their safeguarding) is a separate policy consideration. It is considered that there is a need to consider safeguarding sites which may be important to delivery of the objectives of the Plan, and such an approach would be generally consistent with national policy. It is also agreed that safeguarding a buffer zone around safeguarded sites could be appropriate. It is not considered realistic or necessary to safeguard all waste sites as some of these are temporary or very small in scale and the total 'portfolio' of sites within the Plan area may be expected to change significantly over the plan period.

www.northyorks.gov.uk/mwevidence

Key Messages Q130)

- Support the retention of HWRCs as important sites for the public
- Only safeguard existing sites

General)

- Include a commitment by a certain date to restore the site at the Harewood Whin facility
- Suggests a 300m buffer around AWRP

ld54 Key Messages Q131)

Option 1:

• Supports the encouragement of non-road transport infrastructure, where viable and cost effective

Option 2:

- Carbon implications of development should be considered and the requirement for a carbon assessment is appropriate
- Sites with rail and canal access should be prioritised
- Option 2 is considered unworkable, the requirement for carbon impact reports with every minerals proposal is unreasonable
 Option 1+2:
- Supports the active encouragement of water transport
- Safeguard existing railheads and water transport infrastructure

General comments on the Options:

- Sites should be located near roads which can accommodate large HGVs
- Only in cases where it is evident that there is an alternative transport option should additional information be sought

Key Messages Q132)

A range of alternative options were suggested in the responses, these are detailed in The Identification of Alternative Options and Progression to Preferred Options Paper' available to view on

Mixed views were received regarding the potential requirement for carbon assessments in support of applications. It is agreed that it would not be appropriate to require such assessments for all applications. However, there may be circumstances where it would be reasonable to require such an assessment, particularly where a potential opportunity for use of alternative transport modes exists in relation to a particular proposal yet the proposal seeks to rely solely or primarily on road transport. It is also agreed that use of alternative transport modes is only likely to be realistic where there is existing suitable infrastructure or the development is of sufficient scale to justify the necessary investment in new facilities. The need to safeguard important transport infrastructure is acknowledged and addressed under a separate policy. As most minerals and waste transportation involving use of alternative transport modes is still likely to involve an element of road transport as part of a multi-modal assessment, it is agreed that locations which are well located to the main road network will also be necessary

	www.northyorks.gov.uk/mwevidence	
ld55	 Key Messages Q133:	The preference of the majority of respondents for Option 1 is noted. It is agreed that this would provide the maximum amount of protection for minerals and waste transport infrastructure. However, it is also considered necessary to ensure that any approach is balanced and that safeguarding of existing infrastructure can be justified in any particular case.
	Key Messages Q134: One alternative option was suggested which was to preserve all future water and rail infrastructure, this is already covered by the existing options and so has not been taken forward. Key Messages Q135: No Comments were received	
ld56	 Key Messages Q136: Option 1: Ensures proposals do not significantly increase road transport Co-location of other operations at mineral sites is a logical and sustainable extension to the production output of sites Supports facilities at existing mineral extraction sites Ancillary minerals infrastructure is best located at mineral extraction 	The range of views received in response to consultation on this issue is noted. It is agreed that in many, but not all, cases minerals extraction sites represent appropriate locations for ancillary developed and that a limited degree of importation of materials to serve ancillary activities could be reasonable. In relation to ancillary activities in NPs and AONBs, it is also agreed that some ancillary activities at

	sites and should be able to accept material from sites other than where it is located Option 2: Provides balance between locating facilities close to source material whilst protecting National Parks and AONBs Option 1+3: May be possible to locate ancillary plant infrastructure but not compromise the objectives of designating National Park and AONBs Option 1+4: Protects designations within the National Park but is flexible outside Key Messages Q137: No alternative options put forward.	existing quarries could be appropriate where they would not lead to any adverse impact on the designation. In this respect ancillary activities resulting in increased overall traffic movements in the designated area would be unlikely to be appropriate.
ld57	 Key Messages Q138: Option 2: Not necessary to safeguard facilities on time limited mineral operations which will come to a programmed end Option 3: This options depends on threats which may be underestimated Option 4: Care would need to be taken in determining what alternative sites would be available Key Messages Q139: Proposed Option 5 This option would safeguard the surface infrastructure for oil and gas developments. The point was also made that it is the last mineral use that should be safeguarded and not just current upstanding operational plant. 	It is agreed that it should not be necessary to safeguard ancillary facilities located within areas permitted for mineral extraction as these should already receive protection through the relevant minerals permission/s. It is also agreed that it may be difficult in practice to evaluate the level of risk from encroachment or replacement over the lifetime of the Plan. With regard to provision of alternative locations (Option 4) this matter could only be considered on a case by case basis at the time when specific proposals are submitted which may impact on a safeguarded site. It is agreed that it would also be appropriate to safeguard key infrastructure related to gas development. In particular it is considered that this should include the gas powered generating station at Knapton, and the recently permitted but as yet undeveloped site for a processing facility at Thornton-le-Dale.
ld58	 Key Messages Q141: Option 1: Consistent with the NPPF and supported at various local plan 	A broad range of views were expressed, some of which more directly relate to matters addressed under other topics covered in the Plan. It is not considered necessary

enquiries

Option 2:

- Whilst according with national policy this option allows developers, consultees and communities to engage early in the development process promoting a mutually acceptable balanced proposal
- This option promotes working with stakeholders and statutory consultees to ensure the viability of potential waste sites including meeting environmental standards
- Would also welcome recognition that minerals and waste affect conditions outside the Plan area i.e. energy consumption
 Option 3:
- Ensure this approach also protects SSSI's other areas of high value biodiversity outside of national parks and AONB's
- The SA identifies that this option provides positive effects for the landscape and environment of national parks and AONBs
 Option 2+3:
 - The reference to major development test may be confusing

General comments on the options:

- The NPPF introduces a 'presumption in favour of sustainable development' and Local Plans should consider the economic benefits of minerals extraction, including Potash
- The Options are too long, difficult to understand and not credible
- The Plan should be more assertive to protect communities and the countryside
- The NPPF guidance contradicts the definition of sustainable development
- The Plan should have a high threshold for minerals development to ensure they do not have 'adverse impacts on the natural and historic environment or local amenities or human health' as the NPPF states
- The options should state that only a small minority of proposals are likely to meet the agreed sustainable development criteria
- The options do not reflect European Guidance

to refer to them specifically in this policy as when finalised the Plan will need to be read as a whole. It is agreed, in relation to Option 3, that it would not be appropriate to quote the national Major Development Test in full in the policy as this would add unnecessary complexity.

Key Messages Q142:

A range of alternative options were suggested in the responses, these are detailed in The Identification of Alternative Options and Progression to Preferred Options Paper' available to view on www.northvorks.gov.uk/mwevidence

ld59

Key Messages Q143:

Option 1:

- Should include a list of unacceptable effects such as increased flood risk
- Should also have regard to the benefits of a proposal
- Should only assess impacts of a proposal following mitigation

Option 2:

- Replace the word 'encourage' with 'require'
- Developers should also be required to invest in local renewable energy
- Should encourage community involvement and reduce the number of uninformed objections
- Supports early liaison with the local community
- This option would duplicate other policy requirements

General comments on the options:

- Both options ensure protection of local amenity and consider cumulative impact
- Amend 'local amenity' to 'local and surrounding amenity' as some impacts may be greater than local e.g. air pollution

Key Messages Q144:

A range of alternative options were suggested in the responses, these are detailed in the 'Suggested new options Chapter 8 – Development Management table' along with justification as to why they have or have not been taken forward. There are no alternative options to take forward but a small number of points were suggested as requiring consideration when progressing the policy to the Preferred Option stage. The policy

The overall preference for Option 2 is noted. A substantial number of the specific suggestions for additional matters to be considered under the policy are matters which are more appropriately dealt with under one or more other policies dealing with other relevant issues, such as traffic and transport, the water environment, reclamation and afteruse and sustainable design, operation and construction of development. It is not considered appropriate to include a policy in the development plan, which has statutory significance, to require applicants to undertake prior consultation with local communities. It is not considered appropriate to make reference to local and surrounding amenity at this term is not sufficiently precise. It is considered that the reference to local would need to be interpreted in the context of the specific proposals and the nature of the locality in which the development would take place. The specific purpose of this policy is to help protect local communities from unacceptable impacts from minerals and waste development. It is not, therefore, considered appropriate to make reference to benefits from development in this context, although this is addressed where relevant in a number of other policy areas in the Plan, for example reclamation and afteruse. It is agreed that it would be appropriate to make reference to site lighting in the policy as this could give rise to adverse impacts on local amenity.

should take account of all unacceptable effects and insist developers engage with local communities. The policy should not just consider 'local amenity' but should consider the surrounding area as well. It should consider including mitigation and benefits of developments and include a reference to traffic impacts. The cumulative impacts of all development should be taken into consideration, not just impacts from minerals and waste. Consider including an assessment of the impact on environment and climate change.

Key Messages Q145:

- Transport and traffic impacts should also be considered
- Should also seek to improve local amenity in the long term i.e. increased provision of access
- Highest possible design standards
- Protection of natural environment above and below ground
- High restoration standards as soon as possible after working has ceased
- Contribution to CIL funding road improvement, noise attenuation, and community and environmental schemes
- Cumulative effects of mineral extraction
- The benefits of funds to local communities from developers should not override environmental and climate change impacts
- Avoid duplication of the statutory roles of other agencies
- Impacts from lighting on site

ld60 Key Messages Q146:

Option 1:

- This option would affect flexibility due to the limited range of nonroad transport infrastructure
- Prioritise developments which can be accessed by non-road transport

Option 2:

 This option is not workable for York Potash proposals due to lack of choice for surface infrastructure The broad range of responses to this issue is noted. It is agreed that any preferred policy should contain a degree of flexibility, recognising the constraints that exist in the delivery of use of alternative transport modes for minerals and waste in the Plan area. It is also acknowledged that, particularly for some minerals, there is very little flexibility over choice of location, as minerals can only be worked where they occur. Whilst it is noted that one alternative option suggested that more flexibility for locating

- Could apply to non-energy minerals where proximity to market may be an appropriate consideration
- Remove the requirement to demonstrate location of mineral sites to markets as transport costs will determine the nearest site
- Supported only where it does not add unacceptable additional costs
- The Plan should note that a potential rail connection may not be a viable option due when developing due to capacity on the network etc.
- Support the use of transport assessments and Green Travel Plans for significant large scale developments

Option 3:

- SA indicates this will result in positive effects
- This option would be suitable if option 1 is not practicable
- This option should include reference to all other equipment and materials required by the development
- Appropriate to water intensive extraction of unconventional hydrocarbons

Option 1+3:

- Strongest direction for prioritising sustainable non-road transport
- Option 3 ensures appropriate consideration to impact upon the road network
- Include assessment of carbon impacts of transport Option 2+3:
- Recognises that views out of National Parks are important to their scenic beauty

General comments on the options:

- A single approach cannot be developed across all minerals and waste proposals
- least worse proposal is not good enough

A MWI consultee supports both options 2 and 3 None of the options provide sustainable development, granting the development near to markets could be provided for waste and non-energy minerals, it is considered that other forms of minerals may be similarly constrained. There may be more scope for locational flexibility for waste development but this issue is more appropriately addressed in locational policy for waste management facilities. It is further accepted that, so far as practicable, it is likely that industry will already seek to work minerals resources, and develop waste facilities, near to key markets or sources of arisings in order to help minimise transport costs. These factors also point towards the need for a degree of flexibility in policy. With regard to carbon assessments, it is agreed that these could be appropriate as part of a comparative assessment for larger scale proposals and in circumstances where the potential for alternative to road transport may be realistic.

Key Messages Q147)

A range of alternative options were suggested in the responses, these are detailed in The Identification of Alternative Options and Progression to Preferred Options Paper' available to view on www.northyorks.gov.uk/mwevidence

Key Messages Q148)

- Better control of HGV movements on local roads i.e. air quality issues
- Include carbon impacts of transport
- Impact upon international and national nature conservation designations

ld61 Key Messages Q149:

Option 1:

- Not necessary for the Joint Plan to go beyond national policy
- Minerals extraction is not incompatible with National Park or AONB status
- Repeats national policy

Option 2:

 Relies upon a subjective interpretation of the 'special qualities' of the National Park

Option 3:

- This option appears to unfairly extend the boundaries of the National Park, para 115 of the NPPF does not support this approach
- If this option was taken forward the 'setting' and views of the National Parks would need to be spatially defined and guidelines for the weight to attach to it

Option 2+3:

- Supports the use of the Major Development Test together with affect upon 'special qualities'
- National Park and AONB policy should relate to developments both within the boundary and within the setting
- Ensures that specific special qualities of protected landscapes are

The wide range of views received on this issue is noted. It is agreed that the Plan needs to give guidance on how the Major Development test will be applied at a local level. Whilst it is acknowledged that minerals extraction may not always be incompatible with AONB or National Park designation, in many cases such extraction will comprise major development which will need to satisfy the major development test. Minerals supply policies in the Plan indicate where minerals development in the NP or AONBs may be acceptable in principle, subject where necessary to the Major Development Test being satisfied. Whilst concerns about the approach to development outside NPs and AONBs but which may impact on the designated area are noted, it is considered necessary to address this issue in policy as it is referenced in national planning guidance.

not harmed

 Supports the approach that development outside of designated areas should take into account impact upon views from these areas

General comments on the options:

- This policy should retain the approach set out in Core Policy E of the NYM Core Strategy and Development Policies (2008)
- Need to define 'Major Development Test'
- As a large part of the Joint Plan area is designated the options would appear to preclude minerals development
- Concerned that views into and out of designated areas will be used against the minerals industry by its opponents

Key Messages Q150:

A range of alternative options were suggested in the responses, these are detailed in The Identification of Alternative Options and Progression to Preferred Options Paper' available to view on

www.northyorks.gov.uk/mwevidence

ld62 **Key Messages Q151**:

Option 1:

- Supports mineral development in the greenbelt
- Welcomes the acknowledgement that the NPPF states minerals development is 'not inappropriate' in the greenbelt
- This approach relies upon draft national waste policy, which is considered not appropriate until fully published
- This approach follows national greenbelt policy within the NPPF and there is no reason why this should be relaxed

Option 2:

 Provides flexibility for waste facilities in the greenbelt, such as composting and Anaerobic Digestion, which are more suited to rural locations

Option 3:

 The approach set out in this option would be covered under the last bullet point of Para 89 in the NPPF The support of the majority of respondents for a local policy in line with national policy is noted. A small number of respondents sought an approach with more flexibility, particularly in relation to waste development in the Green Belt, including those which are more appropriate in rural areas, such as composting and anaerobic digestion. It is acknowledged that some flexibility could be beneficial although it would also be important to ensure that any local policy is generally consistent with the national policy position.

General comments on the options:

• The NPPF provides sufficient guidance on minerals development in the greenbelt so no need for additional local policy

Key Messages Q152:

A range of alternative options were suggested in the responses, these are detailed in The Identification of Alternative Options and Progression to Preferred Options Paper' available to view on

www.northyorks.gov.uk/mwevidence

Key Messages Q153:

- Further development of local policy is not justified
- · Protect the integrity of greenbelt areas
- Based upon emerging national policy but reflect local circumstances
- The NPPF is the bare minimum and local criteria is required
- Local Policy should reflect the NPPF presumption that inappropriate development in the greenbelt will be refused as opposed to the three options provided
- Reflect the NPPF insofar as all waste development is inappropriate in the greenbelt

Key Messages Q154:

Based upon emerging national policy but reflect local circumstances. Former mineral extraction sites restored to biodiversity have greater value for wildlife in the greenbelt than arable farmland, support is provided as long as this use would be in perpetuity

ld63 Key Messages Q155:

Option 1:

- Supports locally specific and detailed policies in conjunction with national policy
- Provides a tailored policy addressing the individual characteristics of landscapes

The support of the majority of respondents for Option 1 is noted and it is agreed that it would be preferable to have a specific policy in the Plan to deal with landscape impacts and opportunities. It is agreed that the relationship between national and local policy will need to be taken into account, as well as impact on important designations (including from proposals outside those designations

	 The NPPF expects compliant Local Plans to provide policies which enable applicants to have no need to refer to the NPPF for guidance Also include reference to short term landscape impact Option 2: Supports the flexibility and reliance upon national policy provided by this option Appropriate, as this would not lead to a duplication of national policy which is sufficient 	where relevant). The major Development Test is addressed in separate policy.
	 General comments on the options: There is not much difference between the two options. The need for a landscape policy is questioned as these will reflect the NPPF Some settlements are split by the National Park boundary and those areas adjacent to the National Park have landscape sensitivities Waste management facilities should not be developed when landscape impacts cannot be mitigated The Managing Landscape Change report predates the NPPF and needs to be reviewed Clear regard must be had for the Major Development Test Landscape policies should be used in conjunction with the National Policy and special attention should be paid to designations. Local Landscape Policy should not be used to resist necessary mineral extraction. 	
	Key Messages Q156: Two alternative options were suggested in the responses, these are detailed in The Identification of Alternative Options and Progression to Preferred Options Paper' available to view on www.northyorks.gov.uk/mwevidence	
ld64	Key Messages Q157: Option 1: National policy in the NPPF is sufficient, local policy should not be used to resist appropriate and necessary mineral extraction	The range of responses received is noted, with no very clear preference emerging. It is considered that, on balance, a local policy approach should be included in the plan rather than relying on national policy, as this should

- This option ensures national policy is not duplicated
- Provides the greatest flexibility
- The Planning Authorities key concern is whether the residual impacts of the proposal is acceptable following implementation of mitigation measures

Option 2:

- Operators accept the need to conserve and enhance biodiversity and geodiversity, primarily through Wildlife Trusts and other local conservation bodies
- The most positive option, in that consideration is given to nonstatutory designated sites and species
- Need to consider how applicants contribute towards BAP objectives through contributions
- Applies the biodiversity related requirements of the NPPF through delivery of local targets and objectives

Option 3:

 Biodiversity offsetting must not usurp the mitigation hierarchy in para 118 of the NPPF, however it may deliver ecological mitigation during the operational phase

Option 2+3:

- These options provide the best protection
- · Biodiversity losses should be offset locally
- NPPF does not provide sufficient protection for biodiversity
- Local policies for restoration is important rather than relying upon national policy
- Minerals site restoration needs to linked to biodiversity opportunity mapping

Option 1+2+3:

- The NPPF provides the minimum, additional local criteria is required
- Option two seems to support proposals which demonstrate that unacceptable impacts on biodiversity and geodiversity would not arise having regard to certain local aspects and three ensures there are no overall losses to biodiversity in the local area

Option 3+4:

help provide more local guidance to applicants. Whilst concerns about the potential impact of habitat creation on availability of open agricultural land are noted, there has been significant support from other respondents to an approach which delivers maximum biodiversity benefits where practicable, and such an approach is generally in line with national policy. A range of views about use of biodiversity offsetting were received, with significant concerns expressed about the impact of offsetting. It is agreed that the emphasis in any approach should be on delivery of mitigation and enhancement into the development scheme with offsetting only being used in limited alternative circumstances. It is agreed that opportunities should be sought to help deliver targets set out in BAPs/GAPs or agreed by LNPs.

- Concerned about biodiversity offsetting, SPAs, SACs, RAMSAR and SSSIs should be excluded from this
- Any offsetting scheme requires long term management and monitoring to ensure biodiversity benefits
- Premature to include biodiversity offsetting as it is unclear how this would work

General comments on the options:

- Reflect the mineral related objectives in the North Yorkshire and York Local Nature Partnership Draft Strategy
- Biodiversity gains are used as an excuse to destroy open agricultural land
- Local policy should not try to resist appropriate and necessary development.

Key Messages Q158:

A range of alternative options were suggested in the responses, these are detailed in The Identification of Alternative Options and Progression to Preferred Options Paper' available to view on www.northyorks.gov.uk/mwevidence

Key Messages Q159:

- Authorities should protect local biodiversity and where a development results in an overall loss of biodiversity in should not be permitted
- Minerals extracted on agricultural land should be restored to its preexisting use for food production and biodiversity gains
- Mandatory biodiversity offsetting is very seldom either necessary or practicable and biodiversity gains can almost always be designed into proposals
- Biodiversity should be the primary consideration in restoration plans and sites should be allocated which have the greatest potential to maximise biodiversity and at a strategic scale
- Set targets to create priority habitats at a landscape scale and avoid

grouping too many different habitats into one site Deliver BAP and LNP targets and objectives

 Integrate restored mineral sites into the existing local ecological network

General:

 Biodiversity offsetting is not a valid justification for the destruction of wildlife habitats due to loss of ecological, historical and social value

ld65 **Key Messages Q160**:

Option 1:

- Most flexible option
- Existing national and local plan policies afford a high degree of protection for heritage assets and no more criteria is required
- No need to duplicate national policy
- The NPPF expects compliant Local Plans to provide policies which enable applicants to have no need to refer to the NPPF for guidance
- It is not considered appropriate to rely upon various policies in Local Plans across the Joint Plan area

Option 2:

- This option is already covered under 'public benefits' in the NPPF
- Too dependent upon different interpretations of enhancement of the setting of historical assets and their understanding
- To be successful this option would need to define how to 'enhance' a setting on an individual proposal basis
- Local policy should not be used to resist appropriate and necessary mineral extraction

Option 3:

- This option needs to explain how developments in a rural area can affect the setting of the York's historic core
- This option should be expanded to include the historic setting of all historic settlements within the Plan area

Option 1+3:

The setting of York can be clearly defined and justified whereas

The wide range of responses at Issues and Options consultation is noted, along with the preference of a small majority of consultees for Option 1. Overall it is considered preferable to develop local policy, generally consistent with national policy, in order to provide a local context for consideration of the historic environment, which is an important issue in the Joint Plan area. It is agreed that consideration should be given to protection of 'setting' of heritage assets. It is also agreed that any reference in policy to enhancement of the historic environment needs to be carefully worded, and that non-designated assets in the area also require appropriate protection.

other heritage assets is an esoteric subjective opinion that cannot be defined

Option 2+3:

- Para 126 of the NPPF requires a positive strategy for the conservation and enjoyment of the historic environment
- Due to the international importance of York it is essential to include a polices which protect these elements
- Heritage assets should be conserved in line with the NPPF with the additional enhancements for improved access and understanding of the asset

General comments on the options:

- In order to comply with the NPPF the Joint Plan should; provide certainty on how proposals affecting heritage assets will be determined; set out how the presumption in favour of sustainable development will be locally applied to the historic environment; and provide clear development management policies for proposal affecting a heritage asset
- A policy which conserves heritage assets in line with the NPPF with additional encouragement of proposals delivering enhancements to the setting and/or improved assets and understanding of the asset would be supported. The consideration of 'setting' should not be specific to the City of York alone.

Key Messages Q161:

A range of alternative options were suggested in the responses, these are detailed in The Identification of Alternative Options and Progression to Preferred Options Paper' available to view on www.northyorks.gov.uk/mwevidence

Key Messages Q162:

- The archaeology of the entire Plan area should be preserved
- The Plan needs to set out an approach to proposals affecting nondesignated archaeological remains as the NPPF provides only minor guidance.

- Two areas of numerous undesignated archaeological assets are the Archaeological landscapes of the Vale of Pickering and the Yorkshire Wolds, which are of international and national importance respectively, and need protecting
- Views from and into designated heritage assets may need specific policy, including Fountains Abbey/Studley Royal WHS and Registered Battlefields
- · A holistic approach is supported

Key Messages Q163:

- The pre-historic landscape of the A1 corridor
- York should not be absolved from its responsibilities because it is a historic city, however, all statutory and non-statutory sites should be given due regard through a sequential approach

ld66 Key Messages Q164:

Option 1:

- Most flexible option
- Define the term 'unacceptable'
- This option doesn't provide any spatial context of the Plan area

Option 2:

- A specific policy gives greater weight to water protection, flood risk mitigation and water resources and provides a degree of control on the issue
- Contributes towards meeting the Water Framework Directive water quality targets
- Suggest including 'groundwater' in the first bullet point text
- The NPPF is the minimum and additional local criteria should be added
- The criteria listed should be guaranteed not just 'considered'
- The policy should ensure maximum beneficial effect from mineral extraction upon the water environment e.g. increased flood alleviation and reconnecting river channels with the floodplain

The preference of the majority of consultees for Option 2 is noted and it is agreed that specific local policy should be included. It is not considered practicable to require that the criteria are 'quaranteed' and in some cases other regulatory regimes are also relevant. The role of other regulatory authorities is noted but it is considered relevant to make reference in local planning policy to key matters relating to the water environment because of the general relevance to the use and development of land and wider public interest considerations. It is also not considered practicable or necessary to specify particular SPZs which should be avoided as they are all subject of the same level of protection in national policy. The need to consider impacts on the water environment from shale gas development is acknowledged and is addressed specifically in policy dealing with unconventional gas. It is agreed that reference to climate change adaptation could be made in the third bullet point of Option 2.

- Specify which SPZs should be avoided
- The sequential and exemption flooding tests are retained in NPPG and so provide little benefit by restating them
- The third bullet point is desirable but it should not be a necessary criterion to gain support of the policy
- Include a criteria to prevent unconventional gas extraction in North Yorkshire, in particular where gas will pass through aquifers.

Option 1+2:

 Provides the greatest flexibility and provides for flood alleviation and other climate change mitigation benefits

General comments on the options:

- Neither option is robust enough to ensure safeguards are in place to protect water quality
- Responsibility for water protection must be clear when issues of water quality arise
- Tipping of colliery spoil on principle aquifers should not be permitted
- Water pollution impacts are the responsibility of the Environment Agency and various internal drainage boards and duplication of roles should be avoided
- Need to protect the water environment from shale gas contamination and hazardous waste

Key Messages Q165:

A range of alternative options were suggested in the responses, these are detailed in The Identification of Alternative Options and Progression to Preferred Options Paper' available to view on

<u>www.northyorks.gov.uk/mwevidence</u> None of the suggested alternative options have been taken forward although several points were raised which should be taken into consideration when developing the policy.

The policy should include reference to the Water Framework Directive objectives and targets. Under Option 4 the word 'unacceptable' requires clarification. Criteria in Option 2 should also take into account local

issues such as potential flood risks, which water tables are at risk and which Special Protection Zones should be avoided. The policy should also deal with water run-off from sites and climate change adaptation. It was suggested that the 3rd bullet point in Option 2 should be deleted and this would remove the provision for flood alleviation and climate change mitigation.

Key Messages Q166:

- The criteria should take account of local issues e.g. projected flood and water table risks
- Need to protect groundwater drinking water supplies
- The precautionary approach should be followed to ensure risks to ground and surface water from shale gas extraction are minimised
- The last bullet point should also include climate change adaptation
- Reference the Water Framework Directive within the Policy supporting text

Key Messages Q166:

No responses received.

Id67 Key Messages Q168:

Option 2:

- Provides the best mechanism to secure long term ecological enhancements through reclamation schemes
- Contributes to meeting the Plans objectives
- Provides the greatest range of benefits
- Reference to flooding should be directed towards the minimisation of both upstream and downstream flooding
- Reclamation items such as enhancements of the enjoyment of heritage assets and increasing access opportunities etc. should be subject to CIL
- The criteria in this option should be expressed as a desire rather than a requirement
- The creation and improvement of connectivity between BAP habitats

The general support for Option 2 or a combination of Options 1 and 2 is noted. It is agreed that reference could be made to both upstream and downstream flooding. CIL is not relevant for the purposes of minerals and waste development. It is agreed that reference could be made to connectivity between habitats and that the policy needs to be flexible taking into account the wide range of circumstances that may exist across the Plan area.

Technical Guidance on minerals policy, published alongside the NPPF, states that 'restoration means operations associated with the winning and working of minerals and which are designed to return the area to an acceptable environmental condition, whether for the resumption of former land use or a new use'. It is not

should be included in this policy

Option 1+2:

- Supports a targeted approach
- Provides a stronger positive effect for biodiversity, agricultural land and soils, climate change adaption, the historic environment, landscape and opportunities for recreation
- Supports the aim of high standards above the pre-development situation particularly in respects of the ecosystem
- Phased restoration is a preferred option

General comments on the options:

- The NPPF makes reference to restoration, not reclamation, implying there should be a presumption in favour of restoring sites to their previous use before other options are considered
- Concerned that the positive effects that may accrue from reclaiming a site (e.g. biodiversity, re-use of materials) are not attached undue weight
- Supports the use of, and appears to reflect, the Managing Landscape Change Study
- Retain geological features uncovered by mineral working in restoration schemes
- The options do not reflect the Managing Landscape Change Report
- Items considered through the EIA process should be removed from the emerging policy
- Presenting an excessive level of standards is contrary to para 173 of the NPPF
- The options are not applicable to oil and gas reclamation schemes which are currently returned to the landowner by the operator in a state equal to its former use

Key Messages Q169:

A range of alternative options were suggested in the responses, these are detailed in The Identification of Alternative Options and Progression

therefore agreed that there should be any presumption in favour of restoring sites to their original use.

It is agreed that a balanced and proportionate approach needs to be taken and that any policy should not be unduly onerous, although the NPPF also requires that site restoration and aftercare should be carried out to high environmental standards and that, in drawing up reclamation schemes, account should be taken of the potential impacts on adjacent land.

It is agreed that the policy should make reference to geodiversity benefits where appropriate, as well as opportunities for access and recreation. to Preferred Options Paper' available to view on www.northyorks.gov.uk/mwevidence

Other points were raised in response to the alternative options question which should be considered in progressing the policy to Preferred Options stage. The reworking of sites restored by using mineral waste in the National Park needs to be considered against the potential impact the reworking may have on the special qualities of the National Park. Option 2 should include the protection of the water environment and flooding can be both upstream and downstream. Sites with permits should not be reused/reclaimed until the requirements of the permit have been met

Key Messages Q170:

- An overarching priority should be reversing the decline of biodiversity through delivering the enhancements for biodiversity and improvements to habitat networks
- Acknowledge the need to 'maximise the protection and enhancement of soils' in areas of BMVL but there should not be a presumption in favour of restoration to agriculture
- Support 'providing additional flood storage capacity' and suggest enabling rivers to be reconnected with their floodplains and integrating the creation of well-designed wetland habitats into flood storage proposals, including within airfield safeguarding zones
- Support provision of increased opportunities for access and recreation including new route networks for non-motorised users
- Reclamation objectives are area specific but all should respect local community wishes

Id68 Key Messages Q171:

Option 1:

- The NPPF appears to ensure that development is resilient to climate change rather than requiring an assessment of its impact upon climate change
- The parameters of what a Climate Change Assessment will include

The general preference for a combination of Options 1 and 2 is noted. It is agreed that clarity needs to be provided in relation to any requirement for a climate change impact assessment and that such an assessment may not be appropriate for certain forms of minerals and waste development. It is agreed that tree planting can have a

will determine the acceptability of the policy *Option 2:*

- Supports the promotion of resource efficiency *Option 1+2:*
- Explain what a 'Climate Change Assessment' should include
- Low Carbon mineral extraction, such as CBM, should be exempt from the requirement to produce a Climate Change Assessment
- Support reduction or minimisation of GHGs and the requirement for a Climate Change Assessment

General comments on the options:

- Not relevant to oil and gas exploration and appraisal given their temporary nature
- What additional benefit does the requirement for a Climate Change Assessment bring above the constituent parts of the policy criteria

Key Messages Q172:

A range of alternative options were suggested in the responses, these are detailed in The Identification of Alternative Options and Progression to Preferred Options Paper' available to view on www.northyorks.gov.uk/mwevidence. No alternative options have been taken forward but a point was raised which should be considered during the progression of the policy to the Preferred Options stage, this was that high standards of siting, design and mitigation should be applied across the whole of the Joint Plan area.

Key Messages Q173:

- Minimise carbon emissions, rainwater run-off and noise impacts of mineral extraction sites
- Ensure tree planting is used as a mitigation measure to reduce impacts
- BREEAM 'Very good' should be the minimum requirement for commercial scale buildings, whereas significant sized buildings should be 'excellent'
- The Plan should include a target for a progressive reduction in

range of benefits in mitigating impacts. There is insufficient evidence to indicate whether a requirement to meet 'excellent' BREEAM standards would be viable for the forms of development likely to come forward under the Plan. It is not considered realistic to provide a specific target for a reduction in carbon emissions from minerals and waste development as there is insufficient local baseline data with which to generate or monitor a target.

	carbon emissions from mineral and waste activities	
	Each development should prepare a carbon emissions reduction plan	
	 Key Messages Q174: A threshold of 1,000 m² will be appropriate 	
Id69	 Key Messages Q175) Option 1: Supports the consideration of land stability The criteria presented are very important, particularly 'dark night skies' which is a specific quality of North Yorkshire, and the avoidance or mitigation of unacceptable adverse effects upon land stability, air quality, soil resources and public safety The criteria will operate satisfactorily with other national and local policies, and will protect and enhance local communities and the environment Option 2: Provides flexibility and reliance upon NPPF It is considered that the NPPF, NPPG and emerging local policies will provide sufficient controls without the need for additional local requirements Key Messages Q176) No alternative options put forward as part of the consultation. Key Messages Q177) The criteria overlaps with a number of areas already discussed, leading to potential inconsistencies between policies 	It is agreed that there is significant overlap between some of the criteria in this policy option and other policy areas for the Plan. It is considered that it would be preferable where practicable to incorporate elements addressed under the 'other key criteria' option within other relevant policy areas in the Plan.
Id70	Key Messages Q178: Option 4:	The general support for Options 1 and 2 or Options 1 and 2 in combination with Option 3 is noted. It is agreed that an
	This option would not allow prospective developers sufficient clarity as to whether the issue of mineral sterilisation would need to be	approach generally in line with the BGS Good Practice guidance on safeguarding would be appropriate.

considered in any scheme

Option 1+2:

- These options follow good practice advice from BGS *Option 1+2+3:*
- Sets out a proportionate approach towards achieving the avoidance of unnecessary mineral sterilisation without being overly burdensome on LPAs to implement

General Comments on Options

 All options are supported as they follow the BGS Good Practice Guidance.

Key Messages Q179:

No suggested alternatives were proposed under id70, but some responses to other sections applied to this id box and so are considered here. A possible alternative was suggested as an additional bullet point to Option 1 which states that 'consideration should be given to whether the mineral is likely to be needed. This issue is considered to be addressed under the existing 4th bullet point of Option 1.

Key Messages Q180: No specific comments were received.

Key Messages Q181: No specific comments were received.

Key Messages Q182: No comments were received.

ld71

Key Messages Q183:

Option 1:

 It is considered essential that lower tier authorities take full account of safeguarded mineral resources to ensure they are not sterilised

Key Messages Q184:

One realistic additional option was suggested and is detailed in The Identification of Alternative Options and Progression to Preferred

It is agreed that a policy mechanism would need to be in place to ensure consultation between District/Borough Councils and the mineral planning authority where development is proposed in areas safeguarded for infrastructure/ancillary development. Although not raised specifically in consultation responses, it is considered that it would be appropriate to extend this approach to where development is proposed in areas safeguarded for waste infrastructure.

	Options Paper' available to view on www.northyorks.gov.uk/mwevidence	
Id72	 Key Messages Q185: Option 1: The Plan should contain policy criteria on land instability issues arising from mining legacy This option is valid because there is a strong correlation between waste sites and previously developed mining sites General comments on the options: The NPPG includes additional policy advice on coal mining risks Non-coal minerals working should also take account of ground stability issues 	It is agreed that the Plan should contain policy criteria relating to mining legacy land instability, given the potential for development proposals to come forward in areas affected by former mining. Any approach should be generally in line with advice from the Coal Authority.
	Key Messages Q186: One suggested alternative option was put forward but it has not been taken forward.	

Appendix 4A: List of consultees (Supplementary Sites Consultaion)

York Hospitals NHS Foundation Trust	York Consortium of Drainage Boards
York Practice Based Commissioning Group	Fulcrum Connections
Homes and Communities Agency	NYnet
NHS Clinical Commissioning Group- Cumbria	Electricity North West Ltd
Northern Upland Chain Local Nature	E On
Partnership	Northumbrian Water Ltd
Natural England	National Grid Gas and Electric
Cleveland Police	United Utilities
National Health Service Commissioning Board	Yorkshire Water Services
Department for Business Innovation and Skills	Northern Gas Networks
NHS Clinical Commissioning Group- Harrogate	British Gas Plc
and Rural	British Telecom
York Health and Wellbeing Board	British Telecommunications Plc
NHS Clinical Commissioning Group- Hambleton, Richmondshire and Whitby	BT Group plc
English Heritage	Cable and Wireless
Cleveland Fire and Rescue Service	Cable and Wireless World Wide
Mobile Operators Association	CE Electric UK
Environment Agency	Kyle & Upper Ouse Internal Drainage Board
Ministry of Defence	Northern Powergrid
Local Government Yorkshire and Humber	RWE Npower Plc.
The Marine Management Organisation (MMO)	Scottish Power
Defence Estates	Virgin Media
Health and Wellbeing Board- North Yorkshire	All Parish Council Including adjoining Parish
Police and Crime Commissioner for Cleveland	Councils
The Coal Authority	South Lakeland District Council
NHS Clinical Commissioning Group-	Pendle Borough Council
Scarborough and Ryedale	Eden District Council
Highways Agency	Ribble Valley Borough Council
DEFRA	Lancaster City Council
NHS Redcar and Cleveleand- South Tees	Rotherham Metropolitan Borough Council
Clinical Commissioning Group	London Borough of Hillingdon Council
Network Rail	Bury Council
Redcar and Cleveland Health and Wellbeing	Salford City Council
Board NHS Clinical Commissioning Group - Vale of	Nottinghamshire County Council
York	Liverpool City Council
Department for Transport	Flintshire County Council
Health and Safety Executive	East Riding of Yorkshire Council
NHS Clinical Commissioning Group- Airedale,	Kirklees Metropolitan Borough Council
Wharfedale and Craven	North Lincolnshire Council
NHS England- North	Hull City Council
Office of Rail Regulation	Bradford Metropolitan District Council
The Planning Inspectorate	Doncaster Metropolitan Borough Council
Association of Drainage Authorities	Gateshead Council
Npower Renewables	Leeds City Council

Norfolk County Council	Drivers Jonas Deloitte
Wakefield Council	Cromwell Wood Estate Co Ltd
Lancashire County Council	Nathaniel Lichfield & Partners
South Tyneside Council	Barton Willmore
Knowsley Council	King Sturge LLP
Nottingham City Council	Carter Towler
Tees Valley Unlimited (Joint Strategy Unit)	Barton Wilmore Partnership
Barnsley Council	DPDS Consulting Group
Essex County Council	La Salle UK Ventures
Cumbria County Council	Hartley Planning Consultants
Kent County Council	Coke Turner & Co Limited
North East Lincolnshire Council	Arcus Consulting
Calderdale Metropolitan Borough Council	Hughes Craven Ltd
Sefton Council	Turley Associates
Darlington Borough Council	Planning Potential Ltd
North Tyneside	Lister Haigh Ltd
Stoke-on-Trent City Council	Cass Associates
Newport City Council	England and Lyle
Suffolk County Council	Indigo Planning Ltd
Wolverhampton City Council	Land Network International Ltd
Yorkshire Dales National Park	Planning Prospects Ltd
Middlesbrough Council	O'Neill Associates
Newcastle City Council	Jan Molyneux Planning
Sunderland City Council	Smiths Gore
Wasall Council	SWLaw Solicitors Limited (incorporating Eric
Central Bedfordshire Council	Cowsill Solicitors)
Dorset County Council	The Mineral Planning Group
Sheffield City Council	W A Fairhurst & Partners
Cheshire West and Chester	Cunnane Town Planning
Hertfordshire County Council	Davis Planning Partnership
Stockton-on-Tees Borough Council	Skelton Consultancy
Durham County Council	Directions Planning
Redcar & Cleveland Council	Planning Potential Ltd
Hartlepool Borough Council	Stewart Ross Associates
Derbyshire County Council	MJCA
AAH Planning	Signet Planning
Atisreal UK	Storeys:ssp Ltd
DPP	Carter Jonas
Rollinson Planning Consultancy	The Planning Bureau Limited
Ian Baseley Associates	WA Fairhurst & Partners
Town Planning Intelligence	Michael Townsend Planning & Development
Planning Potential	Consultant
MEWP Ltd	Kirkwells
C B Richard Ellis Ltd	Dacre Son & Hartley
Andrew Martin Associates	AMEC

5 LLP	Glen Kemp
Carter Jonas	Gordons LLP
Jones Day	Green Land & Property Holding Ltd
Envireau Water	Halletec Environmental
George F White	Harris Lamb Ltd
Jennifer Hubbard	Knight Frank
Peacock and Smith	Knight Frank LLP
Gregory Gray Associates	Robert Long Consultancy Ltd
Ward Associates Planning Consultants	RPS Consultants
Drivers Jonas Deloitte	RPS Planning & Development
Raymond Barnes Town Planning Consultant	Sanderson Weatherall
Concept Town Planning Ltd	Sanderson Weatherall
Smiths Gore	Scott Wilson
Wardell Armstrong	SLR Consulting Ltd
JWPC Limited	Smiths Gore
Land Engineering Services	Spawforth Associates
Savills	Stephenson- Halliday
SKM Enviros Consulting Ltd.	Storeys:ssp Ltd
One17 Chartered Architects	Stuart Ross Associates
Knight Frank	Wardell Armstrong
Global SKM	Weatherall Green & Smith
Enviros Consulting	WR Dunn & Co. Ltd.
Rapleys LLP	Hambleton District Council
Stephenson & Son	Hambleton Sustainable Development and
The Planning Bureau	Planning Policy
Colliers International	Ryedale District Council
Alliance Planning	Craven District Council
AmeyCespa	Selby District Council
Atisreal UK (Consultants)	Harrogate Borough Council
Aviva Life	Richmondshire District Council
BDS	Scarborough Borough Council
Blackett, Hart & Pratt LLP	North East Civic Trust
Bolton Emery Partnership	Yorkshire Local Councils Association
Capita Symonds	Buglife - The Invertebrate Conservation Tr
CB Richard Ellis	Conservation Areas Advisory Panel
CgMs	PLANET
Chris Blandford Associates	Railway Heritage Trust
Colliers CRE	York Archaeological Trust
CPP Group Plc	Wheatlands Community Woodland
Dales Planning Services	Friends of the Earth
DLP Planning Ltd	Newton -le-Willows Climate Change Grou
Fennell Green & Bates	Forest of Bowland AONB
FRD Ltd	Bradford City Angling Association
G L Hearn Property Consultants	Acomb Residents
Glen Kemp	DISC

Yorkshire Architectural and York	River Foss Society
Archaeological Society	Harrogate Friends of the Earth
Yorkshire Tourist Board (Welcome to	Frack Free York
Yorkshire)	York Environment Forum
Clementhorpe Community Association	
Middleton Tyas Residents' Association	CPRE (Harrogate)
York and North Yorkshire Local Nature	CPRE (North Yorkshire Region)
Partnership	PLACE/Yorkshire Wildlife Trust
The Garden History Society	Northallerton & District Local History Society
British Horse Society	York Georgian Society
Forestry Commission (Northumbria and	Trans Pennine Trail Office
Yorkshire)	Friends of the Earth
Friends Families & Travellers	Canal & River Trust
Friends of the Settle-Carlisle Railway Line	RSPB North
Foxwood Residents Association	York Natural Environment Trust
Frack Free North Yorkshire	CPRE (Hambleton Branch)
Copmanthorpe Wind Farm Action Group	The JTS Partnership
Guildhall Planning Panel	Woodland Trust
North Yorkshire Geodiversity Partnership	York Residents Against Incineration
East Yorkshire Regionally Important Geological	Yorkshire Geological Society
Sites	Ancient Monuments Society
High Batts Nature Reserve	Nidderdale AONB
B.L.A.G	GARLAND (The Garden and Landscape
CPRE	Heritage Trust)
The Friends of Thornborough Henges	Scruton Playing Fields Association
The Georgian Group	York Conservation Trust
Howardian Hills AONB	The Ramblers' Association
North Yorkshire and York Forum for Voluntary	Action Access A1079
Organisations	Cyclists Touring Club (North Yorkshire)
Society for the Protection of Ancient Buildings	Harrogate Architectural
Tees Valley Wildlife Trust	CTC North Yorkshire
Yorkshire Wildlife Trust	Scruton Quarry Action Group
Sport England	•
The Conservation Volunteers	Selby Golf Club Limited Friends of the Earth - Yorkshire & Humber and
The Inland Waterways Association	the North East
CPRE (Swaledale Branch)	North Yorkshire Waste Action Group (NYWAG)
Heslington Sports Field Management	North Yorkshire & Cleveland Heritage Coast
Committee	The Castle Area Campaign Group
National Farmers Union	Sports Marketing Network
Thornborough Heritage Trust	•
CPRE (Ryedale)	Kanaresborough Golf Club
World Heritage Working Group	Rural Action Yorkshire
RSPB/Nature After Minerals	North York Moors Association
Harrogate District Action for the Environment	Tees Valley RIGS Group
Group	Yorkshire Gardens Trust
Norton Action Group	Active York
Ripon Youth Centre	York Access Group

Heslington Village Trust	Kirkby Fleetham and District Angling Club
The Council for British Archaeology	Kirkby Fleetham Environmental Action Gro
National Trust	Knapton Lane Residents Association
The National Trust	Leeman Road Community Association
York & Ryedale Friends of the Earth	Leeman Road Millennium Green Trust
A.I.R.E Environmental Group	Lindsey Residents Association
Acomb Green Residents Association	Local Access Forum
Acomb Planning Panel	Meadlands Area Residents Association
Barton Residents' Association	Micklegate Planning Panel
Bell Farm Residents Association	Muncaster Residents Association
Belvoir Farm Partners	Navigation Residents Association
Bishophill Action Group	North East Yorkshire Geology Trust
Cambridge Street Residents Association Campaign for Better Transport (Formerly	Osbaldwick Parish Council & Meadlands Ar Residents Association
Transport 2000)	Park Grove Residents Association
Chapelfields Residents Association	Ramblers Association (York Area)
Clifton Planning Panel	RATTY
Clifton Residents Association	Renewable UK
Community Rangers	Residents' Action To stop Trial by Yorwaste
Conservation Area Advisory Panel	(RATTY)
Copmanthorpe Residents Association	Residents of Runswick Avenue, Beckfield La & Wetherby Road
Cornlands Residents Association	Royal Yachting Association
Council for British Archaeology	RSPB (York)
CPRE	Save Crimple Valley
CPRE (Hambleton District)	Selby Waste Minimisation Group
CPRE (Waste Co-ordinator)	Stockholme Environment Institute
CPRE (York & Selby Branch)	Sustrans
Cyclists Touring Club (York Section)	The Carbon Trust
Dodsworth Area Residents Association	The Geological Society
Dringhouses and Woodthorpe Planning Panel	The Ramblers Association - North Yorkshire
Dringhouses West Community Association	and South Durham Area
Dunnington Residents Association	Tockwith Residents Association
East Riding Minerals	Wensleydale Railway plc
Fields in Trust	York Ainsty Rotary Club
Friends of St Nicholas Fields	York Environment Forum
Friends of the Earth Whitby and District	York Natural Environment Panel
Greenwood Residents Association	Hotel Solutions
Groves Neighbourhood Association	Colliers CRE
Haxby & Wigginton Youth & Community Association	Voluntary Sector Forum for Learning Difficulties
Helperby and Brafferton Local History Group	Barry Crux and Company
Heslington East Community Forum	Boroughbridge High School
Heworth Planning Panel	Steel Beams & Columns Ltd
Hull Road Planning Panel	Forest Enterprise
Keep Britain Tidy	Stephenson and Son

The Dataquest Partnership	Opus Land (North) Ltd
Mulberry Hall	FLP
Linden Homes	Browns of York
Harrogate and Knaresborough MP	James Stockdale Ltd
Ward Hadaway Solicitors	Shirethorn Ltd
Esk Valley Railway Development Company	Bang Hair
Kentmere House Gallery	George F White
Gladman Developments	York Arc Light
P&HS Architects	Vangarde
York St John University	Persimmon Homes
Carr Junior School	Quod Ingeni
Scottish & Newcastle UK	Lloyd Fraser
Christmas Angels	Johnsons of Whixley Ltd
Chris Thomas Ltd Outdoor Advertising	York (Trenchard) Residents Company
Consultants	Skipon and Ripon MP
Thirsk Furniture Products Ltd	York Outer MP
T H Hobson Ltd	Gillygate Surgery
Henry Thompson & Sons	George F White
The Market Garden	
Lambert Smith Hampton	Lister Haigh Ltd Iceni Projects Limited
DTZ	Northminster Properties Ltd
Scarborough, Whitby and Ryedale Green Party	Bramhall Blenkharn Architects Ltd
York@Large	P&O Estates
Strathmore Estates	HartLaw LLP
York Green Party	Laverack Associates Architects
McKechnie Plastic Components	Walmgate Community Association
Walton & Co Ltd	Thirsk and Malton MP
Craftsmen in Wood	Langleys
Tangent Properties	Pilcher Properties
The War Memorial Trust	Selby and Ainsty MP
Chatsworth Settlement Trustees - Bolton	Selby and Amsty Mr
Abbey Petroleum Safety Services Ltd	Victorian Society
BHD Partnership	National Tube Stockholders Ltd
SABIC PETROCHEMICALS	Dacre, Son & Hartley
Green Party	York Green Party
Scarborough and Whitby MP	BTCV (York)
The Groves Residents Association	Yorkshire MESMAC
MP Richmond (Yorks)	North Star
Tullivers	York Cycle Show Committee
York Central MP	Bettys Café Tea Rooms
BRE	Skelton Village Trust
Daniel Gath Homes	Grantside Ltd
Farmaround Organic	Ware and Kay LLP
Lives Unlimited	Boulton and Cooper
	Newby Hall Estate

Poppleton Road Primary School	Applejacks Pre-School Architectural & Creative Design & Ekorex
Seachange	Homes Ltd
Middlethorpe Estates	Asda St James Ltd
Pre-School Learning Alliance	Askham Bryan College
York College	Askham Grange
Dawnay Estates	BAGNARA
HLL Humberts Leisure	Bardsey Stationary Supplies
First York	Bolton on Swale C of E School
Heineken UK	Boots plc
CYC Mansion House	Bovis Homes Ltd
Redrow Homes (North) Ltd	20110110011001100
The Theatres Trust	Camerons Megastores
Sandhill Veterinary Services	Canal Garage
Safety Zone	Carers Together
Cleveland Steel and Tubes Ltd	Carter Jonas (on behalf of Flaxby Golf Cour
The Crown Hotel	Castle Transmission Int Ltd
Bellway Homes Yorkshire Ltd	C-BITS
Fusion Online	Connexions
Blue Lagoon Diving & Leisure Ltd	Coors Brewery
Whitby Seafoods	Corus
Banks Group	Councillor N Huxtable
Cunnane Town Planning LLP (on behalf of	Crease Strickland Parkins
Samuel Smith Old Brewery)	D Richardson
Supersave Ltd	David Chapman Associates 2488
	DLA Piper UK LLP (on behalf of Wagg Foods
Clifton Medical Practice (Dr Calder & Partners)	DWA Architects
Middlesbrough South and East Cleveland (MP)	E Dunning & Son
University of York	Ed Watkinson Associates Ltd (EWA)
EUROPARC Consulting Ltd	Evans of Leeds Ltd
Spear Travels	Family Mediation
York Youth Council	Fenwick Ltd
Pioneer	Firmenich UK Ltd
York Green Party	Fish 'N' Things
Cranberry Foods LTD	FLP
DLA Piper (On behalf of Mr Makin)	Future Prospects
Harworth Estates	George Wimpey North Yorkshire Ltd
West Park Estates	George Wimpey West Yorkshire Ltd
Slingfold Trust	Great Mills (Retail) Ltd
Severfield Reeves Projects Ltd	H & E Bosomworth
A H Leech Son & Dean Ltd	Halcrow
A1 Driver Training Services	Halcrow Group Ltd
A1 Tractors	Hardwick's Garden Centre
AECOM	Havenhands The Bakers
Ali's Barbers	Hogg Builders (York) Ltd
עוו א המואבוא	HOSS Dulluels (HOIK) LLU

John G Hills	Samuel Smith Old Brewery
King Sturge	Sandringham Residents Association
King Sturge	SCA NuTec
L R Gill and Son	Scarcroft Residents Association
L T C Healthcare	Science City York
Land Securities Properties Ltd	Sessay Church of England School
Leeman Stores	Shan Woo Chinese Takeaway
Lidgett Grove Scout Group	South Parade Society
Lifelong Learning Partnership	Speedy Wine
Lions Club	Spurriergate Centre
Local Dialogue LLP	St Georges Place Residents Association
Loxley Homes	St Paul's Church
M Procter Optitians	St Paul's Square Residents Association
Marks & Spencer plc	St Sampson's Centre
Matbo Limited	Starbucks Coffee Company
McArthur Glen Designer Outlet	Stone Soup
Metcalfe Organic	Sweet Cures
Middleton Lodge Estates Ltd	Tang Hall and Heworth Residents
MJF Architects	Terence O'Rourke
Monks Cross Shopping Centre	The College of Law
National Car Parks Ltd	The General Store
National Centre of Early Music	The Lawn Tennis Association
National Rail Supplies Ltd	The Showmen's Guild of Great Britain
National Railway Museum	The Taylor Family
Newsquest (York) Ltd	Theatre Royal
NMSI Planning & Development Unit	Tilstons Newsagents
NorthCountry Homes Group Ltd	Top Line Travel of York Ltd
Oak Beck Veterinary Clinic & Hospital	Topcliffe Mother and Toddler Group
Oddy Builders Ltd	Tower Estates (York) Ltd
O'Neil, Beechey, O'Neil Architects	United Co-operatives Ltd
Performing Live Arts York (PLAY)	V&G Mitchell
Piccadilly Autos	Walker Morris Solicitors
Plot of Gold Ltd	Westgate Apartments
Poppleton Road Memorial Hall	Wm Morrison Supermarkets Plc
Potts Parry & Ives Chartered Architects	York Autoport Garage
Purey Cust Nuffield Hospital	York House Leisure
Redrow Homes Yorkshire	York Minstermen
Residents of Langthorpe Park	York Museums Trust
Richardson & Son	York People First 2000
RMG	York Racecourse Committee
Robinson Design Group	York Railway Institute
Royal Mail Group Plc	York Residential Landlords Association
Rushbond Group	York Tomorrow
Russells (Kirkbymoorside) Ltd	York Traveller's Trust
S Hawkswell & M Moffat	York TV

Yorkshire Air Museum	Chas Long & Son (Aggregates) Ltd
Yorkshire Coastliner	Dalkia Bio Energy Ltd
Yorkshire Housing	HACS Ltd
Yorkshire Naturalists Union	Harpers Waste Management Ltd
Yorkshire Philosophical Society	Leading Solvent Supplies Ltd
Youth Forum	Micro-Metalsmiths Ltd
Youth Service - V & I Coordinator	Mytum & Selby Waste Management Ltd
Zurich Assurance Ltd	Pigotts Autos
NYCC Highways	Fenstone Minerals Ltd
NYCC Economic Development Unit	Moorland Energy Ltd
NYCC Education	Aggregate Industries
City of York Waste Management	Yorwaste Ltd
NYCC Historic Environment Team	Gwilliam Recycling
NYCC- Natural Environment Team	David L Walker Limited
Harrogate Sustainability Group	Hendersons of Selby Ltd
NYCC- WACS Development and Outreach	R & I Heugh
Team	Stone Federation GB
Flood Management Officer	Biker Wenwaste Ltd
NYCC Highways	Ebor Skip Hire
NYCC Policy Performance and Partnership Unit	Environmental Services Association
NYCC PRoW	Genta Environmental Ltd
NYCC Planning DC (all DC officers)	Greystones Aggregates and Recycling
NYCC Waste Management	Harrogate Vehicle Recycle
A1 Skip Hire	Kingspan Insulation Ltd
York Recycling Ltd	Silica and Moulding Sands Association
Scottish and Southern Plc	(SAMSA)
Block Stone Ltd	Mone Brothers Excavations Ltd
Infinis	Moverley Demolition and Skip Hire
Bean Sheaf Garage	Murray Brown & Son
Bedale Skip Hire	New Earth Solutions Ltd
Hanson UK	Oakley Plant Ltd
British Marine Aggregate Producers	Ryedale Skip Hire
Association	Sibelco
Taperell Environmental	Vellco Tyre Control
Clarke Plant Hire & Contractors	Whites Recycling Solutions Ltd
York Handmade Brick Co.	Morley Bros
Lafarge Tarmac	FCC Environment (Northern Division)
Cleveland Potash	Fitzwilliam (Malton) Estates
W Clifford Watts & Co Ltd	Tadcaster Building Limestone
Folkton Wold Quarry Ltd	Eggborough Power Ltd
Land Engineering Services	Yorks and North Yorkshire Waste Partners
D Green & Sons (Greens of Skipton)	UK Coal Operations Ltd
Dart Energy (Europe) Ltd	Mr BT Neal & Mr JP Skaife
Sedacol	Third Energy Limited
Banks Development Division	Plasmor Ltd

KMR Skip Hire Ltd	
Anytime Waste Transfer Ltd	A Reynard
Littlethorpe Potteries	A&A Skip Hire
Hall Construction Services Ltd	•
	Andy's Motor Spares
Institute of Quarrying	Bailey Skip Hire
Minerals Products Association	BHP Crushing and Screening
Viking Gas	Biffa UK Waste Management Ltd
CEMEX	British Ceramic Confederation
Bradley Brothers	British Gypsum
Sherburn Stone Co. Ltd	Brompton Autos
Savills (L&P) Ltd	C Addyman
Lightwater Holdings Limited	C F Harris Ltd
Tarmac	C. Clarkson & Son
Amey Cespa Ltd (Allerton Waste Recovery	Cleartop Ltd
Park)	Coastal Breakers
Drax Power Ltd	Cook & Son (Sand Suppliers) Ltd
Barton Willmore LLP on behalf of Egdon Resources (UK) Limited	Cropton Lane Quarry
	CW Skips Ltd
British Aggregates Association	D M Richardson
Ecoplas P. Filiant Associated India	Earthstrip Waste Disposal
R Elliott Associates Ltd	Jubilee Mills Ltd
Peel Environmental Limited	K & D Skip Hire & Waste Management Ltd
Savills	KA Anderson Metal Recyclers Ltd
York Potash	L Clancey & Sons
FD Todd & Sons Ltd	Lytag Ltd
Peacock & Smith (on behalf of J & L Pigg & Sons)	M Metcalfe and Sons
Wentvalley Aggregates	Mallorys Motors
The Potter Group Ltd	Martins Of York
Yorkshire Mineral Company	Mercer & Challis
	Morgan Autospares
Mosley Waste Management	Morris & Co
Smiths Metals	
ENERG Group	Newgen
White Quarry Farm	Oak City Ltd
Architectural Stone Supplies	Owen Environmental Services
Savills	P Farrow & Sons Ltd
Escrick Environmental Services	Peacock Brothers
Donarbon Ltd	Porkys Auto Spares
Green Bank Farm Quarry	R & J Farrow
NF Seymour and Son	RB Market Traders Ltd
Betteras Hill Quarry Tip	Ripon Car and Commercial Spares
Ripon Recycling Ltd	RMC Aggregates (Northern Ltd)
G Crow and Son	S Calvert & Sons
	Settle Coal Company Ltd

Stobart Biomass Products Limited	Harrogate Borough Council (Ecology)
Tancred Gravel Company	Leeds Bradford International Airport
Tarn Moor Memorial Woodland	North Yorkshire Sport
Thorne Environmental	York Archaeological Forum
UK Waste Management Ltd	Scarborough LA21 Group
Van Werven UK Ltd	British Geological Survey
W Dale & Son Ltd	Tees Valley Rural Community Council
W Norths (PV) Ltd	Broadacres
,	York-Heworth Congregation of Jehovah's
Wagstaff TWM Ltd	Witnesses
Wharton Skips	York Council for Voluntary Service
Whitby Salvage	Welcome to Yorkshire
WRAP	Selby Local Strategic Partnership
Wright Construction	Harrogate Local Strategic Partnership
Wrights of Crockey Hill Ltd	The Strickland Estate
	Visit York (formerly York Tourism Partnership)
Federation of Small Businesses	Council for National Parks
Confederation of UK Coal Producers (CoalPro)	The Home Builders' Federation
John Smith & Sons Ltd	Yorkshire and Humber Ecological Data Trust
York Professional Initiative	National Federation of Gypsy Liaison Groups
Age UK York	Yorkshire Agricultural Society
York in Transition	York Property Forum
York Open Planning Forum	York Racial Equality Network
Hambleton District Council - Rural Housing Enabler	Higher York
Home Housing Association	Adobe Group
York, North Yorkshire and East Riding Local	Safer York Partnership
Enterprise Partnership (YNYER LEP)	Scarborough Local Strategic Partnership
Confederation of British Industry	3Ps People Promoting Participation
Buckley Burnett Limited	Pocklington and Wolds Gateway Partnership
BEST (Bentham: An Environmentally	· · · · · · · · · · · · · · · · · · ·
Sustainable Town)	The Helmsley Group Ltd
Archdeacon of York	Healthy City Board
York Blind & Partially Sighted Society	Accent Group
Boroughbridge & District Chamber of Trade	York Independent Living Network
Bishop of Selby (Diocese of York)	Redcar & Cleveland Partnership
Stephensons Estate Agents	Campaign for Real Ale
York Hospitals NHS Trust	Home Energy Advice
Redcar and Cleveland Borough Council	Leeds City Region LEP
(Neighbourhoods)	Richmondshire Local Strategic Partnership
Age UK (Scarborough)	Settle Freight Quality Partnership
Campaign for Real Ale	Redcar and Cleveland Voluntary Development Agency
Ryedale Local Strategic Partnership	The Leeds, York and North Yorkshire Chamber
North Yorkshire Fire and Rescue Service	of Commerce
Rural Housing Enabler (Scarborough)	Yorkshire Ambulance Service NHS Trust
City of York Labour Party	Pickering Civic Society
Royal Institute of Chartered Surveyors	Turley Associates for Durham Tees Valley

Airport	Arriva Yorkshire
Aviva	Beck Developments
Hambleton Local Strategic Partnership	Bellway Homes Ltd
Joseph Rowntree Housing Trust	Centros
Country Land and Business Association	Churches Together in York
Road Haulage Association	Civil Aviation Authority
Scarborough Borough Council (Ecology)	Clifton Moor Business Association
Ainscough Strategic Land	Commercial Estates Group and Hallam Land
North Yorkshire Police and Crime	Management
Commissioner	Confederation of Passenger Transport
Parish Council Group Against Allerton Waste	(Yorkshire)
Incinerator	Countryside Properties (Northern) Ltd
Farming & Wildlife Advisory Group	CRED Ltd (Carbon Reduction)
Constructive Individuals	CSSC Properties Ltd
North Yorkshire Moors Railway	Department for Education
GVA Grimley Ltd	Disabled Persons Advisory Group
Northern Trust	Economic Development Board
Ryedale Voluntary Action	Energy Efficiency Advice Centre
Commercial Boat Operators Association	Equality and Human Rights Commission
Tees Archaeology	EWS
Valuing People Partnership Board	Federation of Residents and Community Associations
BBC Radio York	First/Keolis Transpennine Ltd
Flanagan James Limited	Fitzgerald-Harts Solicitors
Without Walls Partnership	
Cunnane Town Planning	Freight Transport Association Gerald eve
York Cycle Campaign	
Northallerton and District Voluntary Service	Harrogate LA21 Group
Association	Higher York Joint Student Union
CSL Surveys	Housing Corporation Include Us In - York Council for Voluntary
Commercial Development Projects Limited Saint Gobain Glass UK	Service
	Job Centre Plus
The Crown Estate	Joseph Rowntree Foundation
CO2 Sense	Joseph Rowntree Housing Trust
Minsters Rail Campaign Company of Merchant Adventurers of the City	LEAF
of York	Mental Health Forum
Redcar and Cleveland Borough Council	Metro
Walton & Co	Mineral Valuer
North Yorkshire Timber Freight Partnership	National Federation of Bus Users
Ashtenne Asset Management Ltd	North Yorkshire Police
Inland Waterways Association- West Riding	Northern Rail
Branch	Office of Government Commerce
Yorkshire Archaeological Society	Older Citizens Advocacy York
York Diocesan Office	Older People's Assembly
20th Century Society	Parochial Church Council Church of the Holy
Amec	Redeemer

Passenger Transport Network	Yorkshire Energy Partnership
Places for People	Alan Campbell Chartered Architects
Preliminary Planning Professionals Limited	Dringhouses Local History Group
RTPI Yorkshire	York Housing Association
Ryedale Community Planning	Broadacres Housing Association
Ryedale LA21 Group	Linden Homes North
Safer York Partnership	Kildale Estate
Science City York	Forest Holidays
Selby LA21 Group	Bull Balks Frontage Holders
Shepherd Design Group	York Housing Association
Shepherd Group Properties	Thimbleby Estate
Siemens Transportation Systems	National Trust
Tees, East and North Yorkshire Ambulance Service	38 Degrees, Yorkshire Wildlife Trust
Visit York	Farming & Wildlife Advisory Group York Environment Forum (Natural
White Young Green Planning	Environment Sub Group) & Treemendous Yo
WSP Development and Transportation	Brian Bell Carpets Ltd
York & District Citizens Advice Bureau	Arclight
York & District Trade Council	Baysdale Estate/ Burwarton Estates Compar
York and District Trades Union Council	Ltd
York Archaeological and Yorkshire	O`Neill Associates
Architectural Society	Campaign For Real Democracy
York City Centre Churches	Hempland Primary School
York City Centre Ministry Team/York	Nathaniel Lichfield and Partners
Workplace Chaplaincy/One Voice	Niche Design Architects
York City Centre Partnership Ltd	York Gliding Centre Ltd
York Civic Trust	Salvation Army
York Civic Trust	Fulford Battlefield Society
York Coalition of Disabled People	Esk Energy
York District Sports Federation	Yorkshire Water
York Guild of Building	GVA
York Health Services NHS Acute Trust	Haxby & Wigginton Ward Liberal Democrat
York Hospitality Association	Councillors and Haxby & Wigginton Liberal
York Housing Association Ltd	Democrats
York Leisure Partnership	Health and Wellbeing Board
York Mosque	Escrick Church of England Primary School
York Ornithological Club	Fulford Community Orchard
York St John University	Fairness & Equality Board
Yorkshire and the Humber TUC	St Mark's Church Rawcliffe
Yorkshire Business Pride (City Centre	Arcus Consultancy Services Ltd
Partnership)	Sport England
Yorkshire Coast Minerals Association	Royal Mail Group Legal (Real Estate)
Yorkshire Footpath Trust	Ramblers' Association
Safe and Sound Homes	Ramblers Association (York Group)
Gallagher Estates	Barry Denton Chartered Architect

The National Federation of Gypsy Liaison Groups	York & North Yorkshire Chamber of Comm York Navigator Ltd
Scalby Village Trust	Duncombe Park Estate Office
Dunnington Motor Care	
Portakabin Limited	North Yorkshire and Cleveland Coastal For
Shepheard Group Properties Limted	NFU North East
Skelton Village Action Group	York Teaching Hospital NHS Foundation Tr
Simpson York Ltd	Abode Group
•	Ravenswick Estate Company
Huntington Rovers Football Club	Whitkirk Investments Ltd
Fitzpatrick Commercial	DTZ
Friends of the Earth (York and Ryedale)	Brimble, Lea and Partners
CPRE York & Selby Branch	World Heritage Working Group
How Planning LLP	Jacks Coffee Shop
Rapita Systems	Peter Greenwood & Co
Moorland Association	Linden Homes Strategic Land
Jones Lang LaSalle (LaSalle UK Ventures	Arclight
Property)	ID Planning
Salvation Army	Poppleton Junior Football Club
DTZ	Railway Housing Association
Badger Hill Residents Community Group	North Yorkshire Coast Community Partner
Indigo Planning Ltd	The Minster Veterinary Practice
Church Of England Parish Of Huntington,	Rural Solutions
Earswick & New Earswick	
Vale of York Clinical Commissioning Group	Yorkshire Housing Group
Chevin Housing Association	NAM (Nature after Minerals)
NJL Consulting	Urra Estate
Ptarmigan Land Ltd	Earswick Action Group
Stephensons	Sporting Knavesmire
Yorkshire Housing	Elvington Action Group
York Tourism Strategy Steering Group	John Howlett Planning
Henry Boot Development Ltd	York Microlight Centre
St Mary's Parochial Church Council	Joseph Rowntree Foundation
Nixon Homes	Dunnington & Grimston Playing Fields
Country Land & Business Association	Association
Ashfield Holiday Cottages & Touring Caravan Park	RA&QS Committee Of The Governing Body Woodthorpe Community Primary School
Campaign for National Parks	Lifeline
Family Housing Association	DTZ
Georgina Grace Trust	Probation Service
Hares of Snape	KVA Planning Consultancy
John Paul House Design	Fairhurst
-	Langwith Lakes
Rural Action Yorkshire	Probation Service
Sandalwood Gates & Timber Products	Dev Plan (Stewart Ross Associates)
Strensall Conservation Group	Persimmon PLC
Sunshine Day Nursery (York) Ltd	Village Ways

York College	Acaster Selby & Appleton Roebuck Parish Council
Tenet Group LTD	
Little Acorns, New Earswick	Barratt Homes (York) Ltd Local Government Yorkshire and Humber
Lindum York	
Kepwick Estate	National Railway Museum Probation Service
Deloitte Real Estate	
DE Operations North (Catterick Office)	York Housing Association
DPP One Ltd	Cobalt Builders Ltd
Bransdale Estate	ID Planning
SSA Planning Ltd	Cundalls
SSA Planning Limited	Probation Service
Yew Tree Associates	Environment
Johnson Brook	York Marina
North Yorkshire County Council (Head of	Beanland Illingworth
Stronger Communities)	Polly Anna's Nursery
S Harrison Developments Ltd	Elvington Church of England Primary School
I Can Play Tennis Ltd	Skelton and Gilling Estates
Home Builders Federation	ID Planning
Fairhurst	Signet Planning Ltd
Harron Homes	Peter Rayment Design
Friends Of Rawcliffe Meadows	Peel Environments Ltd
Botton Village	Edwardson Associates
England & Lyle	IDAS
LDP Planning	Gerald Eve
Module Partitions	RSPB
Nathaniel Lichfield and Partners	The Planning & Design Partnership
The Knapton & West York Green Belt	Northern Gas Networks
Protection Group	Strutt and Parker LLP
Active York	Indigo Planning Ltd
Neil Beasley Dry Stone Walling	Tees Valley Housing Group aka FABRIK
NTR Planning	Dower Chase/Dower Park Residents Group
York Designer Outlet	DLP Planning Ltd
Joseph Rowntree Foundation	Taylor Wimpey (UK) Ltd
Childcare Sufficiency Group	York College
Indigo Planning Ltd	R Thompson & Son
Biovale Steering Group	Yorkshire Housing
Pegasus Group	Salvation Army
City Of York Hockey Club	Warren House
Rapleys LLP	York Residents` Federation
CLA North	Carecent
Savills	York Bridge Club
Mulgrave Estate	AtoM Design and Building Services
MIND	Compass
Planware Ltd	East Riding of Yorkshire Council
Egton Estate	York Travellers Trust

Linden Homes North & Miller Homes	Forestry Commission
Foss Bank Kennels & Cattery	Friends of St Nicholas Fields
Without Walls (York Economic Partnership	Fulford Friends
Board)	Garden History Society
York Housing Association	Grinkle Park Estate
York Merchant Adventurers Company	Hawnby Estate Office
Warman Homes Ltd	Health & Safety Executive
Richmond Fellowship	Housing Corporation
Quod	Huntington Burial Authority
Scotts Property Ltd	Kyng Properties Ltd
SW Law Solicitors	Longhurst and Havelok Homes
Yacro	Moorside Developments Ltd
Church of the Holy Redeemer Parochial Church Council	National Farmers Union
	National Playing Fields Associations
Travellers Trust	North Yorkshire Fire & Rescue Service
The Osmotherley Society	North Yorkshire Forum for Voluntary
United Utilities Operations Limited	Organisations
Elvington Action Group	North Yorkshire Police
Yorkshire Housing	NYF.VO
The Wendy House Children's Day Nursery	Oakgate Group PLC
Church Commissioners for England	Pike Hills Golf Club
The Church Commissioners	Planning Prospects Ltd
Whitby and District Disablement Action Group	Poppleton Garden Centre
Hackness Estate	Poppleton Ward Residents Association
Spectrum Planning	Powergen Retail Ltd
Arqiva	Ralph Butterfield Primary School
Civil Aviation Authority	Robin Hood's Bay and Fylingdales Village Trust
Waites & Moorey Chartered Architects & Surveyors	Runswick Bay Association
Yorkstories.co.uk	Save Acomb Moor Campaign
AECOM	Showmans Guild of Great Britain
ALCOW	Staff & Residents Of Dunnington Lodge
Banks Development Ltd	Nursing Home
Barratt & David Wilson Homes	Tangerine
Barton Wilmore	TEV Ltd
	The Land and Development Practice
Claveland Industrial Archaeology Society	
Cleveland Industrial Archaeology Society Colton Parish Council	Tower Veterinary Group
	W M Thompson (York Ltd)
Cowling, Swift and Kitchin	Whitby Civic Society
DEFRA	York & North Yorkshire Partnership Unit
Disability Advisory Group English Heritage Yorkshire and the Humber	York Carers Together
Region	York Church of England Parishes
Escrick Village Support Group	York College
Euro Car Parks Ltd	York Deanery Synod
Flatford Ltd	York Lakeside Lodges

York Natural Environment Trust

Yorkshire & The Humber Strategic Health
Authority

Young Farmers Club







Minerals and Waste Joint Plan

Ref: MWJP/I&O.SS/Jan.2015

Dear Sir/Madam,

Minerals and Waste Joint Plan - Supplementary Sites Consultation

North Yorkshire County Council, City of York Council and the North York Moors National Park Authority are working together to produce a Minerals and Waste Joint Plan covering all three planning authority areas. When finalised, the new Plan will help the three authorities take decisions on planning applications for minerals and waste development over the next 15 years. Minerals development includes matters such as quarrying and gas extraction. Waste development includes facilities and sites for waste processing such as recycling and treatment. We are writing to you because you have either responded to previous consultations on minerals and waste policy matters, or the authorities believe you may have an interest in these matters.

Between February and April 2014 we consulted on Issues and Options for the Joint Plan. That consultation included initial information on sites put forward by landowners or developers for future minerals or waste development. In response a small number of additional sites have been put forward for consideration, and revised information for some sites included in the previous consultation has been received. The Supplementary Sites Consultation document has now been produced to provide an opportunity for members of the public and other interested parties to provide comments on the new or revised information. It is emphasised that the inclusion of sites or areas in this consultation does not imply any support by the Authorities for development in these locations as further assessment of them still needs to be undertaken.

The consultation document is available on our website www.northvorks.gov.uk/mwconsult. Copies are also available to view in all libraries, including mobile libraries and at main offices of the three authorities, as well as at district and borough council main offices and the National Park Centres.

The consultation will run for a period of 8 weeks until 13th March 2015 and all responses must be received by 5pm on that day.

In order to help you respond to this consultation the list provided below identifies the locations of new sites included in the consultation and the names of previous sites now subject of revised details. However, please note that previous comments made regarding the sites published in the Issues and Options Consultation in February 2014 will continue to be considered.

Planning Services, North Yorkshire County Council, County Hall, Northallerton, North Yorkshire, DL7 8AH Tel: 01609 780780 Email: mwjointplan@northyorks.gov.uk

City of York Council North York Moors National Park Authority

North Yorkshire County Council

Revised Mineral Sites	
Jackdaw Crag, Stutton	(MJP23)
Barnsdale Bar Quarry, Kirk Smeat	ton (MJP28)
Land Between Sandsend and Sca	rborough
	(MJP34)
Mill Cottages, West Tanfield	(MJP38)
Land west of Scruton	(MJP43)
Land adjacent to former Escrick B	rickworks
2	(MJP55)
New Mineral Sites	
Land west of Kirkby Fleetham	(MJP60)
Land South of Alne Brickworks	(MJP61)
Land at Toft Hill, near Kiplin	(MJP62)

0444504
(WJP01)
y (WJP03)
kworks
(WJP06)
(WJP11)
(WJP19)
(WJP21)

If you have any comments these should preferably be made on the comments form, which is available electronically on the Joint Plan website www.northyorks.gov.uk/mwconsult where it can either be emailed to mwjointplan@northyorks.gov.uk, or downloaded and returned to us using the postal contact details below (no stamp is required).

Freepost RTKH-ZLEU-GAUT
Minerals and Waste Joint Plan Team
Planning Services
Business and Environmental Services
North Yorkshire County Council
County Hall
NORTHALLERTON
DL7 8AH

Following the close of this consultation the next stage in the preparation of the Plan will be Preferred Options. It is anticipated that this is likely to take place in summer 2015. Further information about the Minerals and Waste Joint Plan, including a summary of responses received to the earlier consultations, are available on our website www.northyorks.gov.uk/mwjointplan.

Alternatively, if you would like to speak to someone in any of the authorities please use the contact details below.

Yours faithfully

Plans and Technical Services Team Leader, North Yorkshire County Council

On behalf of: City of York Council – Rebecca Harrison – 01904 551667 North York Moors National Park Authority – Caroline Skelly - 01439 772700

North Yorkshire County Council - Minerals and Waste Policy - 01609 780780

Appendix 4C: Deposit Locations (Supplementary Sites Consultation) Where to see the Minerals and Waste Joint Plan

The Supplementary Sites Consultation can be viewed on the web site: www.northyorks.gov.uk/mwconsult

The document is also available for inspection at the following locations during their normal opening times:

Craven District

Council Offices:

 Craven District Council, 1 Belle Vue Square, Broughton Road, Skipton, BD23 1FJ. Tel: 01729 700600

Libraries and Information Centres:

- . Bentham Library Main Street, High Bentham, Lancaster, LA2 7JU.
- · Crosshills Library, Main Street, Crosshills, Keighley, BD20 8TQ.
- Embsay Library, The Institute, Main Street, Embsay-with-Eastby, Skipton, BD23 6RE.
- · Gargrave Library, Gargrave village hall, West Street, Gargrave, Skipton, BD23 3RD
- · Grassington Library, Garrs Lane, Grassington, Skipton, BD23 5AA.
- Ingleton Library, Main Street, Ingleton, Carnforth, Lancaster, LA6 3HG.
- · Settle Library, 4 High Street, Settle, BD24 9EX.
- · Skipton Library, High Street, Skipton, BD23 1JX.

Hambleton District

Council Offices:

Hambleton District Council, Civic Centre, Stone Cross, Northallerton, DL6 2UU. Tel: 0845
 1211 555

Libraries and Information Centres:

- Bedale Library, Bedale Hall. Bedale, DL8 1AA. Tel:
- · Easingwold Library, Market Place, Easingwold, York, YO6 3AN.
- Great Ayton Library, 105b High Street, Great Ayton, Middlesbrough, TS9 6NB.
- Northallerton Library, 1 Thirsk Road, Northallerton, DL6 1PT.
- · Stokesley Library, Town Close, Manor Road, Stokesley, Middlesbrough, TS9 5DH.
- Thirsk Library, Finkle Street, Thirsk, YO7 1DA. Tel: 01845 522268

Harrogate Borough

Council Offices:

 Harrogate Borough Council, Council Offices, Crescent Gardens, Harrogate, HG1 2SG. Tel: 01423 500600

Libraries and Information Centres:

- · Bilton Library, Bilton Lane, Harrogate, HG1 3DT.
- Boroughbridge Library, 17 St James Square, Boroughbridge, YO5 9AR.
- Harrogate Library, Victoria Avenue, Harrogate, HG1 1EG.
- Knaresborough Library, Market Place, Knaresborough, HG5 8AG.
- Masham Community Library, Mashamshire Community Office, Little Market Place, Masham, HG4 4DY.
- Pateley Bridge Library, 28 High Street, Pateley Bridge, Harrogate, HG3 5JU.
- Ripon Library, The Arcade, Ripon, HG4 1AG.
- Starbeck Library, 68A High Street, Starbeck, Harrogate, HG2 7LW

Richmondshire District

Council Offices:

Richmondshire District Council, Swale House, Frenchgate, DL10 4JE. Tel: 01748 829100

Libraries and Information Centres:

- · Catterick Garrison Library, Gough Road, Catterick Garrison, DL9 3EL.
- Colburn Library, The Broadway, Colburn, Catterick Garrison, Catterick. DL9 4RF.
- Hawes Library, The Neukin Market Place, Hawes, DL8 3RA.
- Leyburn Library, Thornborough Hall, Leyburn, DL8 5AB.
- · Richmond Library, Queen's Road Richmond, DL10 4AE.

Ryedale District

Council Offices:

. Ryedale District Council, Ryedale House, Malton, YO17 7HH. Tel: 01653 600666

Libraries and Information Centres:

- Helmsley Library, Town Hall, Helmsley, York, YO62 5BL. Tel: 01439 770619
- Kirkbymoorside Library, Church House, 7 Martet Place, Kirkbymoorside, York, YO6 6AT.
- Malton Library, St. Michael Street, Malton, YO17 7LJ.
- · Norton Library, Commercial Centre, Norton , Malton, YO17 9ES,
- Pickering Library, The Ropery, Pickering, North Yorkshire, YO18 8DY.

North York Moors National Park (including part of Redcar and Cleveland)

Council Offices:

- North York Moors National Park Authority offices, The Old Vicarage, Bondgate, Helmsley, YOR2 5RP
- The Moors National Park Centre, Lodge Lane, Danby, Whitby, YO21 2NB
- Sutton Bank National Park Centre, Sutton Bank, Thirsk, YO7 2EH

Libraries and Information Centres:

- · Guisborough Library, 90 Westgate, Guisborough, TS14 6AP
- · Loftus Library, Hall Grounds, Loftus, Saltburn, TS13 4HJ

Scarborough Borough

Council Offices:

 Scarborough Borough Council, Town Hall, St Nicholas Street, Scarborough, YO11 2HG. Tel: 01723 232323

Libraries and Information Centres:

- Derwent Valley Bridge Community Library, 3 Pickering Road, West Ayton, Scarborough, YO13 9JE.
- · Eastfield Library, High Street, Scarborough, YO11 3LL.
- Scalby Library, 450 Scalby Road, ewby, Scarborough, YO12 6EE.
- Scarborough Library, Vernon Road, Scarborough, YO11 2NN. Tel:
- · Whitby Library, Windsor Terrace, Whitby, YO2 1ET.
- Filey Library, Station Avenue, Filey, YO14 9AE.

Selby District

Council Offices:

Selby District Council, Portholme Road, Selby, YO8 4SB. Tel: 01757 705101

Libraries and Information Centres:

- Selby Library, 52 Micklegate, Selby, YO8 4EQ.
- Barlby Library, Howden Rd, Barlby, Selby, YO8 5JE.
- Sherburn-In-Elmet Library, Finkle Hill, Sherburn-In-Elmet, West Yorkshire LS25 6AE.
- Tadcaster Library, Station Road, Tadcaster, LS24 9JG.

City of York

Council Offices:

· West Offices, Station Rise, York, YO1 6GA

Libraries and Information Centres:

- · Acomb library, Front Street, York, Y024 3BZ
- Bishopthorpe Library, Main Street, York, YO23 2RB
- Clifton Explore Library, Rawcliffe Lane, York, YO30 5SJ
- Copmanthorpe Library, Village Centre, Main Street, York, YO23 3SU
- Dringhouses Library, Tadcaster Road, York, YO24 1LR

- Dunnington Library, The Reading Room, Church Street, York, YO19 5PW
- · Fulford Library, St Oswald's CE School, Heslington Lane, York, YO10 4LX
- Haxby Explore Library, Station Road, York, YO32 3LT
- · Huntington Library, Garth Road, York, YO32 9QJ
- Mobile library
- New Earswick Library, Hawthorn Terrace, New Earswick Children's Centre, York, YO32 4BY
- · Poppleton Library, The Village, York, YO26 6JT
- Rowntree Park Reading Cafe, Rowntree Park Lodge, Richardson Street, York, YO23 1JU
- Strensall Library, 19 The Village, York, YO32 5XS
- · Sycamore House Reading Cafe, 30 Clarence Street, York, YO31 7EW
- Tang Hall Explore Library, Fifth Avenue, York, YO31 0PR
- · York Explore Library, Library Square, York, YO1 7DS

Appendix 4D

Press release issued on NYCC website 14/01/2105

Views sought on sites for quarrying and waste management

Published: 14 January 2015

North Yorkshire County Council, City of York Council and the North York Moors National Park Authority are seeking views on possible new sites for quarrying and waste management.

The consultation is part of work taking place to prepare a new local plan for minerals and waste across the three authorities. The latest consultation includes details of new sites under consideration, as well as updated information for some sites on which initial consultation took place in spring 2014.

"We would urge people to give their views about possible sites for development we have outlined as part of the work to put together a new local plan for minerals and waste," said County Councillor Gareth Dadd, executive member for planning services. "It is really important that as many people as possible get involved at these early stages and tell us what they think. The responses we receive will help us shape the future policy for making tough decisions on minerals and waste planning applications."

The consultation documents can be viewed at all public libraries in North Yorkshire, at main council offices or on our website.

The deadline for comments is 13 March 2015.

This page was last updated on 14 January 2015

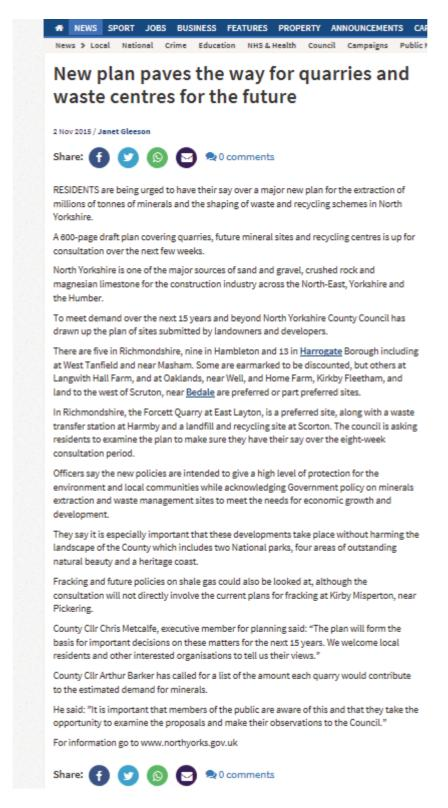
Appendix 4E- Supplementary Sites Consultation- List of Respondents

Responden t Number	Name
126	Ribble Valley Borough Council
2774	North East Lincolnshire Council
2767	South Tyneside Council
306	Redcar & Cleveland Council
95	Doncaster Metropolitan Borough Council
92	Durham County Council
3436	Jefferson Consulting Limited
330	Harrogate Borough Council
286	Scarborough Borough Council
3435	Ramblers' Association
2215	CPRE (Hambleton Branch)
2192	Local Access Forum
1284	East Yorkshire Regionally Important Geological Sites
1114	Woodland Trust
294	Canal & River Trust
128	Yorkshire Wildlife Trust
113	Howardian Hills AONB
2183	Fitzwilliam (Malton) Estates
1577	Lafarge Tarmac
252	York Potash
57	Plasmor Ltd
2310	Commercial Boat Operators Association
1096	Nether Poppleton Parish Council
948	West Tanfield Parish Council
836	Scruton Parish Council
816	Riccall Parish Council

770	Masham, Burton on Yore, Ellington High and Low and Swinton with Wathermarske Parish Council
609	Heslington Parish Council
537	Escrick Parish Council
527	Eggborough Parish Council
518	Easingwold Town Council
457	Burton Salmon Parish Council
433	Bolton Percy, Colton & Steeton Parish Council
378	Aislaby Parish Council
377	Aiskew and Leeming Bar Parish Council
1097	Rufforth and Knapton Parish Council
3035	Northern Upland Chain Local Nature Partnership
1111	The Coal Authority
121	Environment Agency
122	Fundish United
120	English Heritage
114	Ministry of Defence
112	Highways Agency
327	United Utilities
61	National Grid Gas and Electric

In addition to those respondents above 285 Individuals responded to the consultation

The Northern Echo



http://www.thenorthernecho.co.uk/news/13930900.New_plan_paves_the_way_for_quarries_and_waste_centres_for_the_future/

Appendix 5 B: List of Consultees

Appoint A Di Liet et Concument
City of York Waste Management
Flood Management Officer
Harrogate Sustainability Group
MWDF Members Working Group
NYCC Economic Development Unit
NYCC Education
NYCC Highways
NYCC Highways
NYCC Historic Environment Team
****Internal Post****
NYCC- Natural Environment Team
NYCC Planning DC (all DC officers)
NYCC Policy Performance and
Partnership Unit
NYCC PRoW
NYCC- WACS Development and
Outreach Team
NYCC Waste Management
Waste Operator
Waste Operator
Waste Operator
Waste Operator
vvuste operator
Betteras Hill Quarry
G Crow
A Reynard
A&A Skip Hire
A1 Skip Hire
AB AGRI Ltd
Aggregate Industries
Allerton Park Estate
Amey Cespa Ltd (Allerton Waste
Recovery Park)
Andy's Motor Spares
Anytime Waste Transfer Ltd
Architectural Stone Supplies
Bailey Skip Hire Barton Willmore LLP on behalf of Egdon
Resources (UK) Limited
Barton Wilmore representing Peel
Environmental Management (UK) Ltd &
North Selby Mine Waste Management
Ltd
Bean Sheaf Garage
Bedale Skip Hire
BHP Crushing and Screening
Biffa UK Waste Management Ltd
Biker Wenwaste Ltd
Block Stone Ltd
Bradley Brothers British Aggregates Association
British Aggregates Association
British Cyroum
British Marina Aggregate Bradusers
British Marine Aggregate Producers
Association
Brompton Autos

Brompton Ventures Ltd
C Addyman
C F Harris Ltd
C. Clarkson & Son
CEMEX
Chas Long & Son (Aggregates) Ltd
Clarke Plant Hire & Contractors
Clarke's Environmental Ltd
Cleartop Ltd
Cleveland Potash
Coastal Breakers
Composite Energy Ltd
Cook & Son (Sand Suppliers) Ltd
Cropton Lane Quarry
CW Skips Ltd
D Green & Sons (Greens of Skipton)
D M Richardson
Dalkia Bio Energy Ltd
Dart Energy (Europe) Ltd
David L Walker Limited
Donarbon Ltd
Drax Power Ltd
Earthstrip Waste Disposal
Ebor Skip Hire
Ecoplas
Eggborough Power Ltd
ENERG Group
Environmental Services Association
Escrick Environmental Services
FCC Environment
FCC Environment FD Todd & Sons Ltd
FCC Environment FD Todd & Sons Ltd Fenstone Minerals Ltd
FCC Environment FD Todd & Sons Ltd Fenstone Minerals Ltd Fitzwilliam (Malton) Estates
FCC Environment FD Todd & Sons Ltd Fenstone Minerals Ltd Fitzwilliam (Malton) Estates Folkton Wold Quarry Ltd
FCC Environment FD Todd & Sons Ltd Fenstone Minerals Ltd Fitzwilliam (Malton) Estates Folkton Wold Quarry Ltd Genta Environmental Ltd
FCC Environment FD Todd & Sons Ltd Fenstone Minerals Ltd Fitzwilliam (Malton) Estates Folkton Wold Quarry Ltd Genta Environmental Ltd Green Bank Farm Quarry
FCC Environment FD Todd & Sons Ltd Fenstone Minerals Ltd Fitzwilliam (Malton) Estates Folkton Wold Quarry Ltd Genta Environmental Ltd Green Bank Farm Quarry Greystones Aggregates and Recycling
FCC Environment FD Todd & Sons Ltd Fenstone Minerals Ltd Fitzwilliam (Malton) Estates Folkton Wold Quarry Ltd Genta Environmental Ltd Green Bank Farm Quarry Greystones Aggregates and Recycling Gwilliam Recycling
FCC Environment FD Todd & Sons Ltd Fenstone Minerals Ltd Fitzwilliam (Malton) Estates Folkton Wold Quarry Ltd Genta Environmental Ltd Green Bank Farm Quarry Greystones Aggregates and Recycling Gwilliam Recycling HACS Ltd
FCC Environment FD Todd & Sons Ltd Fenstone Minerals Ltd Fitzwilliam (Malton) Estates Folkton Wold Quarry Ltd Genta Environmental Ltd Green Bank Farm Quarry Greystones Aggregates and Recycling Gwilliam Recycling HACS Ltd Hall Construction Services Ltd
FCC Environment FD Todd & Sons Ltd Fenstone Minerals Ltd Fitzwilliam (Malton) Estates Folkton Wold Quarry Ltd Genta Environmental Ltd Green Bank Farm Quarry Greystones Aggregates and Recycling Gwilliam Recycling HACS Ltd Hall Construction Services Ltd Hanson UK
FCC Environment FD Todd & Sons Ltd Fenstone Minerals Ltd Fitzwilliam (Malton) Estates Folkton Wold Quarry Ltd Genta Environmental Ltd Green Bank Farm Quarry Greystones Aggregates and Recycling Gwilliam Recycling HACS Ltd Hall Construction Services Ltd Hanson UK Harpers Waste Management Ltd
FCC Environment FD Todd & Sons Ltd Fenstone Minerals Ltd Fitzwilliam (Malton) Estates Folkton Wold Quarry Ltd Genta Environmental Ltd Green Bank Farm Quarry Greystones Aggregates and Recycling Gwilliam Recycling HACS Ltd Hall Construction Services Ltd Hanson UK Harpers Waste Management Ltd Harrogate Vehicle Recycle
FCC Environment FD Todd & Sons Ltd Fenstone Minerals Ltd Fitzwilliam (Malton) Estates Folkton Wold Quarry Ltd Genta Environmental Ltd Green Bank Farm Quarry Greystones Aggregates and Recycling Gwilliam Recycling HACS Ltd Hall Construction Services Ltd Hanson UK Harpers Waste Management Ltd Harrogate Vehicle Recycle Hendersons of Selby Ltd
FCC Environment FD Todd & Sons Ltd Fenstone Minerals Ltd Fitzwilliam (Malton) Estates Folkton Wold Quarry Ltd Genta Environmental Ltd Green Bank Farm Quarry Greystones Aggregates and Recycling Gwilliam Recycling HACS Ltd Hall Construction Services Ltd Hanson UK Harpers Waste Management Ltd Harrogate Vehicle Recycle Hendersons of Selby Ltd Infinis
FCC Environment FD Todd & Sons Ltd Fenstone Minerals Ltd Fitzwilliam (Malton) Estates Folkton Wold Quarry Ltd Genta Environmental Ltd Green Bank Farm Quarry Greystones Aggregates and Recycling Gwilliam Recycling HACS Ltd Hall Construction Services Ltd Hanson UK Harpers Waste Management Ltd Harrogate Vehicle Recycle Hendersons of Selby Ltd Infinis Institute of Quarrying
FCC Environment FD Todd & Sons Ltd Fenstone Minerals Ltd Fitzwilliam (Malton) Estates Folkton Wold Quarry Ltd Genta Environmental Ltd Green Bank Farm Quarry Greystones Aggregates and Recycling Gwilliam Recycling HACS Ltd Hall Construction Services Ltd Hanson UK Harpers Waste Management Ltd Harrogate Vehicle Recycle Hendersons of Selby Ltd Infinis Institute of Quarrying Jubilee Mills Ltd
FCC Environment FD Todd & Sons Ltd Fenstone Minerals Ltd Fitzwilliam (Malton) Estates Folkton Wold Quarry Ltd Genta Environmental Ltd Green Bank Farm Quarry Greystones Aggregates and Recycling Gwilliam Recycling HACS Ltd Hall Construction Services Ltd Hanson UK Harpers Waste Management Ltd Harrogate Vehicle Recycle Hendersons of Selby Ltd Infinis Institute of Quarrying Jubilee Mills Ltd K & D Skip Hire & Waste Management
FCC Environment FD Todd & Sons Ltd Fenstone Minerals Ltd Fitzwilliam (Malton) Estates Folkton Wold Quarry Ltd Genta Environmental Ltd Green Bank Farm Quarry Greystones Aggregates and Recycling Gwilliam Recycling HACS Ltd Hall Construction Services Ltd Hanson UK Harpers Waste Management Ltd Harrogate Vehicle Recycle Hendersons of Selby Ltd Infinis Institute of Quarrying Jubilee Mills Ltd K & D Skip Hire & Waste Management Ltd
FCC Environment FD Todd & Sons Ltd Fenstone Minerals Ltd Fitzwilliam (Malton) Estates Folkton Wold Quarry Ltd Genta Environmental Ltd Green Bank Farm Quarry Greystones Aggregates and Recycling Gwilliam Recycling HACS Ltd Hall Construction Services Ltd Hanson UK Harpers Waste Management Ltd Harrogate Vehicle Recycle Hendersons of Selby Ltd Infinis Institute of Quarrying Jubilee Mills Ltd K & D Skip Hire & Waste Management Ltd KA Anderson Metal Recyclers Ltd
FCC Environment FD Todd & Sons Ltd Fenstone Minerals Ltd Fitzwilliam (Malton) Estates Folkton Wold Quarry Ltd Genta Environmental Ltd Green Bank Farm Quarry Greystones Aggregates and Recycling Gwilliam Recycling HACS Ltd Hall Construction Services Ltd Hanson UK Harpers Waste Management Ltd Harrogate Vehicle Recycle Hendersons of Selby Ltd Infinis Institute of Quarrying Jubilee Mills Ltd K & D Skip Hire & Waste Management Ltd KA Anderson Metal Recyclers Ltd Kingspan Insulation Ltd
FCC Environment FD Todd & Sons Ltd Fenstone Minerals Ltd Fitzwilliam (Malton) Estates Folkton Wold Quarry Ltd Genta Environmental Ltd Green Bank Farm Quarry Greystones Aggregates and Recycling Gwilliam Recycling HACS Ltd Hall Construction Services Ltd Hanson UK Harpers Waste Management Ltd Harrogate Vehicle Recycle Hendersons of Selby Ltd Infinis Institute of Quarrying Jubilee Mills Ltd K & D Skip Hire & Waste Management Ltd KA Anderson Metal Recyclers Ltd Kingspan Insulation Ltd KMR Skip Hire Ltd
FCC Environment FD Todd & Sons Ltd Fenstone Minerals Ltd Fitzwilliam (Malton) Estates Folkton Wold Quarry Ltd Genta Environmental Ltd Green Bank Farm Quarry Greystones Aggregates and Recycling Gwilliam Recycling HACS Ltd Hall Construction Services Ltd Hanson UK Harpers Waste Management Ltd Harrogate Vehicle Recycle Hendersons of Selby Ltd Infinis Institute of Quarrying Jubilee Mills Ltd K & D Skip Hire & Waste Management Ltd KA Anderson Metal Recyclers Ltd Kingspan Insulation Ltd KMR Skip Hire Ltd L Clancey & Sons
FCC Environment FD Todd & Sons Ltd Fenstone Minerals Ltd Fitzwilliam (Malton) Estates Folkton Wold Quarry Ltd Genta Environmental Ltd Green Bank Farm Quarry Greystones Aggregates and Recycling Gwilliam Recycling HACS Ltd Hall Construction Services Ltd Hanson UK Harpers Waste Management Ltd Harrogate Vehicle Recycle Hendersons of Selby Ltd Infinis Institute of Quarrying Jubilee Mills Ltd K & D Skip Hire & Waste Management Ltd KA Anderson Metal Recyclers Ltd Kingspan Insulation Ltd KMR Skip Hire Ltd L Clancey & Sons Lafarge Tarmac
FCC Environment FD Todd & Sons Ltd Fenstone Minerals Ltd Fitzwilliam (Malton) Estates Folkton Wold Quarry Ltd Genta Environmental Ltd Green Bank Farm Quarry Greystones Aggregates and Recycling Gwilliam Recycling HACS Ltd Hall Construction Services Ltd Hanson UK Harpers Waste Management Ltd Harrogate Vehicle Recycle Hendersons of Selby Ltd Infinis Institute of Quarrying Jubilee Mills Ltd K & D Skip Hire & Waste Management Ltd KA Anderson Metal Recyclers Ltd Kingspan Insulation Ltd KMR Skip Hire Ltd L Clancey & Sons Lafarge Tarmac LafargeTarmac
FCC Environment FD Todd & Sons Ltd Fenstone Minerals Ltd Fitzwilliam (Malton) Estates Folkton Wold Quarry Ltd Genta Environmental Ltd Green Bank Farm Quarry Greystones Aggregates and Recycling Gwilliam Recycling HACS Ltd Hall Construction Services Ltd Hanson UK Harpers Waste Management Ltd Harrogate Vehicle Recycle Hendersons of Selby Ltd Infinis Institute of Quarrying Jubilee Mills Ltd K & D Skip Hire & Waste Management Ltd KA Anderson Metal Recyclers Ltd Kingspan Insulation Ltd KMR Skip Hire Ltd L Clancey & Sons Lafarge Tarmac LafargeTarmac Land Engineering Services
FCC Environment FD Todd & Sons Ltd Fenstone Minerals Ltd Fitzwilliam (Malton) Estates Folkton Wold Quarry Ltd Genta Environmental Ltd Green Bank Farm Quarry Greystones Aggregates and Recycling Gwilliam Recycling HACS Ltd Hall Construction Services Ltd Hanson UK Harpers Waste Management Ltd Harrogate Vehicle Recycle Hendersons of Selby Ltd Infinis Institute of Quarrying Jubilee Mills Ltd K & D Skip Hire & Waste Management Ltd KA Anderson Metal Recyclers Ltd Kingspan Insulation Ltd KMR Skip Hire Ltd L Clancey & Sons Lafarge Tarmac LafargeTarmac

Littlethorpe Potteries	Taperell Environmental
Lytag Ltd	Tarn Moor Memorial Woodland
M Metcalfe and Sons	The Potter Group Ltd
Mallorys Motors	Third Energy Limited
Martins Of York	Thorne Environmental
Mercer & Challis	UK Coal Operations Ltd
Micro-Metalsmiths Ltd	UK Waste Management Ltd
Minerals Products Association	Van Werven UK Ltd
Mone Brothers Excavations Ltd	Vellco Tyre Control
Moorland Energy Ltd	Viking Gas
Morgan Autospares	W Clifford Watts & Co Ltd
Morley Bros	W Dale & Son Ltd
Morris & Co	W Norths (PV) Ltd
Mosley Waste Management	Wagstaff TWM Ltd
Moverley Demolition and Skip Hire	
Mr BT Neal & Mr JP Skaife	Wentvalley Aggregates
	Wharton Skips
Mr P Barker	Whitby Salvage
Murray Brown & Son	White Quarry Farm
Mytum & Selby Waste Management Ltd	Whites Recycling Solutions Ltd
New Earth Solutions Ltd	Wintringham Estate
Newgen Recycling Ltd	WRAP
NF Seymour and Son	Wright Construction
Oak City Ltd	Wrights of Crockey Hill Ltd
Oakley Plant Ltd	York Handmade Brick Co.
Owen Environmental Services	York Potash
P Farrow & Sons Ltd	York Recycling Ltd
Peacock & Smith (on behalf of J & L Pigg	Yorks and North Yorkshire Waste
& Sons)	Partnership
Peacock Brothers	Yorkshire Mineral Company
Peel Environmental Limited	Yorwaste Ltd
Pigotts Autos	20th Century Society
Plasmor Ltd	3Ps People Promoting Participation
Porkys Auto Spares	Accent Group
R & I Heugh	Adobe Group
R & J Farrow	Age UK (Scarborough)
R Elliott Associates Ltd	Age UK York
RB Market Traders Ltd	Ainscough Strategic Land
Ripon Car and Commercial Spares	Amec
Ripon Recycling Ltd	Archdeacon of York
Ryedale Skip Hire	Arriva Yorkshire
-	
S Calvert & Sons	Ashtenne Asset Management Ltd
Savills	Autohorn
Savills	Aviva
Savills (L&P) Ltd	Barton Wilmore representing Church
Scottish and Southern Plc	Commissioners for England
Sedalcol	BBC Radio York
Settle Coal Company Ltd	Beck Developments
Sherburn Stone Co. Ltd	Bellway Homes Ltd
Sibelco	BEST (Bentham: An Environmentally
Silica and Moulding Sands Association	Sustainable Town)
(SAMSA)	Biovale Steering Group
Sita	Bishop of Selby (Diocese of York)
Smiths Metals	Boroughbridge & District Chamber of
Stobart Biomass Products Limited	Trade
Stone Federation GB	British Geological Survey
Stubbs, Raine & Dennison	Broadacres
Tadcaster Building Limestone	Broadacres Housing Association
Tancred Gravel Company	Buckley Burnett Limited

Campaign for Real Ale	Her Majesty's Courts Service
Campaign for Real Ale	Higher York Joint Student Union
Church of the Holy Redeemer Parochial	Home Energy Advice
Church Council	Home Housing Association
Churches Together in York	Hourigan Conelly
City of York Labour Party	IDAS
Civil Aviation Authority	Include Us In - York Council for
Clifton Moor Business Association	Voluntary Service
CO2 Sense	Inland Waterways Association- West
Commercial Boat Operators Association	Riding Branch
Commercial Development Projects	Job Centre Plus
Limited	John Smith & Sons Ltd
Commercial Estates Group and Hallam	Joseph Rowntree Foundation
Land Management	Joseph Rowntree Housing Trust
Company of Merchant Adventurers of	LEAF
the City of York	Leeds Bradford International Airport
Confederation of British Industry	Leeds City Region LEP
Confederation of Passenger Transport	Local Government Yorkshire and
(Yorkshire)	Humber
Confederation of UK Coal Producers	Mental Health Forum
(CoalPro)	Metro
Constructive Individuals	Mineral Valuer North Office
Council for National Parks	Minsters Rail Campaign
Country Land & Business Association	Moorland Association
Country Land and Business Association	National Federation of Bus Users
Countryside Properties (Northern) Ltd	National Museum of Science & Industry
CRED Ltd (Carbon Reduction)	National Offender Management Service
Crosby Homes	North and East Yorkshire Ecological Data
CSL Surveys	Centre
CSSC Properties Ltd	North Yorkshire and Cleveland Coastal
Cunnane Town Planning	Forum
DEFRA	North Yorkshire Coast Community
Disability Advisory Group	Partnership
Disabled Persons Advisory Group	North Yorkshire County Council (Head of
Economic Development Board	Stronger Communities)
Energy Efficiency Advice Centre	North Yorkshire Fire and Rescue Service
Equality and Human Rights Commission	North Yorkshire Moors Railway
Esk Energy	North Yorkshire Police
EWS	North Yorkshire Police
Fairness & Equality Board	North Yorkshire Police and Crime
Farming & Wildlife Advisory Group	Commissioner
Federation of Residents and Community	North Yorkshire Sport
Associations	North Yorkshire Timber Freight
Federation of Small Businesses	Partnership
First/Keolis Transpennine Ltd	Northallerton and District Voluntary
Fitzgerald-Harts Solicitors	Service Association
Flanagan James Limited	Northern Rail
Forestry Commission	Northern Trust
Freight Transport Association	NYF.VO
Gerald eve	Older Citizens Advocacy York
GVA Grimley Ltd	Older People's Assembly
Hambleton District Council - Rural	Parish Council Group Against Allerton
Housing Enabler	Waste Incinerator
Hambleton Local Strategic Partnership	Parochial Church Council Church of the
Harrogate Borough Council (Ecology)	Holy Redeemer
Harrogate LA21 Group	Passenger Transport Network
Harrogate Local Strategic Partnership	Pickering Civic Society
Healthy City Board	Places for People

	F
Pocklington and Wolds Gateway	White Young Green Planning
Partnership	Without Walls (York Economic
Preliminary Planning Professionals	Partnership Board)
Limited	Without Walls Partnership
Redcar & Cleveland Partnership	WSP Development and Transportation
Redcar and Cleveland Borough Council	York & District Citizens Advice Bureau
Redcar and Cleveland Borough Council	York & District Citizens Advice Bureau
(Neighbourhoods)	York & District Citizens Advice Bureau
Redcar and Cleveland Voluntary	York & District Trade Council
Development Agency	York & North Yorkshire Chamber of
Richmondshire Local Strategic	Commerce
Partnership	York and District Trades Union Council
Road Haulage Association	York Archaeological and Yorkshire
Royal Institute of Chartered Surveyors	Architectural Society
RSPB	York Archaeological Forum
RTPI Yorkshire	York Blind & Partially Sighted Society
Rural Action Yorkshire	York Church of England Parishes
Rural Development Commission	York City Centre Churches
Rural Housing Enabler (Scarborough)	York City Centre Ministry Team/York
Ryedale Community Planning	Workplace Chaplaincy/One Voice
Ryedale LA21 Group	York City Centre Partnership Ltd
Ryedale Local Strategic Partnership	York Civic Trust
Ryedale Voluntary Action	York Coalition of Disabled People
Safer York Partnership	York Council for Voluntary Service
Safer York Partnership	York Cycle Campaign
Saint Gobain Glass UK	York Diocesan Office
Scarborough Borough Council (Ecology)	York District Sports Federation
Scarborough LA21 Group	York Guild of Building
Scarborough Local Strategic Partnership	York Health Services NHS Acute Trust
Selby LA21 Group	York Hospitality Association
Selby Local Strategic Partnership	York Hospitals NHS Trust
Settle Freight Quality Partnership	York Housing Association
Shepherd Design Group	York Housing Association
Shepherd Group Properties	York Housing Association Ltd
Siemens Transportation Systems	York in Transition
Sport England	York Independant Living Network
St Mary's Parochial Church Council	York Leisure Partnership
Stephensons Estate Agents	York Mosque
Tees Archaeology	York Open Planning Forum
Tees Valley Rural Community Council	York Ornithological Club
Tees, East and North Yorkshire	York Professional Initiative
Ambulance Service	York Property Forum
The Crown Estate	York Racial Equality Network
The Helmsley Group Ltd	York St John University
The Home Builders' Federation	York Teaching Hospital NHS Foundation
The Leeds, York and North Yorkshire	Trust
Chamber of Commerce	York, North Yorkshire and East Riding
The Strickland Estate	Local Enterprise Partnership (YNYER
Travellers Trust	LEP)
Vale of York Clinical Commissioning	York-Heworth Congregation of Jehovah's
Group	Witnesses
Valuing People Partnership Board	Yorkshire Agricultural Society
Visit York	Yorkshire and the Humber TUC
Walton & Co	Yorkshire Archaeological Society
Welcome to Yorkshire	Yorkshire Business Pride (City Centre
Whitby and District Disablement Action	Partnership)
Group	Yorkshire Coast Minerals Association
Whitby Civic Society	Yorkshire Footpath Trust
WITHLE SOCIETY	TOTASHITE TOOLPAUT TRUSL

Yorkshire Housing	Low Dinsdale Parish Council
Yorkshire Housing	Maltby Parish Council
Young Farmers Club	Micklefield Parish Council
Rawcliffe Parish Council	Middleton St George Parish Council
Aberford Parish Council	Moss & District Parish Council
Addingham Parish Council	Neasham Parish Council
Airmyn Parish Council	Newsholme and Paythorne Parish
Aislaby and Newsham Parish Council	Council
Arthington Parish Council	Newton on Derwent Parish Council
Asselby Parish Council	Norton Parish Council
Barforth Parish Council	Nunthorpe Parish Council
Barmby on the Marsh Parish Council	Ovington Parish Council
Barningham Parish Council	Piercebridge Parish Council
Barnoldswick Parish Council	Pollington Parish Council
	Pool-in-Wharfedale Parish Council
Bempton Parish Council Bowes Parish Council	Shadwell Parish Council
	Silsden Parish Council
Bracewell & Brogden Parish Meeting	Skirpenbeck Parish Council
Bramham cum Ogelthorpe Parish Council	-
Bubwith Parish Council	Sledmere Parish Council
Bugthorpe Parish Council	Snaith and Cowick Parish Council Stainton & Thornton Parish Council
Burton Fleming Parish Council	
Cantsfield Parish Meeting	Stamford Bridge Parish Council Steeton With Eastburn Parish Council
Catton Parish Council	
Collingham-with-Linton Parish Council	Sutton upon Derwent Parish Council
Cottingham Parish Council	Sykehouse Parish Council
Darrington Parish Council	Tatham Parish Council
Earby Parish Council	Thorp Arch Parish Council
East Cottingwith Parish Council	Thorpe Audlin Parish Council
East Keswick Parish Council	Thwing and Octon Parish Council
Ellerton and Aughton Parish Council	Upton & North Elmsall Parish Council
Fimber Parish Council	Walton Parish Council
Fridaythorpe Parish Council	Wennington Parish Council
Gainford and Langton Parish Council	Wetherby Parish Council
Gilmonby Parish Council	Wold Newton Parish Council
Gisburn Parish Council	Wressle Parish Council
Gowdall Parish Council	Wycliffe with Thorpe Parish Council
Grindale Parish Council	Yarm Town Council
Harewood Parish Council	Cottam Parish Council (Adj)
High Coniscliffe Parish Council	York Hospitals NHS Foundation Trust
Hilton Parish Council	Civil Aviation Authority
Holtby Parish Council	Cleveland Fire and Rescue Service
Hope and Scargill Parish Council	Cleveland Police
Horton Parish Council	Defence Estates
Huggate Parish Council	DEFRA
Hurworth Parish Council	Department for Business Innovation and
Hutton Magna Parish Council	Skills
Ilkley Parish Council	Department for Transport
Ingleby Barwick Town Council	Environment Agency
Ireby and Leck Parish Council	Health and Safety Executive
Kelbrook and Sough Parish Council	Health and Wellbeing Board- North
Kirby Underdale Parish Council	Yorkshire
Kirklevington and Castle Leavington	Highways England
Parish Council	Historic England
Laneshaw Bridge Parish Council	Homes and Communities Agency
Ledsham Parish Council	Local Government Yorkshire and
Long Newton Parish Council	Humber
Low Coniscliffe & Merrybent Parish	Ministry of Defence
Council	Mobile Operators Association

National Health Service Commissioning	
Board	
Natural England	
Network Rail	
NHS Clinical Commissioning Group - Vale	ڌ
of York	
NHS Clinical Commissioning Group-	
Airedale, Wharfedale and Craven	
NHS Clinical Commissioning Group-	
Cumbria	
NHS Clinical Commissioning Group-	
Hambleton, Richmondshire and Whitby	
NHS Clinical Commissioning Group-	
Harrogate and Rural	
NHS Clinical Commissioning Group-	
Scarborough and Ryedale	
NHS England- North	
NHS- North Yorkshire Clinical	
Commissioning Group ***Do Not	
Consult***	
NHS Redcar and Cleveleand- South Tees	;
Clinical Commissioning Group	
Northern Upland Chain Local Nature	
Partnership	
Office of Rail Regulation	
Police and Crime Commissioner for	
Cleveland	
Redcar and Cleveland Health and	
Wellbeing Board	
The Coal Authority	
The Marine Management Organisation	
(MMO)	
The Planning Inspectorate	
York Health and Wellbeing Board	
Yorkshire & The Humber Strategic	
Health Authority	
Association of Drainage Authorities	
British Gas Plc	
British Telecom	
British Telecommunications Plc	
BT Group plc	
Cable and Wireless	
Cable and Wireless World Wide	
CE Electric UK	
E On	
Electricity North West Ltd	
Fulcrum Connections	_
Kyle & Upper Ouse Internal Drainage	
Board	
National Grid Gas and Electric	_
Northern Gas Networks	_
Northern Powergrid	_
Northumbrian Water Ltd	
Npower Renewables	
NYnet	_
Powergen Retail Ltd	
RWE Npower Plc.	
Scottish Power	
United Utilities	

United Utilities Operations Limited	
Virgin Media	
York Consortium of Drainage Boards	
Yorkshire Water Services	

Name
Eden District Council
Lancaster City Council
Pendle Borough Council
Ribble Valley Borough Council
South Lakeland District Council
Barnsley Council
Bradford Metropolitan District Council
Bury Council
Calderdale Metropolitan Borough Council
Central Bedfordshire Council
Cheshire West and Chester
Cumbria County Council
Darlington Borough Council
Derbyshire County Council
Doncaster Metropolitan Borough Council
Dorset County Council
Durham County Council
East Riding of Yorkshire Council
Essex County Council
Flintshire County Council
Gateshead Council
Hartlepool Borough Council
Hertfordshire County Council
Hull City Council
Kent County Council
Kirklees Metropolitan Borough Council
Knowsley Council
Lancashire County Council
Leeds City Council
Liverpool City Council
London Borough of Hillingdon Council
Middlesbrough Council
Newcastle City Council
Newport City Council
Norfolk County Council
North East Lincolnshire Council
North Lincolnshire Council
North Tyneside
Nottingham City Council
Nottinghamshire County Council
Redcar & Cleveland Council
Rotherham Metropolitan Borough
Council
Salford City Council
Sefton Council
Sheffield City Council
South Tyneside Council
Stockton-on-Tees Borough Council
Stoke-on-Trent City Council

Suffolk County Council	DPP One Ltd
Sunderland City Council	Drivers Jonas Deloitte
Tees Valley Unlimited (Joint Strategy	Drivers Jonas Deloitte
Unit)	DTZ
Wakefield Council	EDAW PIC
Wasall Council	England & Lyle
Wolverhampton City Council	England and Lyle
Yorkshire Dales National Park	Entec UK Ltd (for National Grid)
5 LLP	Envireau Water
AAH Planning	Enviros Consulting
AECOM	Faber Maunsell
AKA Planning	Fennell Green & Bates
Alliance Planning	Firstplan
AMEC E&I UK Ltd	FRD Ltd
Amec Foster Wheeler Environmnent and	G L Hearn Property Consultants
Infrastructure UK Limited	Gen Holdings (York) Ltd
AmeyCespa	George F White
Andrew Martin Associates	Glen Kemp
Arcus Consultancy Services Ltd	Glen Kemp
Arcus Consulting	Global SKM
Arqiva	Gordons LLP
Associated Waste Management	Gregory Gray Associates
Atisreal UK	Halletec Environmental
Atisreal UK (Consultants)	Harris Lamb Ltd
Aviva Life	Hartley Planning Consultants
Barratt Homes Yorkshire East & David	How Planning LLP
Wilson Homes Yorkshire East	Hughes Craven Ltd
Barton Willmore	Iain Bath Planning
Barton Wilmore	Ian Baseley Associates
Barton Wilmore Partnership	ID Planning
BDS	ID Planning
Blackett, Hart & Pratt LLP	ID Planning
BNP Paribas Real Estate	Indigo Planning Ltd
C B Richard Ellis Ltd	Jan Molyneux Planning
Capita Symonds	Jefferson Consulting Limited
Carter Jonas	Jennifer Hubbard
Carter Jonas	John Howlett Planning
Carter Towler	Jones Day
Cass Associates	JWPC Limited
CB Richard Ellis	Kember Loudon Williams Ltd
Chris Blandford Associates	Keogh Planning
Coke Turner & Co Limited	King Sturge LLP
Colliers CRE	Kirkwells
Colliers International	Knight Frank
Concept Town Planning Ltd	Knight Frank
CPP Group Plc	Knight Frank LLP
Cromwell Wood Estate Co Ltd	KVA Planning Consultancy
Cunnane Town Planning	Land Engineering Services
Dacre Son & Hartley	Land Engineering Services Land Network International Ltd
Dacres Commercial	Lawrence Hannah LLP
Dales Planning Services	Lister Haigh Ltd
David Lock Associates	M Buswell Chartered Surveyors
Davis Planning Partnership	MEWP Ltd
Dev Plan (Stewart Ross Associates)	Michael Townsend Planning &
Directions Planning Consultancy Ltd	Development Consultant
DLP Planning Ltd	MJCA
DPDS Consulting Group	
DPP	Nathaniel Lichfield & Partners
ו וע	Nathaniel Lichfield and Partners

Nathaniel Lichfield and Partners	Town Planning Intelligence
NJL Consulting	Turley Associates
NTR Planning	WA Fairhurst & Partners
O`Neill Associates	Ward Associates Planning Consultants
One17 Chartered Architects	Wardell Armstrong
O'Neill Associates	Wardell Armstrong
Peacock and Smith	Weatherall Green & Smith
Pegasus Group	WR Dunn & Co. Ltd.
Planinfo	Craven District Council
Planning Potential	Hambleton District Council
Planning Potential Ltd	Hambleton Sustainable Development
Planning Potential Ltd	and Planning Policy
Planning Prospects Ltd	Harrogate Borough Council
Planning Prospects Ltd	Richmondshire District Council
R R Forrester	Ryedale District Council
Rapleys LLP	Scarborough Borough Council
Raymond Barnes Town Planning	Selby District Council
Consultant	38 Degrees, Yorkshire Wildlife Trust
Robert Long Consultancy Ltd	A.I.R.E Environmental Group
Rollinson Planning Consultancy	Acomb Green Residents Association
RPS Consultants	Acomb Planning Panel
RPS Planning & Development	Acomb Residents
Sanderson Weatherall	Action Access A1079
Sanderson Weatherall	Active York
Savills	Active York
Savills	Ancient Monuments Society
Scott Wilson	B.L.A.G
Signet Planning	Badger Hill Residents Community Group
Signet Planning Ltd	Barton Residents' Association
Skelton Consultancy	Bell Farm Residents Association
SKM Enviros Consulting Ltd.	Belvoir Farm Partners
SLR Consulting Ltd	Bishophill Action Group
Smiths Gore	Bradford City Angling Association
Smiths Gore	British Horse Society
Smiths Gore	Buglife - The Invertebrate Conservation
Spawforth Associates	Trust
Spawforths	Cambridge Street Residents Association
Spectrum Planning	Campaign for Better Transport (Formerly
SSA Planning Limited	Transport 2000)
SSA Planning Ltd	Campaign for National Parks
Stephen Ward Town Planning	Canal & River Trust
Development Consultants Ltd	Chapelfields Residents Association
Stephenson & Son	Clementhorpe Community Association
Stephenson- Halliday	Cleveland Industrial Archaeology Society
Stephensons	Clifton Planning Panel
Stewart Ross Associates	Clifton Residents Association
Storeys:ssp Ltd	Community Rangers
Storeys:ssp Ltd	Conservation Area Advisory Panel
Strutt and Parker LLP	Conservation Areas Advisory Panel
Stuart Ross Associates	Copmanthorpe Residents Association
SWLaw Solicitors Limited (incorporating	Copmanthorpe Wind Farm Action Group
Eric Cowsill Solicitors)	Cornlands Residents Association
The Lindum Group	Council for British Archaeology
The Mineral Planning Group	CPRE
The Planning & Design Partnership	CPRE
The Planning Bureau	CPRE (Hambleton Branch)
The Planning Bureau Limited	CPRE (Hambleton District)
Tireil Consulting	CPRE (Harrogate)
T FIFEII CONSULUTO	

	[<u></u>
CPRE (North Yorkshire Region)	Heworth Planning Panel
CPRE (Ryedale)	High Batts Nature Reserve
CPRE (Swaledale Branch)	Howardian Hills AONB
CPRE (Waste Co-ordinator)	Hull Road Planning Panel
CPRE (York & Selby Branch)	Kanaresborough Golf Club
CPRE York & Selby Branch	Keep Britain Tidy
CTC North Yorkshire	Kirkby Fleetham and District Angling
Cyclists Touring Club (North Yorkshire)	Club
Cyclists Touring Club (York Section)	Kirkby Fleetham Environmental Action
DISC	Group
Dodsworth Area Residents Association	Knapton Lane Residents Association
Dringhouses and Woodthorpe Planning	Leeman Road Community Association
Panel	Leeman Road Millennium Green Trust
Dringhouses West Community	Lindsey Residents Association
Association	Local Access Forum
Dunnington & Grimston Playing Fields	Meadlands Area Residents Association
Association	Micklegate Planning Panel
Dunnington Residents Association	Middleton Tyas Residents' Association
Earswick Action Group	Muncaster Residents Association
East Riding Minerals	National Farmers Union
East Yorkshire Regionally Important	National Trust
Geological Sites	National Trust
Elvington Action Group	Navigation Residents Association
Elvington Action Group	Newton -le-Willows Climate Change
Escrick Village Support Group	Group
Fields in Trust	Nidderdale AONB
Forest of Bowland AONB	North East Civic Trust
Forestry Commission (Northumbria and	North East Yorkshire Geology Trust
Yorkshire)	North York Moors Association
Foxwood Residents Association	North Yorkshire & Cleveland Heritage
Frack Free North Yorkshire	Coast
Frack Free York	North Yorkshire and York Forum for
Friends of the Settle-Carlisle Railway	Voluntary Organisations
Line	North Yorkshire Geodiversity Partnership
Friends Families & Travellers	North Yorkshire Waste Action Group
Friends of St Nicholas Fields	(NYWAG)
Friends of the Earth	Northallerton & District Local History
Friends of the Earth	Society
Friends of the Earth - Yorkshire &	Norton Action Group
Humber and the North East	Osbaldwick Parish Council & Meadlands
Friends of the Earth Whitby and District	Area Residents Association
Fulford Battlefield Society	Park Grove Residents Association
GARLAND (The Garden and Landscape	PLACE/Yorkshire Wildlife Trust
Heritage Trust)	PLANET
Greenwood Residents Association	Railway Heritage Trust
Groves Neighbourhood Association	Ramblers' Association
Guildhall Planning Panel	Ramblers' Association
Harrogate Architectural	Ramblers Association (York Area)
Harrogate District Action for the	Ramblers Association (York Group)
Environment Group	RATTY
Harrogate Friends of the Earth	Renewable UK
Haxby & Wigginton Youth & Community	Residents of Runswick Avenue, Beckfield
Association	Lane & Wetherby Road
Helperby and Brafferton Local History	Ripon Youth Centre
Group	River Foss Society
Heslington East Community Forum	Royal Yachting Association
Heslington Sports Field Management	RSPB (York)
Committee	RSPB North

RSPB/Nature After Minerals	Yorkshire Energy Partnership
Rural Action Yorkshire	Yorkshire Gardens Trust
Save Acomb Moor Campaign	Yorkshire Geological Society
Save Crimple Valley	Yorkshire Local Councils Association
Scruton Playing Fields Association	Yorkshire Tourist Board (Welcome to
Scruton Quarry Action Group	Yorkshire)
Selby Golf Club Limited	Yorkshire Wildlife Trust
Society for the Protection of Ancient	York Green Party
Buildings	Committee Member (CPRE Hambleton
Sport England	Branch)
Sporting Knavesmire	A H Leech Son & Dean Ltd
Sports Marketing Network	A1 Driver Training Services
Stockholme Environment Institute	A1 Tractors
Strensall Conservation Group	Abode Group
Sustrans	AECOM
Tees Valley RIGS Group	Alan Campbell Chartered Architects
Tees Valley Wildlife Trust	Ali's Barbers
The Carbon Trust	All Saints RC School
The Castle Area Campaign Group	Applejacks Pre-School
The Conservation Volunteers	Architectural & Creative Design & Ekorex
The Council for British Archaeology	Homes Ltd
The Friends of Thornborough Henges	Arcus Consuiltancy Services Ltd
The Garden History Society	representing Cobalt Builders Ltd
The Geological Society	ASDA Stores Ltd
The Georgian Group	Ashfield Holiday Cottages & Touring
The Inland Waterways Association	Caravan Park
The JTS Partnership	Askham Grange
The Knapton & West York Green Belt	AtoM Design and Building Services
Protection Group	BAGNARA
The National Trust	Bang Hair
The Ramblers' Association	Banks Development Ltd
The Ramblers Association - North	Banks Group
Yorkshire and South Durham Area	Bardsey Stationary Supplies
Thornborough Heritage Trust	Barrs & Co Chartered Surveyors
Tockwith Residents Association	representing Yorkshire Inland Branch of
Trans Pennine Trail Office	British Holiday & Homes Parks
Wensleydale Railway plc	Association
Woodland Trust	Barry Crux and Company
World Heritage Working Group	Barry Denton Chartered Architect
World Heritage Working Group	Barton Willmore LLP representing Matbo
York & Ryedale Friends of the Earth	Limited
York Access Group	Barton Wilmore representing Persimmon
York Ainsty Rotary Club	Homes (Yorkshire)
York and North Yorkshire Local Nature	Baysdale Estate/ Burwarton Estates
Partnership	Company Ltd
York Archaeological Trust	Beanland Illingworth
York Conservation Trust	Bellway Homes Yorkshire Ltd
York Cycle Campaign	Bettys Café Tea Rooms
York Environment Forum	BHD Partnership
York Environment Forum	Blue Lagoon Diving & Leisure Ltd
York Georgian Society	Bolton on Swale C of E School
York Natural Environment Panel	Boots plc
York Natural Environment Trust	Boroughbridge High School
York Natural Environment Trust	Botton Village
York Residents Against Incineration	Boulton and Cooper
York Tourism Strategy Steering Group	Bramhall Blenkharn Architects Ltd
Yorkshire Architectural and York	Bransdale Estate
Archaeological Society	BRE
LA SERVICIONICAL DUCICLY	

Brian Bell Carpets Ltd	E Dunning & Son
Brimble, Lea and Partners	Ed Watkinson Associates Ltd (EWA)
Browns of York	Edwardson Associates
BTCV (York)	Egton Estate
Bull Balks Frontage Holders	Ellisbates Finacial Solutions
Camerons Megastores	Elvington Church of England Primary
Campaign For Real Democracy	School
Canal Garage	Escrick Church of England Primary
Carecent	School
Carers Together	Esk Valley Railway Development
Carr Junior School	Company
Carstairs Countryside Trust	Euro Car Parks Ltd
Carter Jonas (on behalf of Flaxby Golf	EUROPARC Consulting Ltd
Course)	Evans of Leeds Ltd
Carter Jonas LLP representing Trustee of	Family Housing Association
Miss Beverley & The Jeffery Family	Family Mediation
Castle Transmission Int Ltd	Farmaround Organic
C-BITS	Fenwick Ltd
Chatsworth Settlement Trustees - Bolton	Firmenich UK Ltd
Abbey	First York
Chevin Housing Association	Fish 'N' Things
Childcare Sufficiency Group	Fitzpatrick Commercial
Chris Thomas Ltd Outdoor Advertising	Flatford Ltd
Consultants	FLP
Christmas Angels	FLP
Church Of England Parish Of Huntington,	Forest Enterprise
Earswick & New Earswick	Forest Holidays
Citizen Panel Focus Group	Foss Bank Kennels & Cattery
City Of York Hockey Club	Friends Of Rawcliffe Meadows
CLA North	Fulford Community Orchard
Cleveland Steel and Tubes Ltd	Fulford Friends
Colliers CRE	Future Prospects
Connexions	Gallagher Estates
Coors Brewery	George F White
Corus	George F White
Cowling, Swift and Kitchin	George Wimpey North Yorkshire Ltd
Craftsmen in Wood	George Wimpey West Yorkshire Ltd
Cranberry Foods LTD	Georgina Grace Trust
Crease Strickland Parkins	Gerald Eve
CTC North Yorkshire	Gladman Developments
Cundalls	·
	Grantside Ltd
Cunnane Town Planning LLP (on behalf of Samuel Smith Old Brewery)	Green Party
CYC Mansion House	Gregory Grey Associates representing
D Richardson	the Garden Centre Group
	Grinkle Park Estate
Dacre, Son & Hartley Daniel Gath Homes	Groves Residents Association
	GVA
David Chapman Associates 2488	H & E Bosomworth
Dawnay Estates	Hackness Estate
DLA Piper (On behalf of Mr Makin)	Hardwick's Garden Centre
DLA Piper UK LLP (on behalf of Wagg	Hares of Snape
Pringhouses Local History Croup	Harrogate and Knaresborough MP
Dringhouses Local History Group	HartLaw LLP
DTZ	Havenhands The Bakers
DTZ representing Royal Mail Group Plc	Hawnby Estate Office
Duncombe Park Estate Office	Haxby & Wigginton Ward Liberal
Dunnington Motor Care	Democrat Councillors and Haxby &
DWA Architects	Wigginton Liberal Democrats

Hadran IIII	Mal/anharia Diantia Camanananta
Heineken UK	McKechnie Plastic Components
Hempland Primary School	Messers Makin & Stoker
Henry Thompson & Sons	Metcalfe Organic
Hickling Gray Associates representing	Middlesbrough South and East Cleveland
Rolawn Ltd	(MP)
HLL Humberts Leisure	Middlethorpe Estates
Home Builders Federation	Middleton Lodge Estates Ltd
Hotel Solutions	MIND
HOW Planning LLP representing	MJF Architects
Barwood Strategic Land II LLP	MM Planning representing Oakgate
Huntington Burial Authority	Group PLC
Huntington Rovers Football Club	Module Partitions
I Can Play Tennis Ltd	Monks Cross Shopping Centre
Iceni Projects Limited	Moorside Developments Ltd
ID Planning representing The Ellis Family	MP Richmond (Yorks)
& Skelwith Group	Mulberry Hall
J A Crow	Mulgrave Estate
J Gill & Son	Nathaniel Lichfield & Partners
Jacks Coffee Shop	National Car Parks Ltd
James Stockdale Ltd	National Centre of Early Music
John G Hills	National Rail Supplies Ltd
John Paul House Design	National Railway Museum
Johnson Brook	National Railway Museum
Johnsons of Whixley Ltd	National Tube Stockholders Ltd
Kentmere House Gallery	Neil Beasley Dry Stone Walling
Kepwick Estate	Newby Hall Estate
Kildale Estate	Newland Jem Ltd
King Sturge	Newsquest (York) Ltd
King Sturge	Niche Design Architects
Kiplin Hall CIO	Nixon Homes
Kirkby Fleetham Church of England	NMSI Planning & Development Unit
Primary School	North Star
Kyng Properties Ltd	North Yorkshire Forum for Voluntary
L R Gill and Son	Organisations
L T C Healthcare	NorthCountry Homes Group Ltd
Lambert Smith Hampton	NTR Planning Ltd representing York
Land Securities Properties Ltd	Designer Outlet
Langleys	NTR Planning representing McArthur
Langwith Lakes	Glen Designer Outlet
Laverack Associates Architects	NYCC County Councillors
Leeman Stores	Oak Beck Veterinary Clinic & Hospital
Leeming Bar Residents Association	O'Neil, Beechey, O'Neil Architects
Lidgett Grove Scout Group	Opus Land (North) Ltd
Lifeline	Oxton Farms
Lifelong Learning Partnership	P&HS Architects
Linden Homes	Performing Live Arts York (PLAY)
Linden Homes Strategic Land	Persimmon Homes
Lindum York	Persimmon PLC
Lions Club	Peter Greenwood & Co
Lister Haigh Ltd	Peter Rayment Design
Little Acorns, New Earswick	Petroleum Safety Services Ltd
Lives Unlimited	Piccadilly Autos
Lloyd Fraser	Pike Hills Golf Club
Local Dialogue LLP	Pioneer
Longhurst and Havelok Homes	Planware Ltd ***Do not consult***
Loxley Homes	Plot of Gold Ltd
M Procter Optitians	Polly Anna's Nursery
Marks & Spencer plc	Poppleton Garden Centre
	· · · · · · · · · · · · · · · · · · ·

Poppleton Junior Football Club	Shan Woo Chinese Takeaway
Poppleton Road Memorial Hall	Shepheard Group Properties Limted
Poppleton Road Primary School	Shirethorn Ltd
Poppleton Ward Residents Association	Showmans Guild of Great Britain
Potts Parry & Ives Chartered Architects	Simpson York Ltd
Pre-School Learning Alliance	Skelton and Gilling Estates
Probation Service	Skelton Village Action Group
Ptarmigan Land Ltd	Skelton Village Trust
Purey Cust Nuffield Hospital	Skipton and Ripon MP
Quod	Slingfold Trust
Quod Ingeni	Smiths Gore representing York Diocesan
Quod representing Veron and Co	Board of Finance
R Thompson & Son	South Parade Society
RA&QS Committee Of The Governing	Spear Travels
Body Of Woodthorpe Community	Speedy Wine
Primary School	Spurriergate Centre
Railway Housing Association	St Georges Place Residents Association
Ralph Butterfield Primary School	St Leonard's Hospice
Rapita Systems	St Mark's Church Rawcliffe
Rapleys LLP	St Paul's Church
Rapleys LLP representing VALLI LLP	St Paul's Square Residents Association
Ravenswick Estate Company	St Sampson's Centre
Residents of Langthorpe Park	Staff & Residents Of Dunnington Lodge
Richard Baxter Planning Consultatnt	Nursing Home
representing SBO Lands	Starbucks Coffee Company
Richardson & Son	Steel Beams & Columns Ltd
Richmond Fellowship	Stephenson & Son representing Blacker
RMG	Brothers
Robin Hood's Bay and Fylingdales Village	Stephenson and son on behalf of
Trust	Askham Bryan College
Robinson Design Group	Strathmore Estates
Runswick Bay Association	Strathmore Estates representing
Rushbond Group	Westfield Lodge Ltd & Crackmount
S Harrison Developments Ltd	Investments Lts
S Hawkswell & M Moffat	Sunshine Day Nursery (York) Ltd
SABIC PETROCHEMICALS	Supersave Ltd
Safe and Sound Homes	SW Law Solicitors
Safety Zone	Sweet Cures
Salvation Army	T H Hobson Ltd
Salvation Army	Tang Hall and Heworth Residents
Salvation Army	Tangent Properties
Samuel Smith Old Brewery	Tangerine
Sandalwood Gates & Timber Products	Tenet Group LTD
Sandhill Veterinary Services	Terence O'Rourke
Sandringham Residents Association	Tesco Stores Limited
SCA NuTec	TEV Ltd
Scalby Village Trust	The College of Law
Scarborough and Whitby MP	The Co-operative Group
Scarborough, Whitby and Ryedale Green	The Crown Hotel
Party	The Dataquest Partnership
Scarcroft Residents Association	The General Store
Science City York	The Groves Residents Association
Scottish & Newcastle UK	The Lawn Tennis Association
Scotts Property Ltd	The Market Garden
Seachange	The Minster Veterinary Practice
Selby and Ainsty MP	The Old School Rufforth York
Sessay Church of England School	The Osmotherley Society
Severfield Reeves Projects Ltd	The Planning Bureau Ltd representing
	<u> </u>

McCarthy & Stone Ltd
The Planning Design Partnership
representing Paul White Ltd
The Showmen's Guild of Great Britain
The Taylor Family
The Theatres Trust
The War Memorial Trust
The Wendy House Children's Day
Nursery
Theatre Royal
·
Thimbleby Estate
Thirsk and Malton MP
Thirsk Furniture Products Ltd
Tilstons Newsagents
Top Line Travel of York Ltd
Topcliffe Mother and Toddler Group
Tower Estates (York) Ltd
Tower Veterinary Group
Tullivers
U3A Green Group
United Co-operatives Ltd
Urra Estate
V&G Mitchell
Vangarde
Victorian Society
Village Ways
Voluntary Sector Forum for Learning
Difficulties
W M Thompson (York Ltd)
Waites & Moorey Chartered Architects &
Waites & Moorey Chartered Architects &
Surveyors
Surveyors Walker Morris Solicitors
Walker Morris Solicitors
Walker Morris Solicitors Walmgate Community Association
Walker Morris Solicitors Walmgate Community Association Walmgate Day Nursery Ltd
Walker Morris Solicitors Walmgate Community Association Walmgate Day Nursery Ltd Walton & Co Ltd
Walker Morris Solicitors Walmgate Community Association Walmgate Day Nursery Ltd Walton & Co Ltd Ward Associates Planning Consultants
Walker Morris Solicitors Walmgate Community Association Walmgate Day Nursery Ltd Walton & Co Ltd Ward Associates Planning Consultants representing York and Ainsty Hunt
Walker Morris Solicitors Walmgate Community Association Walmgate Day Nursery Ltd Walton & Co Ltd Ward Associates Planning Consultants representing York and Ainsty Hunt Ward Hadaway Solicitors
Walker Morris Solicitors Walmgate Community Association Walmgate Day Nursery Ltd Walton & Co Ltd Ward Associates Planning Consultants representing York and Ainsty Hunt Ward Hadaway Solicitors Ware and Kay LLP
Walker Morris Solicitors Walmgate Community Association Walmgate Day Nursery Ltd Walton & Co Ltd Ward Associates Planning Consultants representing York and Ainsty Hunt Ward Hadaway Solicitors
Walker Morris Solicitors Walmgate Community Association Walmgate Day Nursery Ltd Walton & Co Ltd Ward Associates Planning Consultants representing York and Ainsty Hunt Ward Hadaway Solicitors Ware and Kay LLP
Walker Morris Solicitors Walmgate Community Association Walmgate Day Nursery Ltd Walton & Co Ltd Ward Associates Planning Consultants representing York and Ainsty Hunt Ward Hadaway Solicitors Ware and Kay LLP Warman Homes Ltd
Walker Morris Solicitors Walmgate Community Association Walmgate Day Nursery Ltd Walton & Co Ltd Ward Associates Planning Consultants representing York and Ainsty Hunt Ward Hadaway Solicitors Ware and Kay LLP Warman Homes Ltd Warren House
Walker Morris Solicitors Walmgate Community Association Walmgate Day Nursery Ltd Walton & Co Ltd Ward Associates Planning Consultants representing York and Ainsty Hunt Ward Hadaway Solicitors Ware and Kay LLP Warman Homes Ltd Warren House West Park Estates
Walker Morris Solicitors Walmgate Community Association Walmgate Day Nursery Ltd Walton & Co Ltd Ward Associates Planning Consultants representing York and Ainsty Hunt Ward Hadaway Solicitors Ware and Kay LLP Warman Homes Ltd Warren House West Park Estates West Tanfield Luxury Lodges Ltd (t/a Cedar Retreats)
Walker Morris Solicitors Walmgate Community Association Walmgate Day Nursery Ltd Walton & Co Ltd Ward Associates Planning Consultants representing York and Ainsty Hunt Ward Hadaway Solicitors Ware and Kay LLP Warman Homes Ltd Warren House West Park Estates West Tanfield Luxury Lodges Ltd (t/a Cedar Retreats) Westgate Apartments
Walker Morris Solicitors Walmgate Community Association Walmgate Day Nursery Ltd Walton & Co Ltd Ward Associates Planning Consultants representing York and Ainsty Hunt Ward Hadaway Solicitors Ware and Kay LLP Warman Homes Ltd Warren House West Park Estates West Tanfield Luxury Lodges Ltd (t/a Cedar Retreats) Westgate Apartments Whitby Seafoods
Walker Morris Solicitors Walmgate Community Association Walmgate Day Nursery Ltd Walton & Co Ltd Ward Associates Planning Consultants representing York and Ainsty Hunt Ward Hadaway Solicitors Ware and Kay LLP Warman Homes Ltd Warren House West Park Estates West Tanfield Luxury Lodges Ltd (t/a Cedar Retreats) Westgate Apartments Whitby Seafoods Whitkirk Investments Ltd
Walker Morris Solicitors Walmgate Community Association Walmgate Day Nursery Ltd Walton & Co Ltd Ward Associates Planning Consultants representing York and Ainsty Hunt Ward Hadaway Solicitors Ware and Kay LLP Warman Homes Ltd Warren House West Park Estates West Tanfield Luxury Lodges Ltd (t/a Cedar Retreats) Westgate Apartments Whitby Seafoods Whitkirk Investments Ltd Yacro
Walker Morris Solicitors Walmgate Community Association Walmgate Day Nursery Ltd Walton & Co Ltd Ward Associates Planning Consultants representing York and Ainsty Hunt Ward Hadaway Solicitors Ware and Kay LLP Warman Homes Ltd Warren House West Park Estates West Tanfield Luxury Lodges Ltd (t/a Cedar Retreats) Westgate Apartments Whitby Seafoods Whitkirk Investments Ltd Yacro Yew Tree Associates
Walker Morris Solicitors Walmgate Community Association Walmgate Day Nursery Ltd Walton & Co Ltd Ward Associates Planning Consultants representing York and Ainsty Hunt Ward Hadaway Solicitors Ware and Kay LLP Warman Homes Ltd Warren House West Park Estates West Tanfield Luxury Lodges Ltd (t/a Cedar Retreats) Westgate Apartments Whitby Seafoods Whitkirk Investments Ltd Yacro Yew Tree Associates York (Trenchard) Residents Company
Walker Morris Solicitors Walmgate Community Association Walmgate Day Nursery Ltd Walton & Co Ltd Ward Associates Planning Consultants representing York and Ainsty Hunt Ward Hadaway Solicitors Ware and Kay LLP Warman Homes Ltd Warren House West Park Estates West Tanfield Luxury Lodges Ltd (t/a Cedar Retreats) Westgate Apartments Whitby Seafoods Whitkirk Investments Ltd Yacro Yew Tree Associates York (Trenchard) Residents Company York Arclight
Walker Morris Solicitors Walmgate Community Association Walmgate Day Nursery Ltd Walton & Co Ltd Ward Associates Planning Consultants representing York and Ainsty Hunt Ward Hadaway Solicitors Ware and Kay LLP Warman Homes Ltd Warren House West Park Estates West Tanfield Luxury Lodges Ltd (t/a Cedar Retreats) Westgate Apartments Whitby Seafoods Whitkirk Investments Ltd Yacro Yew Tree Associates York (Trenchard) Residents Company York Arclight York Autoport Garage
Walker Morris Solicitors Walmgate Community Association Walmgate Day Nursery Ltd Walton & Co Ltd Ward Associates Planning Consultants representing York and Ainsty Hunt Ward Hadaway Solicitors Ware and Kay LLP Warman Homes Ltd Warren House West Park Estates West Tanfield Luxury Lodges Ltd (t/a Cedar Retreats) Westgate Apartments Whitby Seafoods Whitkirk Investments Ltd Yacro Yew Tree Associates York (Trenchard) Residents Company York Arclight York Autoport Garage York Bridge Club
Walker Morris Solicitors Walmgate Community Association Walmgate Day Nursery Ltd Walton & Co Ltd Ward Associates Planning Consultants representing York and Ainsty Hunt Ward Hadaway Solicitors Ware and Kay LLP Warman Homes Ltd Warren House West Park Estates West Tanfield Luxury Lodges Ltd (t/a Cedar Retreats) Westgate Apartments Whitby Seafoods Whitkirk Investments Ltd Yacro Yew Tree Associates York (Trenchard) Residents Company York Autoport Garage York Bridge Club York Carers Together
Walker Morris Solicitors Walmgate Community Association Walmgate Day Nursery Ltd Walton & Co Ltd Ward Associates Planning Consultants representing York and Ainsty Hunt Ward Hadaway Solicitors Ware and Kay LLP Warman Homes Ltd Warren House West Park Estates West Tanfield Luxury Lodges Ltd (t/a Cedar Retreats) Westgate Apartments Whitby Seafoods Whitkirk Investments Ltd Yacro Yew Tree Associates York (Trenchard) Residents Company York Arclight York Autoport Garage York Carers Together York Central MP
Walker Morris Solicitors Walmgate Community Association Walmgate Day Nursery Ltd Walton & Co Ltd Ward Associates Planning Consultants representing York and Ainsty Hunt Ward Hadaway Solicitors Ware and Kay LLP Warman Homes Ltd Warren House West Park Estates West Tanfield Luxury Lodges Ltd (t/a Cedar Retreats) Westgate Apartments Whitby Seafoods Whitkirk Investments Ltd Yacro Yew Tree Associates York (Trenchard) Residents Company York Arclight York Autoport Garage York Bridge Club York Carers Together York Central MP York College
Walker Morris Solicitors Walmgate Community Association Walmgate Day Nursery Ltd Walton & Co Ltd Ward Associates Planning Consultants representing York and Ainsty Hunt Ward Hadaway Solicitors Ware and Kay LLP Warman Homes Ltd Warren House West Park Estates West Tanfield Luxury Lodges Ltd (t/a Cedar Retreats) Westgate Apartments Whitby Seafoods Whitkirk Investments Ltd Yacro Yew Tree Associates York (Trenchard) Residents Company York Arclight York Autoport Garage York Bridge Club York Carers Together York College York College
Walker Morris Solicitors Walmgate Community Association Walmgate Day Nursery Ltd Walton & Co Ltd Ward Associates Planning Consultants representing York and Ainsty Hunt Ward Hadaway Solicitors Ware and Kay LLP Warman Homes Ltd Warren House West Park Estates West Tanfield Luxury Lodges Ltd (t/a Cedar Retreats) Westgate Apartments Whitby Seafoods Whitkirk Investments Ltd Yacro Yew Tree Associates York (Trenchard) Residents Company York Arclight York Autoport Garage York Bridge Club York Carers Together York Central MP York College

York College
York Cycle Show Committee
York Deanery Synod
York Gliding Centre Ltd
York Green Party
York Green Party
York Green Party
York House Leisure
York Housing Association
York Housing Association
York Land Yacht Club
York Marina
York Merchant Adventurers Company
York Minstermen
York Museums Trust
York Navigator Ltd
York Outer MP
York People First 2000
York Racecourse Committee
York Railway Institute
York Residential Landlords Association
York Residents` Federation
York Tomorrow
York Travellers Trust
York Traveller's Trust
York TV
York Youth Council
York@Large
Yorkshire Air Museum
Yorkshire Coastliner
Yorkshire Housing
Yorkshire Housing
Yorkshire Housing Group
Yorkshire MESMAC
Yorkshire Naturalists Union
Yorkshire Philosophical Society
Yorkstories.co.uk
Youth Forum
Youth Service - V & I Coordinator
Zurich Assurance Ltd





Minerals and waste joint plan consultation

North Yorkshire County Council, City of York Council and the North York Moors National Park Authority are producing a minerals and waste joint plan which will cover the period up to 2030.

Here we will provide information about active consultations and provide information on how you can make your views known. Previous consultation documents, including summaries of responses and reports and evidence are available on the archive page.

Consultation on minerals and waste joint plan preferred options stage

Preferred options is an important stage of the development of the minerals and waste joint plan. It takes forward the selected options from the issues and options consultation and develops them into preferred options which, if found suitable, will form the basis of the final draft policies before submission of the plan for examination in public by an independent inspector.

Following assessment, using the procedures identified in the site identification and assessment document, a selection of sites have been identified as suitable to enable the delivery of relevant preferred policies in the plan.

The preferred options for both policies and sites are presented in the preferred options consultation documents which are available to view below. A response from has been provided for you to provide answers to any of the questions within the document or to provide any other comments on the content of the consultation.

- You can either download and complete the word version of the response form [503kb]

More detailed reports dealing with the sustainability appraisal of both the preferred options policies and sites is available on the sustainability appraisal and site and area assessment pages.

A policies map has been produced which displays the preferred options policies and also the preferred sites along with supporting minerals, waste and environmental evidence, on an ordnance survey map base. This is available to view via the table below.



Contact us

Minerals and waste joint plan

City of York Council - planning and environmental management

NYMNP: Planning Authority

Related pages

Minerals and waste joint plan

Rate this page



Preferred options document

Document	Details
Preferred options consultation leaflet [2Mb]	Leaflet providing background information to the preferred options consultation
Preferred options main consultation document [5Mb]	Preferred options consultation document presenting preferred policies
Appendices: Contents page [6kb]	Contents page for appendices
Appendix 1: Preferred and discounted sites [11Mb]	Appendix 1, which provides details about submitted sites and whether they have been preferred or discounted
Appendix 2: Sites proposed for safeguarding [15Mb] ☐	Appendix 2, which provides details about existing waste and infrastructure sites which are being proposed for safeguarding
Appendix 3: Monitoring framework [395kb] 🖵	Details of proposed framework to be used for monitoring implementation of policies once minerals and waste joint plan is adopted
Appendix 4: Saved policies superseded by preferred options policies [478kb]	Details of which current saved policies will be superseded by policies in the minerals and waste joint plan once adopted
Preferred options response form [503kb]	Response form to be used to provide comments against the preferred options document and appendices

Sustainability appraisal and other assessments

Document	Details
Preferred options sustainability appraisal and other assessments leaflet [1Mb] 🖵	Overview of sustainability appraisal and other assessments done at preferred options stage
Sustainability appraisal of preferred options policies	Preferred options SA report - volume I - Assessment of preferred policies [4Mb] Preferred options SA report - volume I - appendix 2 - Full policy assessments [4Mb]
Sustainability appraisal of sites	Preferred options SA report - volume II - Assessment of sites [2Mb] □ Appendix S1 - Assessment of sites in Craven district [134kb] □ Appendix S2 - Assessment of sites in Hambleton district [431kb] □ Appendix S3 - Assessment of sites in Hambleton and Harrogate and Hambleton and Richmondshire [1Mb] □ Appendix S4 - Assessment of sites in Harrogate [714kb] □ Appendix S5 - Assessment of sites in Richmondshire [302kb] □ Appendix S6 - Assessment of sites in Ryedale [438kb] □ Appendix S7 - Assessment of sites in Scarborough [162kb] □ Appendix S8 - Assessment of sites in Scarborough S8 - Assessment of sites in Scarborough S9 - Assessment of sites in North York Moors National Park [172kb] □ Appendix S9 - Assessment of sites in North York Moors National Park [172kb] □ Appendix S10 - Assessment of sites in the City of York [226kb] □
HRA for preferred options	MWJP likely significant effects assessment preferred options [3Mb]
SFRA for preferred options	Draft strategic flood risk assessment (level 1) data review document [3Mb] Draft strategic flood risk assessment (level 1) sequential test results [9Mb]

Policies map

A series of maps showing preferred policies and site allocations.

- ↑ Ir	troduction [224kb] 🗗	
. 📆 P	olicy map sub areas [99kb] 🗗	
· 📆 A	erodrome safeguarding [6Mb] 🗗	
- 📆 A	gricultural classification [5Mb] 🗗	
- TO	pal mining referral areas [7Mb] 🗗	
• 📆 V	ater constraints [7Mb] 🗗	
vironn	ental and historic maps	
T E	nvironmental and historic maps key [93kb] 🗗	
E	nvironmental and historic maps - one [6Mb] 🗗	
E	nvironmental and historic maps - two [5Mb] 🗗	
E	nvironmental and historic maps - three [5Mb] 🗗	
E	nvironmental and historic maps - four [6Mb] 🗗	
E	nvironmental and historic maps - five [7Mb] 🖵	
E	nvironmental and historic maps - six [7Mb] 🗗	
E	nvironmental and historic maps - seven [7Mb] 🖵	
E	nvironmental and historic maps - eight [5Mb] 🖵	
E	nvironmental and historic maps - nine [6Mb] 🗗	
· 📆 E	nvironmental and historic maps - ten [7Mb] 🗗	
	nvironmental and historic maps - eleven [7Mb] 🗗	
E	nvironmental and historic maps - twelve [7Mb] 🖵	
E	nvironmental and historic maps - thirteen [7Mb] 🗗	
E	nvironmental and historic maps - fourteen [6Mb]	
- E	nvironmental and historic maps - fifteen [4Mb]	

Mineral resource maps • 📆 Mineral resource maps key [554kb] 🗗 • 📆 Minerals resource maps - one [6Mb] 🗗 Minerals resource maps - two [6Mb] Minerals resource maps - three [5Mb] Minerals resource maps - four [7Mb] Minerals resource maps - five [8Mb] Minerals resource maps - six [7Mb] □ Minerals resource maps - seven [7Mb] □ • Minerals resource maps - eight [7Mb] Minerals resource maps - nine [8Mb] Minerals resource maps - ten [9Mb] Minerals resource maps - eleven [8Mb] Minerals resource maps - twelve [8Mb] Minerals resource maps - thirteen [11Mb] Minerals resource maps - fourteen [7Mb] Minerals resource maps - fifteen [7Mb]

The consultation runs from Monday 16 November until 5pm on Friday 15 January 2016.

Paper copies of the new and revised consultation document can be viewed at these locations [36kb] .

If you would like to view previous consultations, supporting information and evidence documents please visit the minerals and waste joint plan page.

Give us your views

We would prefer to receive your comments on the comments form, but you may respond via email mwjointplan@northyorks.gov.uk or in writing to

Minerals and Waste Joint Plan Planning Services North Yorkshire County Council County Hall Northallerton DL7 8AH

If you wish to speak to someone about the minerals and waste joint plan please use the contact details on the right of this page or come along to one of our drop-in sessions detailed below.

Consultation events

We have arranged a number of drop-in sessions at libraries and other venues around the area where you can talk to members of the team about the minerals and waste joint plan.

November

Date	Time	Location
Monday 23 November	1pm - 6pm	Ripon library
Tuesday 24 November	1pm - 7pm	Malton/Norton - The Old Courthouse
Wednesday 25 November	1pm - 6pm	Skipton Town Hall
Thursday 26 November	1pm - 7pm	Scarborough library
Friday 27 November	1pm - 7pm	Knaresborough library
Monday 30 November	2pm - 5pm	Bedale library

December

Date	Time	Location
Tuesday 1 December	2pm - 6pm	Tadcaster library
Tuesday 1 December	12 noon - 5pm	York City Council west offices
Wednesday 2 December	1pm - 6pm	Northallerton library
Wednesday 2 December	3.30pm - 7pm	Rufforth Village Hall
Thursday 3 December	2pm - 6pm	Richmond library
Friday 4 December	1pm - 7pm	The Old Vicarage in Helmsley
Monday 7 December	1pm - 7pm	Selby library
Tuesday 8 December	1pm - 7pm	Whitby library
Tuesday 8 December	1.30pm - 6pm	Leyburn library
Wednesday 9 December	1pm - 7pm	Eggborough Sports and Leisure Complex

Previous consultation

Work on the minerals and waste joint plan started in May 2013, when we sought views on what a minerals and waste plan for the area should contain. The feedback we received during this first consultation has helped us identify the issues on which the plan should focus. The next stage was to present the issues and also provide possible options for dealing with the issues identified. This took place between February and April 2014 with an additional supplementary sites consultation in spring 2015. The previous consultation documents, including a summary of the responses we received can be found on the minerals and waste joint plan page.

Further information

You can view further details on the sustainability appraisal, habitats regulation assessment and site identification and assessment pages as well as via our interactive map for the sites.







Ref: MWJP/PO/Nov2015/PC/sites

Dear Sir/Madam,

Minerals and Waste Joint Plan - Preferred Options Consultation (November 2015 - January 2016)

North Yorkshire County Council, City of York Council and the North York Moors National Park Authority are working together to produce a Minerals and Waste Joint Plan covering all three planning authority areas. When finalised the new Plan will help the three authorities take decisions on planning applications for minerals and waste development over the next 15 years. We are writing to you as it is important that we obtain local views on the matters and Parish Councils are one of the groups we have a duty to consult.

This letter provides information on the Preferred Options consultation currently being undertaken as part of the preparation of the Joint Plan. Previous consultations included the First Consultation which commenced in May 2013, Issues and Options consultation which commenced in February 2014 and a Supplementary Sites Consultation which commenced in January 2015. We have considered the responses received at all stages together with other available evidence and are now seeking your views on the preferred policy approach.

The enclosed consultation leaflet provides an overview of the Preferred Options consultation and explains how you can make your views known. Full consultation details, including the main consultation document, are available on our website www.northyorks.gov.uk/mwconsult. Paper copies are available to view at all libraries, including mobile libraries and all main offices of the three authorities, as well as at district and borough councils main offices and the National Park centres.

As part of the Preferred Options consultation, we are also consulting on the accompanying Sustainability Appraisal document and site and area assessments, which are also available to view on the Joint Plan website: www.northvorks.gov.uk/mwconsult. There is a summary leaflet relating to the sustainability appraisal and other assessments enclosed with this letter.

Minerals and Waste Joint Plan, Planning Services, North Yorkshire County Council, County Hall, Northallerton, North Yorkshire, DL7 8AH
Tel: 01609 780780 Email: mwjointplan@northyorks.gov.uk

City of York Council North York Moors
National Park Authority

North Yorkshire County Council Responses to the consultation should preferably be made on the comments form, which is available electronically on the Joint Plan website: www.northyorks.gov.uk/mwconsult where it can either be emailed to mwjointplan@northyorks.gov.uk, or downloaded and returned to us by post. A separate comments form is available for any comments relating to the Sustainability Appraisal.

The consultation period will run until Friday 15th January 2016 and all responses must be received by 5pm on that day.

We are running a series of drop in sessions around the plan area. For more details please refer to the enclosed leaflet or look on the website at www.northyorks.gov.uk/mwconsult .

Your response will be fed into the next stage of preparation of the Plan, along with any additional evidence which becomes available, and will help in the firming up of the policies and selection of preferred sites ready for the final public consultation stage, before submission for Examination In Public. The final public consultation is expected to take place later in 2016.

For further information about the Minerals and Waste Joint Plan please visit our website: www.northyorks.gov.uk/mwjointplan, or if you have any queries about this consultation or would like to speak to someone in any of the authorities please contact us using the details contained in this letter.

As a representative of the Parish Council please find enclosed a poster, we would be grateful if you could arrange for this to be displayed on your notice board. If you require any extra posters please get in touch and we will send them out to you.

As there are one or more proposed new mineral and waste preferred site allocations within your parish boundary we have emailed a map and details about each of these site allocations for your attention. Please use this information to help with your consideration of the matters in the consultation and also if you receive any queries from members of your parish relating to these specific sites.

Yours Faithfully

Plans and Technical Services Team Leader, North Yorkshire County Council

On behalf of:

City of York Council - Rebecca Harrison - 01904 552255

North York Moors National Park Authority - Clair Shields - 01439 772700

North Yorkshire County Council - Minerals and Waste Policy - 01609 780780









Have your Say!



On New Planning Policies and Sites for Minerals Extraction and Waste Facilities

You can tell us what you think by responding to our

Preferred Options Consultation

Send us your views by Friday 15th January 2016







Why not visit one of our drop-in sessions?

See our website for details

You can view the full consultation document here or on our website:

www.northyorks.gov.uk/mwconsult

For further information call us on 01609 780780 or email mwjointplan@northyorks.gov.uk

City of York Council North York Moors National Park Authority

North Yorkshire County Council









Have your Say!



On New Planning Policies and Sites for Minerals Extraction and Waste Facilities

You can tell us what you think by responding to our

Preferred Options Consultation

Send us your views by Friday 15th January 2016







Why not visit one of our drop-in sessions?

See our website for details

Copies of the Consultation can be seen in all libraries and Local Council Offices

The Consultation is available on our website:

www.northyorks.gov.uk/mwconsult

For further information call us on 01609 780780 or email mwjointplan@northyorks.gov.uk

City of York Council North York Moors National Park Authority

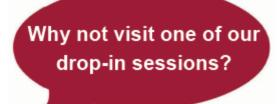
North Yorkshire County Council







Want to get involved in our Preferred Options Consultation?



Monday	23rd November: Ripon Library 1-6pm	30th November Bedale Library 2-5pm	7th December Selby Library 1-7pm
Tuesday	24th November: Malton/Norton –The Old Courthouse 1-7pm	1st December : Tadcaster Library 2-6pm, and York City Council West Offices 12-5pm	8th December Whitby Library 1-7pm, and Leyburn Library 1.30-6pm
Wednesday	25th November: Skipton Town Hall 1-6pm	2nd December: Northallerton Library 1-6pm, and Rufforth Village Hall 3.30-7pm	9th December: Eggborough Sports and Leisure Complex 1-7pm
Thursday	26th November: Scarborough Library 1-7pm	3rd December: Richmond Library 2-6pm	
Friday	27th November: Knaresborough Library 1-7pm	4th December: Helmsley, The Old Vicarage 1-7pm	

For further information visit our website: www.northyorks.gov.uk/mwconsult call us on 01609 780780 or email mwjointplan@northyorks.gov.uk

City of York Council North York Moors National Park Authority North Yorkshire County Council

Statement of representation

Where to see the Minerals and Waste Joint Plan

The Preferred Options Consultation and all supporting documents may be seen on the web site: www.northyorks.gov.uk/mwconsult .

The consultation will run between until 15th January 2016

The main Preferred Options Consultation is also available for inspection at the following locations during their normal opening times:

Craven District

Council Offices:

 Craven District Council, 1 Belle Vue Square, Broughton Road, Skipton, BD23 1FJ. Tel: 01729 700600

Libraries and Information Centres:

- Bentham Library Main Street, High Bentham, Lancaster, LA2 7JU.
- Crosshills Library, Main Street, Crosshills, Keighley, BD20 8TQ.
- Embsay Library, The Institute, Main Street, Embsay-with-Eastby, Skipton, BD23 6RE.
- Gargrave and Malhamdale Community Library, Gargrave village hall, West Street, Gargrave, Skipton, BD23 3RD.
- Grassington Community Library, Garrs Lane, Grassington, Skipton, BD23 5AT.
- Ingleton Library, Main Street, Ingleton, Carnforth, Lancaster, LA6 3HG.
- Settle Library, Limestone View, Lower Greenfoot, Settle. BD24 9RB.
- Skipton Library, High Street, Skipton, BD23 1JX.

Hambleton District

Council Offices:

- Hambleton District Council, Civic Centre, Stone Cross, Northallerton, DL6 2UU. Tel: 0845
 1211 555
- Libraries and Information Centres:
- Bedale Library, Bedale Hall. Bedale, DL8 1AA. Tel:
- Easingwold Library, Market Place, Easingwold, York, YO6 3AN.
- Great Ayton Library, 105b High Street, Great Ayton, Middlesbrough, TS9 6NB.
- Northallerton Library, 1 Thirsk Road, Northallerton, DL6 1PT.
- Stokesley Library, Town Close, North RoadRoad, Stokesley, Middlesbrough, TS9 5DH.
- Thirsk Library, Meadowfields, Chapel Street, Thirsk. YO7 1TH.

Harrogate Borough

- Council Offices:
- Harrogate Borough Council, Council Offices, Crescent Gardens, Harrogate, HG1 2SG. Tel: 01423 500600

Libraries and Information Centres:

- Bilton and Woodfield community Library, Woodfield Road, Harrogate, HG1 4HZ.
- Boroughbridge Library, 17 St James Square, Boroughbridge, YO5 9AR.
- Harrogate Library, Victoria Avenue, Harrogate, HG1 1EG.
- Knaresborough Library, Market Place, Knaresborough, HG5 8AG.
- Mashamshire Community Library, Mashamshire Community Office, Little Market Place, Masham, HG4 4DY.
- Nidderdale Plus Community Library, Station Squatre, Pateley Bridge, Harrogate, HG3 5AT.
- Ripon Library, The Arcade, Ripon, HG4 1AG.
- Starbeck Library, 68A High Street, Starbeck, Harrogate, HG2 7LW

Richmondshire District

Council Offices:

 Richmondshire District Council, Mercury House, Station Road, Richmond DL10 4JX. Tel: 01748 829100

Libraries and Information Centres:

- Catterick Garrison Library, Gough Road, Catterick Garrison, DL9 3EL.
- Colburn Library, The Broadway, Colburn, Catterick Garrison, Catterick. DL9 4RF.
- Hawes Library, The Neukin Market Place, Hawes, DL8 3RA.
- Leyburn Library, Thornborough Hall, Leyburn, DL8 5AB.
- Richmond Library, Queen's Road Richmond, DL10 4AE.

Ryedale District

Council Offices:

• Ryedale District Council, Ryedale House, Malton, YO17 7HH. Tel: 01653 600666

Libraries and Information Centres:

- Helmsley Library, Town Hall, Helmsley, York, YO62 5BL. Tel: 01439 770619
- Kirkbymoorside Library, Church House, 7 Martet Place, Kirkbymoorside, York, YO6 6AT.
- Malton Library, St. Michael Street, Malton, YO17 7LJ.
- Norton Library, Commercial Centre, Norton, Malton, YO17 9ES,
- Pickering Library, The Ropery, Pickering, North Yorkshire, YO18 8DY

North York Moors National Park (including part of Redcar and Cleveland) Council Offices:

- North York Moors National Park Authority offices, The Old Vicarage, Bondgate, Helmsley, YO62 5BP
- The Moors National Park Centre, Lodge Lane, Danby, Whitby, YO21 2NB
- Sutton Bank National Park Centre, Sutton Bank, Thirsk, YO7 2EH

Libraries and Information Centres:

- Guisborough Library, 90 Westgate, Guisborough, TS14 6AP
- Loftus Library, Hall Grounds, Loftus, Saltburn, TS13 4HJ

Scarborough Borough

Council Offices:

 Scarborough Borough Council, Town Hall, St Nicholas Street, Scarborough, YO11 2HG. Tel: 01723 232323

Libraries and Information Centres:

- Derwent Valley Bridge Community Library, 3 Pickering Road, West Ayton, Scarborough, YO13 9JE.
- Eastfield Library, High Street, Scarborough, YO11 3LL.
- Scalby Library, 450 Scalby Road, Newby, Scarborough, YO12 6EE.
- Scarborough Library, Vernon Road, Scarborough, YO11 2NN. Tel:
- Whitby Library, Windsor Terrace, Whitby, YO2 1ET.
- Filey Library, Station Avenue, Filey, YO14 9AE.

Selby District

Council Offices:

□ Selby District Council, Civic Centre, Doncaster Road, Selby, YO8 9FT. Tel: 01757 705101

Libraries and Information Centres:

- Selby Library, 52 Micklegate, Selby, YO8 4EQ.
- Barlby Library, Howden Rd, Barlby, Selby, YO8 5JE.
- Sherburn-In-Elmet Library, Finkle Hill, Sherburn-In-Elmet, West Yorkshire LS25 6AE.
- Tadcaster Library, Station Road, Tadcaster, LS24 9JG.

City of York

Council Offices:

West Offices, Station Rise, York, YO1 6GA

Libraries and Information Centres:

- Acomb Explore library, Front Street, York, Y024 3BZ
- Bishopthorpe Library, Main Street, York, YO23 2RB
- Clifton Explore Library, Rawcliffe Lane, York, YO30 5SJ
- Copmanthorpe Library, Village Centre, Main Street, York, YO23 3SU
- Dringhouses Library, Tadcaster Road, York, YO24 1LR
- Dunnington Library, The Reading Room, Church Street, York, YO19 5PW
- Fulford Library, St Oswald's CE School, Heslington Lane, York, YO10 4LX
- Haxby Explore Library, Station Road, York, YO32 3LT
- Huntington Library, Garth Road, York, YO32 9QJ
- Mobile library
- New Earswick Library, Hawthorn Terrace, New Earswick Children's Centre, York, YO32 4BY
- Poppleton Library, The Village, York, YO26 6JT
- Rowntree Park Reading Cafe, Rowntree Park Lodge, Richardson Street, York, YO23
 1JU
- Strensall Library, 19 The Village, York, YO32 5XS
- Sycamore House Reading Cafe, 30 Clarence Street, York, YO31 7EW
- Tang Hall Explore Library, Fifth Avenue, York, YO31 0PR
- York Explore Library, Library Square, York, YO1 7DS

Appendix 5G- Overview of Comments made at Drop-in Sessions

Location	Attendees	Main Enquiry Topics
Ripon	4	Restoration of old quarries in the Ripon area- Inert
· upon		waste
		Fracking and Pollution
		Site Allocations: Potgate- Status should be preferred.
Malton/Norton	14	Site Allocations: Whitewall, Cropton Quarry
IVIAILOTI/TYOTLOTT	'-	Fracking
		General information about the Plan
Skipton	4	General information about the MWJP
Scarborough	5	Fracking and waste products form the extraction
Coarboroagri		process.
		Potash
		Radon gas
Knaresborough	4	Fracking- concerns about ground water contamination
Tallaresbolough	-	Disposal of Hazardous waste
		Safeguards for aftercare schemes of fracking sites
Bedale	31	Local site enquiries
Tadcaster	5	Fracking
Taucasiei	3	General information about the Plan
		Site Allocation: MJP23, MJP31, MJP58, WJP04
York Council	12	Fracking and the potential for water contamination.
Offices	12	It was highlighted that not enough of the science was
Offices		known and therefore it is too dangerous.
		known and therefore it is too dangerous.
		Specific sites/areas, namely Duttons Farm at
		Poppleton in relation to the poor access onto the A59
		···
Northallerton	6	and the danger it would cause. General Information about the MWJP.
INOTHIAMETROIT	0	Site queries- MJP33, MJP60 and MJP43.
		Mineral rights- implications of mineral safeguarding
		areas and agricultural building developments.
Rufforth	50+	Majority of comments related to Harewood Whin. Key
Kullorul	30+	issues raised were: Noise/speed/size/quantity of
		trucks going through village; Smell of the site;
		Potential for IBA disposal from Allerton (the PC had
		seen/distributed Yorwaste's note) contaminating the
		ground etc; The need to look at alternative sites on
		A59 to serve as transfer station for Allerton Park; If it
		has to be at Harewood Whin, should build a road from
		rear of site to A59; If manage to enforce that trucks
		ı
		don't go through Rufforth, will cause major disruption/hazard to roundabout on outer ring road as
		it is too small to cope with large (size and quantity)
		vehicles; and the two undeveloped fields (one
		between HW and Rufforth, the other between HW
		· ·
Richmond	5	and B1224) should remain open and in GB.
MONITIONA	3	Aggregate supply- supply to neighbouring areas and increasing the use of secondary/ alternatives to
		,
		primary aggregates. Protection of NY area- Environmental Policies
	<u> </u>	FIDIECTION OF INTERIES ENVIRONMENTAL PONCIES

		Sites WJP01, MJP43, MJP17, MJP21 and MJP33	
Helmsley	15	Fracking	
Selby	2	Job opportunities arising as a result of the submitted mineral sites. General information about the MWJP.	
Whitby	3	Potash-consider redrawing the boundary of then National Park so that potash is outside of it. Fracking- environmental impacts	
Leyburn	23	WJP01- Harmby: a range of concerns were raised, mainly relating to the uncertainty over waste material and size/ scale of building and its visual impact. Expressions in support of the site were also made. MJP14- Reason for preferred site status. General discussion about site and their proximity to railways. Fracking- Specifically disposal of waste products as a result of the process (water, chemical etc). Mineral rights- implications of mineral safeguarding areas and agricultural building developments. General Information about the MWJP.	
Eggborough	3	Hensall site submission	
Total	186		

Appendix 5H- List of Respondents

Respondent		
Number	Name	
rtarribor	Samuel Smith Old	
	Brewery (Cunnane Town	
1461	Planning LLP)	
1100	Aggregate Industries	
	Aiskew and Leeming Bar	
377	Parish Council	
378	Aislaby Parish Council	
	Aldwark, Flawith & Youlton	
381	Parish Council	
	Allerston & Wilton Parish	
382	Council	
385	Amotherby Parish Council	
	Appleton-le-Moors Parish	
391	Council	
1068	Arthington Parish Council	
0704	Association of Greater	
3731	Manchester Authorities	
400	Barnby, Ellerby and	
408 409	Mickleby Parish Council Barton Parish Council	
409	Barugh (Great & Little)	
412	Parish Council	
1271	Beamsley Parish Council	
416	Bellerby Parish Council	
1326	Bewerley Parish Council	
427	Birstwith Parish Council	
421	Bolton Percy, Colton &	
433	Steeton Parish Council	
	Bradford Metropolitan	
75	District Council	
	Bramham cum Oglethorpe	
1069	Parish Council	
	Burton Salmon Parish	
457	Council	
	Byram-cum-Sutton Parish	
462	Council	
	Campaign for National	
3316	Parks	
294	Canal & River Trust	
	Carlton Husthwaite Parish	
470	Council	
4-7	Cattal, Hunsingore &	
474	Walshford Parish Council	
475	Catterick Parish Council	
1187	CEMEX	
2044	Central Bedfordshire	
3044	Charleng & Son	
2022	Chas Long & Son	
3023	(Aggregates) Ltd Cheshire West and	
3039	Chester	
1387	Cleveland Potash	
1307	Olevelatio Folasti	

	Commercial Boat	
2310	Operators Association	
	CPRE (Hambleton	
2215	Branch)	
2197	CPRE (Harrogate)	
	CPRE (North Yorkshire	
2173	Region)	
	CPRE (York & Selby	
1398	Branch)	
94	Craven District Council	
	Cromwell Wood Estate Co	
2781	Ltd	
499	Cropton Parish Council	
1033	CTC North Yorkshire	
3704	Cuadrilla Resources Ltd	
96	Cumbria County Council	
	Darley and Menwith	
774	Parish Council	
	District Councillor Leyburn	
3817	& Harmby	
33.7	Doncaster Metropolitan	
95	Borough Council	
92	Durham County Council	
	East & West Layton &	
519	Carkin Parish Council	
	East Cottingwith Parish	
2339	_	
	East Cowton Parish	
521	Council	
02.	East Riding of Yorkshire	
	Council and Hull City	
	Council (Joint Local Plan	
	Team Minerals and	
3756	Waste)	
526	Edstone Parish Council	
	Egdon Resources (UK)	
150	Limited	
121	Environment Agency	
537	Escrick Parish Council	
	Eskdaleside-cum-	
	Ugglebarnby Parish	
538		
365	FCC Environment	
1134	Fenstone Minerals Ltd	
552		
	Frack Free Kirkby	
3686	Moorside	
	Frack Free Malton &	
3869	Norton	
3684	Frack free Ryedale	
2970	Frack Free York	
	Friends of Ryedale Gas	
3690	Exploration - FORGE	
3689	Friends Of the Earth	
3330		

2982	Friends of the Earth	
566	Gargrave Parish Council	
	Gilling East, Ampleforth,	
	Stonegrave, Cawton,	
	Oswaldkirk & Nunnington	
	group of Frack Free	
3688	Ryedale	
3000	Great Langton Parish	
582	Meeting	
53	Hambleton District Council	
1102	Hanson UK	
594	Harmby Parish Council	
2040	Harrogate and District	
3849	Green Party	
0700	Harrogate and York	
3733	Development Limited	
200	Harrogate Borough	
330	Council	
222	Harrogate Friends of the	
362	Earth	
3709	Harrogate Greenpeace	
1523	Hartoft Parish Council	
	Harworth Estates (UK	
127	Coal Operations Ltd)	
603	Helmsley Town Council	
607	Hensall Parish Council	
112	Highways England	
1087	Hilton Parish Council	
120	Historic England	
	Hornby Castle Project and	
2930	Clutterbuck and Co	
621	Hornby Parish Meeting	
	Hovingham & Scackleton	
623	Parish Council	
113	Howardian Hills AONB	
631	Husthwaite Parish Council	
- 331	Huttons Ambo Parish	
636	Council	
250	Igas Energy Plc	
3703	INEOS Upstream Ltd	
3703	Inland Waterways	
	Association - North Riding	
3732	Branch	
1161	James Stockdale Ltd	
1101		
	Keep Kirkford and	
2070	Wiseborough Green	
3870	(KKWG)	
2771	Kent County Council	
650	Kiplin Parish Meeting	
	Kirby Hill, Little Ouseburn	
	& Thorpe Underwood	
734	Parish Council	
658	Kirk Smeaton Parish	

		Council
ncil		Kirkby Fleetham with
th,	713	Fencote Parish Council
.,	7.10	Kirkbymoorside Town
iton	717	Council
itori	7 17	Knaresborough Town
	710	Council
	719	
	54	Lancaster City Council
11	724	Lawkland Parish Meeting
uncil	130	Leeds City Council
	727	Leyburn Town Council
il	1135	Lightwater Quarries Ltd
	3054	Liverpool City Council
	2192	Local Access Forum
		Low Dinsdale Parish
	980	Council
		Lower Wensleydale Ward
		Member- Richmondshire
he	3992	District Council
	756	Luttons Parish Council
е	3748	Meldgaard UK Ltd
		Merseyside Environmental
		Advisory Service (advisors
		to Livepool, Knowsley,
cil		Halton, Sefton, St Helens
il	3701	and Wirral Councils)
"	0701	Messrs Stubbs, Dennison,
	3751	Barker and Raine
	77	Middlesbrough Council
and	11	Minerals Products
and	115	
	113	Association
g		Ministry of Defence /
ton	111	Defence Infrastructure
	114	Organisation
3	0.40	Mone Brothers
uncil	342	Excavations Ltd
	700	Morton-on-Swale Parish
	780	Council
	0=00	Mulberry Homes
	3730	(Yorkshire) Ltd
		National Grid Gas and
ding	61	Electric
	119	Natural England
		Nether Poppleton Parish
	1096	Council
		Nether with Upper
		Poppleton Neighbourhood
	3713	Plan Committee
		Newby & Scalby Parish
ourn	790	Council
	1351	Newby Hall Estate
		NHS Clinical
		Commissioning Group -
	1035	Vale of York
	. 338	1 2 2 0

2768	Norfolk County Council	
2.00	North East Lincolnshire	
2774	Council	
2771	North Stainley-with-	
670	_	
3046	North Tyneside	
3040	North Tyneside North York Moors	
359	Association	
333	North Yorkshire	
697	Geodiversity Partnership	
091	Northallerton Town	
671	Council	
295	Northumbrian Water Ltd	
2854		
2004	Norton Action Group	
670	Norton-on-Derwent Town	
672	Council	
680	Oulston Parish Meeting	
797	9	
3735	Parker Brothers	
0.400	Peel Environmental	
2180	Limited	
3734	Peel Gas and Oil	
132	Pendle Borough Council	
	Petroleum Safety Services	
2145	Ltd	
57	Plasmor Ltd	
	Poppleton Junior Football	
3219	Club	
2285	R & I Heugh	
	Ramblers Association-	
	East Yorkshire & Derwent	
3831	Area	
	Ribble Valley Borough	
126	Council	
	Richmondshire Ward	
3783	Member- Leyburn	
819	Ripley Parish Council	
2488	River Foss Society	
1112	RSPB North	
	Rufforth and Knapton	
1097	Parish Council	
	Rufforth with Knapton	
	Neighbourhood Planning	
3720	Group	
116	Ryedale District Council	
3846	Ryedale Liberal Party	
	SABIC	
1338	PETROCHEMICALS	
	FLINOCIILIVIICALO	
	Scarborough Borough	
286		
286	Scarborough Borough	
286 3851	Scarborough Borough Council	
	Scarborough Borough Council Scarborough Climate	

836	Scruton Parish Council
	Seamer & Ayton
	(Hambleton) Parish
837	Council
74	Selby District Council
3754	Settrington Estate
842	Settrington Parish Council
1140	Sibelco
1098	Skelton Parish Council
	South Lakeland District
73	Council
2767	South Tyneside Council
	Stirton-w-Thorlby Parish
875	Meeting
	Stobart Biomass Products
3076	Limited
3775	Stonebridge Fishing Lakes
	Stonegrave Parish
878	Meeting
	Strensall & Towthorpe
879	Parish Council
2840	Stubbs, Raine & Dennison
	Stutton with Hazlewood
880	Parish Council
317	Tarmac
222	Tees Valley Unlimited
333	(Joint Strategy Unit)
2921	The Coal Authority The Strickland Estate
1363	Thirsk and Malton MP
891	Thirsk Town Council
031	Thormanby Parish
895	Meeting
	Thornton le Dale Parish
897	Council
2812	Trans Pennine Trail Office
916	Ulleskelf Parish Council
	United Kingdom Onshore
3997	Oil and Gas (UKOOG)
327	United Utilities
	Upper Poppleton Parish
918	Council
1157	W Clifford Watts & Co Ltd
	Ward Member Hambleton
3769	District Council
	Washburn, Timble Great &
	Little, Norwood, Fewston
	and Blubberhouses Parish
936	Council
943	Well Parish Council
040	West Tanfield Parish
948	Council WH Parker Partnership
3753	WH Barker Partnership

2685	Whinthorpe Development Ltd and Halifax Estates Co	
	Whitby (Part) Town	
954	Council	
2760	White Quarry Farm	
968	Womersley Parish Council	
1114	Woodland Trust	
2968	York Green Party	
	York Liberal Democrat	
3744	Group	
1519	York Outer MP	
252	York Potash	
	Yorkshire Dales National	
131	Park	
2239	Yorkshire Water Services	
128	Yorkshire Wildlife Trust	
129	Yorwaste Ltd	

In addition to those respondents above 393 Individuals responded to the consultation.

Appendix 5I: Summary of represnetations (Preferred Options)

Summary of representations (Preferred Options)

The following table presents a condensed summary of comments received at preferred options stage, together with a response by the Joint Plan Authorities.

A more comprehensive summary of comments received is available on the Joint plan webpage www.northyorks.gov.uk/mwjointplan

Summary of the comments received	Authorities response and action taken in relation to addressing comments
Chapter 1 Background and Chapter 2 : Context	
Responses received in relation to these chapters were limited. Responses expressed both support for and objection against the policies in the Plan.	Noted. Specific comments will be considered under relevant polices within the Plan.
Some representations identified specific evidence papers and documents which were considered important for the Joint Plan to take into account.	These evidence papers and documents were considered and where relevant have fed in to the evidence base for the plan and been used in the progression of specific policies.
Some responses considered that the Spatial portrait required additional text to fully reflect the Plan area.	These comments, where relevant have been included within the Spatial Portrait and context of the Plan.
Chapter 3: Issues and Challenges	
Both views in support for and objection against the Issues and challenges identified in the Plan were received.	Noted
The section doesn't take account of Hydrocarbon Development	The issues and challenges a summary is intended to provide a general overview of these matters. Further information, where appropriate, is contained in relevant sections of the Plan.
Chapter 4: Vision and Objectives	
Views both in support for and against the vision were received.	Noted
Specific comments relating to fracking were received.	Management of fracking waste and locational criteria for oil and gas development is addressed in oil and gas policies and waste policies in the Plan. Other policies in the Plan provide for protection of the environment but the role of other regulators needs to be recognised. The points raised are too detailed for inclusion in the vision and, where relevant, these matters are addressed in oil and gas policies.
The vision should include a target to increase recycling to 95% by 2025 by embracing new technologies.	This target is not considered realistic at the present time.
The vision should include specific reference to the need for protection of groundwater quality and resources.	Groundwater quality and resources are included within the overall term 'environment' in the 4 th line of criterion iv. It is not practicable to reference all specific issues in the vision, which provides overall direction for the Plan.
The vision should be stronger in relation to habitat connectivity and land scape scale restoration.	It is agreed that the text of criterion viii should be changed to strengthen the reference to ecological networks and landscape scale where practicable to help deliver such benefits where opportunities arise. This

	matter is also addressed in Restoration and aftercare policy D10.
The vision should include a reference to the need to redevelop and restore and regenerate brown field sites.	This is not agreed. It is considered the priority should be to restore sites to an agreed condition. Further development aspirations re matters more appropriately dealt with by district and Borough Councils
The vision should seek to stop burning of fossil fuels.	This would not be consistent with national policy
The vision should recognise that development is dependent on the availability of transport networks	Agreed that this should be reflected in the text
Criterion iii - in trying to identify a good match between locations of minerals supply and demand account should be taken of environmental factors. Suggest amending text to 'Where geological, ENVIRONMENTAL and infrastructure considerations allow'	It is agreed that the text should be changed to reflect these points
Criterion vi - reference should be made to the World Heritage Site at Fountains Abbey/Studley Royal as is of international importance. Suggest amending the last sentence to 'North York Moors National Park, the historic City of York AND THE HISTORIC CITY OF YORK AND THE WORLD HERITAGE SITE AT FOUNTAINS ABBEY/STUDLEY ROYAL.'	It is agreed that the text should be changed to reflect these points
The archaeological resource of the Vale of Pickering, the Yorkshire Wolds, the North York Moors and Tabular Hills, and the Southern Magnesian Limestone Ridge and The World Heritage site at Fountains Abbey/Studley Royal are shown as requiring protection, these should also be included within the vision and objectives.	It is not considered necessary to refer to all specific areas for protection in the vision. These are addressed in specific polices in the Plan where relevant.
Marine aggregates should be included as a priority in the vision as there are facilities being developed for dealing with increased amounts and also delivering them to markets.	Significantly increased supply of marine aggregate into the Plan area itself is considered unlikely over the plan period
Reference to health and public heath should be considered in the vision.	It is agreed that reference to health should be included in criterion vii of the vision
In iii, the term 'a good match' is not acceptable. The aim should be the 'very best possible match' in terms of location, demand, cost of developing a site and future of the site. In iv, the term 'adequate transportation networks' is used but no indication of the need or intention to put new roads in place is given. In v, the terms 'where practicable' and 'adequate' are used but the	The term 'a good match' reflects that there are wide range of constraints to achieving this. Reference to transport networks is to existing networks. The terms where practicable and adequate reflect the existence of a wide range of constraints which influence the locating of development

Vision should be aiming for the best option.	
A range of responses where received in relation to the objectives. These mainly related to the compatibility of specific types of development, including hydrocarbons, with the objectives of the plan.	Detailed responses to specific representations are available in the full Consultation response report.
The policy map should reference Policy M08 against sand and gravel in the legend.	agreed
Recognise key links to the transport network for movement of marine aggregates.	As the policies in the Plan do not assume a significantly increased contribution of supply into the area from marine sources it is not considered appropriate to reflect this on the key diagram.
Limited comments to the monitoring process were received.	These have been considered in the development of the Monitoring indicators.
Chapter 5: Minerals	
Aggregate Supply	
The Plan area should not supply other areas outside the Plan area. Exports should be limited; more emphasis should be placed on use of secondary and recycled material and marine aggregates.	National Policy requires Minerals Planning Authorities to plan for strategic cross boundary movements as part of a managed system of aggregates supply. Marine aggregates are addressed in Policy M11
Approach to supply of aggregates is supported	Noted
Policy M01: Broad geographical approach to supply of aggregates	
Suggested wording amendments to criterion 1 and 3 (0120/0110) specifically criterion 3 should identify the primary considerations for sand and gravel extraction in York.	Amended
Ensure Adequate supply of minerals	One of the key roles of the Plan is to secure future supply of minerals
Policy is supported, particularly extraction close to markets	Noted
Reference should be made to other special landscapes e.g. southern Magnesian limestone ridge and vale of Pickering. An appropriate mix of restoration is needed	It is not considered appropriate or practicable to refer to other specialist landscape features in this policy which is providing a high level strategic steer to aggregates extraction. Other policies in the Plan provide protection to landscape.
Policy should include a phrase such as 'ALLOCATIONS WILL BE SUPPORTED WHERE RESTORATION HAS THE POTENTIAL TO CREATE LARGER CONNECTED AREAS OF PRIORITY HABITAT.'	A wide range of considerations will be relevant to the allocation of sites and it is not considered appropriate to reference this specific consideration in the policy. Minerals site restoration, including the potential for strategic scale restoration is addressed elsewhere in the Plan.
Extraction in York shouldn't be limited to 'small scale'	Geological information suggests that resources of good quality sand and

	gravel in York are relatively scarce, relatively highly fragmented and subject of a significant degree of environmental and other constraints to working. It is therefore expected that the potential for future working, if any, is likely to be for small scale extraction only and hence it is appropriate to acknowledge this in the Policy.
The words 'where necessary' in point 2) should be removed, as ANOBs are afforded the same weight at National Parks in the NPPF in terms of the major development test. If an extension of time is required the major development test should be applied as a matter of course to prevent any additional environmental harm and to ensure the appropriate mitigation measures are applied as necessary.	It is agreed that the reference to 'where necessary' should be removed. However, it is considered that further clarification of the relevance of the major development test in this context should be provided later in the Policy.
Include reference to safeguarding waste sites for secondary aggregates	This is addressed in Chapter 8 of the Plan
M02: Provision of sand and gravel	
Include the words 'at least' when referring to maintaining an appropriate landbank	Agree- include reference within the text.
Support the approach	Noted
Utilise recycled aggregates for maintaining a 7 year landbank rather than through a mid-term review. Include Marine Aggregates within the Policy	Assumptions about the likely future role of secondary, recycled and marine aggregate have been taken into account in the approach to demand forecasting set out in the Local Aggregates Assessment. Other policy in the Plan encourages the increased use of such materials.
Objects to the approach and SA of policy	Noted. SA comments considered through the SA process
Before including sites in the Plan levels of resources should be verified and evidence submitted to prevent the Plan being based on inaccurate evidence. Consider the impacts of extraction.	This point is dealt with in the site allocations section, if a site is put forward evidence relating to the level of reserve needs to be provided before the site considered for allocation. Site specific issues are dealt with in the Site Assessment process.
Include support within the policy for allocations which have potential for restorations to create large connected areas of priority habitat	Minerals site reclamation and habitat creation are addressed elsewhere in the Plan and it is not considered appropriate to identify them here as the Policy is concerned with the scale of future requirements, not how they may be delivered.
Limit extraction to only what is required in the Plan area.	National Policy requires Minerals Planning Authorities to plan for strategic cross boundary movements as part of a managed system of aggregates supply.
Suggest a 5 year review cycle as standard with flexibility for	There are a range of uncertainties about the actual future extent of

earlier review.	demand that may arise and it is considered appropriate to retain a degree of flexibility to respond to this.
M03: Overall distribution of sand and gravel provision	of flexibility to respond to triis.
This policy could put pressure for development in environmentally sensitive areas resulting greater threat that an approach allowing extraction from all parts of the Plan area. Welcome the intention that if it is not possible to meet the overall provision through the granting of planning permission on allocated sites that the requirements will be met across both areas in combination. This will ensure there is not pressure for increased sand and gravel extraction in the more environmentally-sensitive areas to meet the demands from outside the County.	This concern is noted. It is considered that, in common with other types of minerals resources present in the Plan area, sand and gravel resources partly overlap with a range of sensitive locations, designations and heritage assets, some of which are of large geographical extent. Later policies in the Plan seek to ensure that, so far as practicable future requirements for sand and gravel are met through the identification of particular sites or areas and this, along with the Development Management policies in the Plan, provides a mechanism to help ensure that the impacts of any future sand and gravel working, wherever it is proposed, would not lead to unacceptable impacts. The supporting text has been revised to clarify this.
Objects to the policy and associated Sustainability Appraisal	Sustainability comments taken forward through the SA process.
Include reference to marine aggregates	Assumptions about the potential future contribution from these sources of supply have been taken into account in delivering a demand forecast (as set out in the Local Aggregates Assessment). Other policies in the Plan support the increased use of these materials.
Policy is supported	Noted
Site Allocations should provide adequate information on available resources.	Noted. The impacts of sites in considered as part of the Site Assessment Process. This is also addressed in the relevant aggregates supply policies in Chapter 5.
M04: Landbanks for sand and gravel	
The policy is supported	Noted.
Concerned about the potential for changes in circumstances to result in discounted sites being developed in the longer term.	Noted. This would be a matter to address if necessary in the future review of the Plan and through the assessment of the suitability of individual sites.
MJP43 is not economically viable and is not required until 2025.	Noted. Sites are assesses through the Site assessment process.
The YDNPA will continue to make provision of crushed rock into and beyond the sub-region.	Noted.
M05:Provision of crushed rock	
The policy is supported.	Noted
Agricultural lime products should be included	Production of crushed rock for use as agricultural lime already takes place in the Plan area and this is expected to continue, but it is not considered

	necessary to state this in the Policy.
Policy goes against climate change objectives. Extraction will be less if planning to conserve resources.	National policy requires Plans to address future supply requirements for aggregate.
Policy should include support for sites where restoration has the potential to create larger connected areas of priority habitat.	This policy is concerned with the overall scale of provision of crushed rock that should be made. Other policies in the Plan deal with minerals site restoration and habitat creation.
Amend to include "at least" to reflect pp145 of the NPPF.	Noted
The inclusion of separate provision for Magnesian Limestone and the identification of a separate landbank for this type of crushed rock could increase pressure for mineral extraction in an area of known archaeological importance as there is a concentration of designated and undesignated heritage assets along the Southern Magnesian Limestone Ridge. Concerned about inclusion of this new approach as in the past a separate provision for Magnesian Limestone has not been a policy requirement. It is recognised that some of the demand for this type of crushed rock could be met from other sources.	This concern is noted, it is considered that, in common with other types of mineral resources present in the Plan area, crushed rock resources including Magnesian Limestone, partly overlap with a range of sensitive locations and designations including important natural environment designations and heritage assets, some of which are of large geographical extent. This includes the Southern Magnesian Limestone ridge which is important for the historic landscapes and designated and undesignated heritage assets it contains. Later policies in the Plan seek to ensure that, so far as practicable, future requirements for Magnesian Limestone is met through the identification of particular sites or areas and this, along with the Development Management policies in the Plan, provides a mechanism to help ensure that the impacts of any future working, wherever it is proposed, would not lead to unacceptable impacts. The supporting text is revised to clarify this.
Suggest a 5 year review cycle as standard with flexibility for earlier review.	There are a large range of uncertainties about the actual future extent of demand that may arise and it is considered appropriate to retain a degree of flexibility to respond to this.
M06: Landbanks for crushed rock	
The inclusion of a separate landbank for this type of crushed rock could increase pressure for mineral extraction in an area of known archaeological importance as there is a concentration of designated and undesignated heritage assets along the Southern Magnesian Limestone Ridge. It is recognised that some of the demand for this type of crushed rock could be met from other sources. Support the intention that that there should be no requirement for the reserves of crushed rock to be met from sites within the AONBs and National Park.	This concern is noted, it is considered that, in connection with other types of minerals resources present in the Plan area, crushed rock resources including Magnesian Limestone partly overlap with a range of sensitive locations and designations including important natural environment designations and heritage assets, some of which are of large geographical extent. This includes the Southern Magnesian Limestone ridge which is important for the historic landscapes and designated and undesignated heritage assets it contains. Later policies in the Plan seek to ensure that as far as practicable, future requirements for Magnesian Limestone is met through the identification of particular sites or areas and this, along with

The policy is supported.	Development Management policies in the Plan, should provide for an appropriate degree of protection. Clarification of this matter has been provided in the supporting justification for Policy M05. Noted
Policy should include support for sites where restoration has the potential to create larger connected areas of priority habitat.	Minerals site reclamation and habitat creation are addressed elsewhere in the Plan and it is not considered appropriate to identify them here as the Policy is concerned with the scale of future requirements, not how many may be delivered.
M07: Meeting concreting sand and gravel requirements	
Evidence suggests that there is likely to be a significant increase in house building in the Plan area, therefore the Plan should provide flexibility for an increase in demand.	Expected housing growth is reflected in the forecast of demand for aggregate as set out in the Local Aggregate Assessment.
Comments regarding sites MJP43, MJP06, MJP07, MJP14, MJP21, MJP35 and MJP17	Comments and concerns about specific sites are dealt with under assessment of sites.
The policy is supported	Noted
As there has been no assessment of the degree of harm which the proposed allocations may cause to the historic environment or what measures the Plan may need to put in place in order to ensure any harm is minimised. To ensure that these developments principles are effectively tied into the Local Plan the following text should be added to Policy M07 'PROPOSALS FOR THE DEVELOPMENT OF THESE SITES WILL BE REQUIRED TO TAKE ACCOUNT OF THE KEY SENSITIVITIES AND INCORPORATE THE NECESSARY MITIGATION MEASURES THAT ARE SET OUT IN APPENDIX 1' Such an approach would help provide certainty to both potential developers and local communities about precisely what will, and will not, be permitted on those sites.	A Historic impact assessment of sites is to be carried out before publication. Any output will be considered thought the Site Assessment process. It is agreed that the suggested wording be referred to in the policy.
Include allowance for marine aggregates to meet some of the requirements	This is addressed in the evidence base for the Plan in the Local Aggregates Assessment. A significant increase in supply of marine aggregate directly into the Plan area is not expected in the short to medium term, although support in principle for use of marine aggregate as an alternative to primary aggregate is provided in Policy M11.

The policy should re consider which sites better fit with the	All sites have gone thought the same assessment criteria.
requirements and timescales for delivery. The cumulative impacts	The potential for cumulative impact is addressed in the assessment of
of sites should also be considered.	sites.
Supports the inclusion of sites	Noted
The policy would result in oversupply of resources. If resources are needed these should be identified through the mid-term review. There is no requirement to plan beyond the life of the Plan.	National policy requires the maintenance of a landbank of at least 7 years for sand and gravel. In order to help demonstrate in the Plan how an adequate landbank can be maintained throughout the period to 2030 it is necessary to identify how, where practicable, further permissions could come forward to achieve this. The Plan recognises that a degree of flexibility will be required and that a review of requirements may lead to a need to need to revise the approach but the phased approach to provision should ensure that permission is not granted unnecessarily. It should also be acknowledged that the 7 year landbank is not intended to represent a limit on the grant of further permissions.
M08:Meeting building sand requirements	
The Policy and inclusion of sites is supported.	Noted
To ensure the key sensitivities and mitigation measures for the sites identified in the policy is tied into the local policy include the following text: 'PROPOSALS FOR THE DEVELOPMENT OF THESE SITES WILL BE REQUIRED TO TAKE ACCOUNT OF THE KEY SENSITIVITIES AND INCORPORATE THE NECESSARY MITIGATION MEASURES THAT ARE SET OUT IN APPENDIX 1'	It is agreed that the suggested text is referred to in the policy.
M09:Meeting crushed rock requirements	
To ensure the key sensitivities and mitigation measures for the sites identified in the policy is tied into the local policy include the following text: 'PROPOSALS FOR THE DEVELOPMENT OF THESE SITES WILL BE REQUIRED TO TAKE ACCOUNT OF THE KEY SENSITIVITIES AND INCORPORATE THE NECESSARY MITIGATION MEASURES THAT ARE SET OUT IN APPENDIX 1'	It is agreed that the suggested text is referred to in the policy.
MJP03 is not supported	This site has been withdrawn
The policy and inclusion of site allocations is supported.	noted
The policy should be made up of sites and not include preferred areas.	The Plan allocates specific sites where practicable to secure the future supply of minerals. Areas are identified where specific sites could not be

	identified, in line with national policy.
M10: Unallocated extensions to existing quarries	
Adequate provision of building material should be made available	Noted
Include the sentence 'EXTENSIONS WILL BE SUPPORTED WHERE RESTORATION HAS THE POTENTIAL TO CREATE LARGER CONNECTED AREAS OF PRIORITY HABITAT.'	It is considered that such an approach may unreasonably restrict the potential for otherwise suitable proposals to come forward. Support for creation of priority habitat, including at a strategic scale, where opportunities arise is provided elsewhere in the Plan.
To take account of small scale sites include a new threshold of 1mt to provide maximum flexibility. exclude sites within National Parks and AONBs.	This policy already provides a high degree of flexibility by supporting the principle of extensions to sites, regardless of scale, where relevant criteria can be met.
The policy is supported	Noted
Include reference to the major development test (pp116 NPPF)	It is not considered necessary to refer to this specifically within the Policy. The supporting justification provides further guidance on the approach to be followed in these protected areas, cross referencing the Major Development Test.
M11: Supply of alternatives to land won primary aggregates	
Use the stockpile at Kellingley Colliery as Secondary Aggregate.	Such development would be supported in principle under Policy M11 as currently worded, provided it met the criteria in the policy.
The Use of recycled aggregates in snot restricted to 'low quality' aggregate for use as bulk fill.	It is agreed that the text should make reference to the potential for some secondary and recycled aggregate to be used for higher grade end uses.
The inclusion of parts 4 and 5 would increase transport distances and cost. A more flexible approach is needed.	It is considered that in some circumstances aggregate quarries can comprise suitable locations for these activities and supporting this provides more flexibility for the delivery of increased supply of alternatives to primary minerals in a range of locations, The supporting text indicates that to be appropriately located such sites should be well located in relation to the road network to help minimise impacts.
Policy is supported.	Noted
Include reference to waste management sites which recycle secondary aggregates	Policy support for the production of recycled aggregate at waste management sites is provided through Policy W05.
The policy should state that proposals for marine aggregates to replace land-won resources will be supported.	Although it is not expected that there will be a significant increase in importation of marine aggregates into the Plan area over the Plan period, it is agreed that the policy should acknowledge the potential for this and support the principle of ancillary infrastructure if needed to facilitate their use, with corresponding reference also made in the supporting text.

Oppose proposals to increase marine aggregates.	The Plan does not assume an increased contribution of supply from such sources over the plan period.
Include links to other relevant policies- biodiversity and water.	Links are already included.
The landscape character of some areas in North Yorkshire and the significance of some of its heritage assets is the result of previous extractive and industrial activities. In these cases waste from these processes can now contribute to the distinctive character of the local area and may be of archaeological importance. Any proposals for reworking such areas should be assessed for the potential harm the reworking may have on landscape character and the significance of heritage assets. It is suggested that Criterion 2 is amended to 'provided it would not involve disturbance to restored ground, OR LOSS OF A FEATURE WHICH HAS BECOME ASSIMILATED INTO, OR IS CHARACTERISTIC OF, THE LOCAL LANDSCAPE, OR IS OPF ARCHAEOLOGICAL VALUE.'	It is agreed that the suggested text would provide helpful clarification of the proposed approach.
M12: Continuity of Supply of silica sand	
The greater and national importance of silica sand (and industrial minerals) should be recognised in the Plan. The economic importance of silica sand is a wider that local consideration and it should be given great weigh in encouraging future supply from within the area rather than less weigh compared to aggregates.	It is agreed that Policy M12 and supporting text should be revised to make stronger reference to the national supply situation for silica sand for glass manufacture and the role of the Plan area in maintaining supply. It is not agreed that this is a more important matter in the context of planning in the North Yorkshire area than the supply of aggregate. They are both significant matters to be addressed in the Plan.
Silica sand can be subject to nationally significant infrastructure projects.	Noted. Reference to NSIPS added into introductory text.
Wording suggestions to emphasise the importance of silica sand, its scarcity and limited availability, no alternative to supply and the economic benefit, both locally and nationally, as well as the constraining of resources by national and international designations (specific wording is suggested).	A short evidence paper on silica sand has been produced and the outcome has been referenced within the policy justification text.
Insufficient evidence to justify the assumption that there is existing availability of resources from elsewhere to meet current national demand. This view is not shared by other MPAs.	A short evidence paper on silica sand has been produced and the outcome has been referenced within the policy justification text.
Site specific comments.	These are considered as part of the Site Assessment Process.

Ensure adequate supply	Noted
Reservations about the policy	Noted
The Plan is more positive to the needs of other minerals than for silica sand, despite its greater scarcity and national importance. The Plan should seek to secure alternative silica sand resources. Large amounts of silica sand are transported from Norfolk into the North Yorkshire Plan area. Modifications to the text are suggested.	Short evidence paper produced. Results reflected in the Policy. Amended text added to the text.
Objects to the policy – need to be re worded	Silica sand evidence paper produced and the policy and text amended.
Concerned about SPA and SSSI if extraction occurs. Consider the protection of Peat. An appropriate assessment would be required.	Reference included within the text.
M13:Continuity of supply of Clay	
Site specific comments	Considered though the Site Assessment process
Restoration of sites in not addressed	Restoration is covered in policy D10. Clay in policy M14 is not a primary mineral and can be used for reclamation on site.
Ensure the policy includes specific reference that the sites proposed will need to take account of the key sensitivities and mitigation measures set out in appendix 1.	Text added to policy.
Support the policy	Noted
Include a sentence to allow use of unallocated clay at Plasmor Blockworks to ensure security of supply.	Policy currently states 'existing manufacturing facilities' which includes Plasmor.
M14: Incidental working of Clay in association with other minerals	
Ensure adequate supply to support building of new housing	Noted
Restoration of sites in not addressed	Restoration is covered in policy D10.
Policy is supported	Noted
M15 Building stone	
Policy is supported	Noted
Due to tight regulatory and financial constraints on the industry it is unlikely that new sites could be established In designated areas.	2 active building stone quarries currently operate in NYMNP so the policy does not need to be amended.
Site specific comments	Considered as part of the site assessment process.
Ensure adequate supply	Noted. This is addressed in the Policy.

Hydrocarbon section - (policies M16, M17 and M18 combined)	
Consistency with national policy, onshore hydraulic fracturing regulations etc e.g. major development test (fracking deeper than 1200m not major development), Don't apply requirement to demonstrate consideration of other licensed options first, Don't apply surface protections to other designated areas. Need to recognise that exceptional circumstances may apply	Whilst consistency with national policy and relevant legislation is an important consideration, it is also important to ensure that a range of other key assets in the Plan area, which are important to its distinctiveness and attractiveness to residents and visitors as well as for their own sake, are given a high degree of protection. It is agreed that reference to consideration of other options should be removed. Policy should be reworded to provide more clarity on the approach to be taken in relation to surface and underground development and in relation to application of the major development test.
Be clearer on differences between different types of unconventional gas, and between conventional and unconventional, and what types of policy approaches apply	It is agreed that the policies should, where relevant, be amended to provide greater clarity on the distinction between conventional and unconventional hydrocarbons and, where relevant, different forms of unconventional hydrocarbons
Be clearer on the distinction between policies/issues that apply for the 3 main phases of oil and gas development	It is agreed that the policies should, where relevant, be amended to provide greater clarity on the distinction between the main phases of hydrocarbons development.
Be clearer on the terminology used in relation to aspects such as decommissioning (rather than sealing), high volume hydraulic fracturing applies to unconventional whereas hydraulic fracturing could apply to both conventional and unconventional	It is agreed that the policies and text should be amended to clarify this terminology.
Need to address well completion and well testing, which may form part of the exploration process and which may include hydraulic fracturing. Drilling and well testing/completion may fall within exploration and appraisal. Production stage may also need to include maintenance of wells, which may involve workovers.	It is agreed that this should be clarified in the supporting text.
Shouldn't have a presumption against development of unconventional hydrocarbons within the specified areas as a matter of strategic policy	It is important to ensure that a range of key assets in the Plan area, which are important to its distinctiveness and attractiveness to residents and visitors as well as for their own sake, are given a high degree of protection. It is agreed that policy could be reworded to provide more clarity on the approach to be taken for different forms of hydrocarbons development in relation to protected areas.
Need more flexible policy approach for exploration stage	Whilst proposals for exploration of hydrocarbon development may be of relatively short term duration, it is considered that, given the range of

	sensitive assets in the area and the potential for exploration activity to give rise to significant adverse impact, the potential for a more flexible approach may be limited. However it is agreed that further flexibility for exploration for unconventional hydrocarbons, where hydraulic fracturing is not involved, would be appropriate.
Don't try to apply to all hydrocarbons controls which are only intended to apply to fracking. Need more explanation of what controls apply to what forms of development	It is agreed that the policies should provide for greater distinction between the different main types of hydrocarbon development.
Identify extent of PEDLs in the Plan and explain their consequences, including in terms of access rights.	It is agreed that updated information on PEDLS should be provided in the supporting text.
Make reference to need for cross boundary consultation when proposals are near to MPA boundary	It is agreed that, given the cross-boundary extent of a number of PEDL areas, this should be reference in the supporting text.
Need to recognise that all landscapes have value - European landscape convention	This is already acknowledged elsewhere in the text of the Plan.
Need to reflect lower visual impact of production stage	This will be a matter to consider when assessing individual proposals for compliance in relation to the policies. It is considered important to have a robust policy framework in place.
Don't need to address cumulative impact in policy - leave to DM policies	Given the specific characteristics of hydrocarbon development, particularly unconventional hydrocarbon development, it is considered important to address cumulative impact as a specific issue.
Don't need to duplicate restrictions imposed by primary legislation	It is considered important to include a comprehensive policy approach in the Plan given the potential scale and nature of development that could occur and in order to provide greater clarity to potential developers and other users of the Plan. It is agreed that the supporting text should provide further clarification on the role of other regulators and the relationship between their roles and the planning system.
M16 conflicts with D04 which allows exceptional circumstances	It is agreed that the wording of M16 should be revised to provide greater consistency.
Should not require consideration of alternatives outside NP and AONBs	It is agreed that this requirement should be removed from the Policy.
Policy should be consistent with national Green Belt policy	It is agreed that the wording relating to protection of the Green Belt should be revised for greater clarity.
Pipelines should be required to be "acceptable" rather than least environmental impact	It is agreed that the Plan should recognise that a number of practical constraints could influence routing of pipelines and that the wording of the supporting text should be revised to reflect this.

Mention need for national energy security more prominently in supporting text	It is agreed that this should be referred to in the introductory text as part of national Government's rationale for a diverse range of sources of energy supply.
M17 should require an assessment, not robust assessment as not necessary to provide as much detail at planning stage as for other regulatory regimes	It is agreed that the policy wording should be revised to make reference to robust monitoring and control. However, it is considered that reference to assessment should remain as not all matters are addressed by other regulators.
Shouldn't require 'no harm' to water EA will control this and will accept non-hazardous pollutants	It is agreed that the wording should be revised to remove reference to 'no harm'.
Delete ref to policy M16 in M17 as it duplicates criterion 4 of M17 Policy should allow for wells to remain suspended whilst other exploration activity takes place in the area as may need revisiting - add ref to 'wells that are not to be retained for further hydrocarbon development are sealed	Agreed. This is addressed through the revised structure of the Policy. It is agreed that this should be reflected in the wording of policy relating to restoration of hydrocarbon development.
Add ref in M17 to where wells are to be retained for further hydrocarbon development, that measures are put in place to prevent contamination of ground and surface waters and emissions to air, where this is not controlled by other regulatory regimes.	See above
M18 production phase needs flexibility - transfer to underground gas grid not always possible	It is considered appropriate to retain a presumption that transport to remote facilities should be via underground pipeline and the proposed policy provides flexibility for development of other processing infrastructure where transfer directly to the gas grid is not practicable.
Coordination may not be viable. Benefits need to be weighed against additional infrastructure which may be required, may be issues outside operator control – e.g. landownership	Noted. It is considered appropriate to continue to support coordination in use of infrastructure in the interests of minimising overall impacts. The proposed policy wording provides an element of flexibility in the delivery of production and processing facilities.
Transport by pipeline should be 'wherever possible' (including for Policy M19)	It is agreed that policy should recognise that a number of practical constraints could influence routing of pipelines and that the supporting text to the policy should be revised to reflect this. However, it is considered that a presumption in favour of transport by underground pipeline should be retained in order to help minimise overall impacts of development.
Should refer to well decommissioning rather than sealing	Noted. It is agreed that the terminology should be changed.
The Plan should focus on the exploration stage and development of a vision for future stages	Whilst it is accepted that there are significant uncertainties at this stage about the outcome of any further exploration work, it is considered

important that the Plan sets out a comprehensive approach at this stage, bearing in mind the potential for the Plan to be reviewed in the light of changing circumstances including significant new evidence.
It is agreed that specific reference to this could be made in the policy and supporting text.
It is agreed that further consideration should be given to this, through the potential use of buffer zones around key designations such as National Parks and AONBs.
As above.
Noted, although it is considered that the priority should be to ensure protection of the most sensitive source areas, in line with legislation.
It is considered that such an approach would be impracticable given the range of factors that would need to be taken into account.
It is agreed that reference to this should be made in the policy.
It is agreed that additional criteria should be developed to help protect amenity and the existing economy.
Noted. As a statutory land use plan the Plan is not able to address this issue, which is more appropriately addressed by other regulatory bodies.
Noted. It is considered that such areas could be adequately protected through other policies in the Plan.
It is considered that such an approach would be in direct conflict with national planning policy.
National policy requires plans to address the potential for UCG development.
National policy is supportive of the principle of oil and gas development as part of a mix of energy sources.
Noted. This is addressed in policy dealing with the sustainable design and
operation of development.
This is a matter for other regulatory bodies.
It is not considered practicable to impose specific limits on traffic due to the wide variability in locational circumstances and the nature of the road network around the Plan area.
It is agreed that the policy should make reference to a potential

restoration/remediation	requirement for provision of financial guarantees for site restoration in certain circumstances.
Shouldn't allow underground gas storage	National policy requires this matter to be addressed in minerals plans.
Need to consider cross-boundary issues in the Wolds area (East Riding)	Noted. This issue could be addressed in supporting text.
Need more robust approach to monitoring	Noted. Monitoring of the impacts of oil and gas development is the responsibility of a number of regulatory bodies, specific to their individual roles.
Should produce an SPD for fracking	Noted. It is considered that the priority should be to ensure a comprehensive policy context for oil and gas development in the MWJP, which would carry greater weight than an SPD.
Traffic Impact Assessment and Traffic Routing Plans should be required	It is agreed that a requirement for transport assessment should be included and that criteria should be identified to ensure that unacceptable transport impacts do not arise
Greater consideration should be given to carbon emissions and the impact on climate change	Whilst this is noted, Policy D11 sets out requirements relating to sustainable design and operation of development. National Government Policy supports the principle of development of hydrocarbons, including shale gas and the Plan needs to be generally consistent with this approach.
All landscapes should be protected not just National Parks and AONBs	Policy D06 provides protection to all landscapes, although it remains appropriate to reflect the hierarchy of designations and provide a degree of flexibility for development to take place.
Provide greater protection to visual intrusion, noise, light, water and air	It is agreed that the Plan should include criteria for this. These are covered in the development management policies in the Plan.
Stronger protection of communities and environment is needed	It is considered that the Policies could be revised to provide a greater degree of protection to the cumulative impacts on local communities and the environment from hydrocarbons development
Proposed developments should be at least 1 mile from the nearest property, home, school, water protection zone. Each fracking site should be 6 miles apart and located next to A roads	It is agreed that consideration should be given to providing more specific criteria in the hydrocarbons policies relating to separation distance and accessibility to the highways network
Green Belt should be protected from the effects from fracking	Policy D05 provides general protection to the Green Belt. As there is overlap between areas covered by PEDLs and designated Green Belt in proximity to the historic City of York, it is considered that consideration should be given to providing specific protection via the hydrocarbons policies.

M20 Coal	
Reflect the closure of Kellingley Colliery within the Plan	Policy and wording amended to reflect this.
Oppose continued extraction of coal	Noted.
Concerned about direct negative impacts on climate change and	National Policy does not preclude working of coal for climate change
carbon emissions. The policy conflicts with the Plan objective and	reasons as part of a mix of energy supply. Climate change mitigation and
policy to reduce climate change.	adaptation for development is covered in policy D11 and does not need to
	be repeated here. Reference is made in the supporting text.
Policy is supported and is in accordance with NPPF	Noted
M21: Shallow Coal	
NPPF makes a separate distinction on open cast mining	This policy addressed shallow coal by open cast mining.
Objects to the policy.	Noted
Shallow coal should only be considered where legally binding	This is a development management matter and considered within Chapter
performance restoration bonds are secured prior to planning	9.
permission.	
Oppose due to climate change impacts	National Policy does not preclude working of coal for climate change
	reasons as part of a mix of energy supply. Climate change mitigation and
	adaptation for development is covered in policy D11 and does not need to
	be repeated here. Reference is made in the supporting text.
Extraction of shallow coal as part of surface development is	Whilst these may be considerations the policy does not require the
supported but given the potential cost, duration and complication	extraction of coal as part of other development proposals for prior
of such coal extraction the policy should clearly state that it is	extraction would not come forward where it would not be feasible, viable or
applicable only where extraction is feasible, economically viable	restrict delivery of development.
and does not restrict or prevent delivery of development.	
Do not allow development in the green belt	National policy allows minerals extraction in the Green Belt in certain
	circumstances
There should be a separate policy on the prior extraction of coal	Safeguarding on minerals is covered under policy S01 and mineral
and define a surface coal mineral safeguarding area.	safeguarding areas will be shown on the policies map.
Applications should have robust restoration plans. Open cast	Points raised are development management matters and covered in
sites can have high impacts on communities due to air pollution	Development Management policies.
and dust.	
M22 Disposal of Colliery Spoil	
Amend policy to reflect closure of Kellingley Colliery	Noted- the policy is now incorporated into Policy M20 to reflect the closure of Kellingley Colliery.
Concerned about direct negative impacts on climate change and	National Policy does not preclude working of coal for climate change

carbon emissions. The policy conflicts with the Plan objective and policy to reduce climate change.	reasons as part of a mix of energy supply. Climate change mitigation and adaptation for development is covered in policy D11 and does not need to
	be repeated here. Reference is made in the supporting text.
Policy is supported.	Noted
Reference should be made to close collaboration with other	Policy is now combined with M21 to reflect the closure of Kellingley
regulatory bodies (EA)	Colliery and reference is made in the policy justification text to other bodies.
Amend the policy to facilitate the restoration of spoil disposal sites.	Policy merged with M21 and additional text incorporated.
M23:Potash, Polyhalite and salt supply	
There is no inclusion of the extraction of polyhalite from between	The area suggested was put forward as a Site Allocation and was dealt
Sandsend and Scarborough.	with through the site assessment process. A permission has recently been granted for extraction of polyhalite in the National Park.
Policy is supported	Noted
Welcomes the inclusion of criteria iv)	Noted
The policy should include Doves Nest Farm	Reference to the Doves Nest Farm site is included in the Policy
A specific reference to polyhalite should be included. Salt	Polyhalite and salt is included within this policy
extraction from approved sites should be supported.	
Criterion i) is unjustified in terms of the PP182 of the NPPF	It is agreed that criterion i) should be revised to indicate that proposals should have 'no increased impact' rather than lead to a reduction in impact as this would be more in line with the objectives of the relevant national
	policy.
The Doves Nest Farm Site is unacceptable development in the National Park and expansions should not be supported.	Noted. The planning application was decided outside the scope of this Plan.
The Plan should recognise the York Potash project status in terms of it contributions to national supply and implications for other plans and strategies.	It is agreed that further clarification of the position should be provided in the supporting text.
No further development which increases surface development should be allowed.	Whilst it is not considered appropriate to include a policy which would prevent surface infrastructure development as this location, it is considered that the policy provides sufficient safeguards to ensure that any further development would be acceptable within the context of the highly constrained nature of this location.
M25: Vein Minerals	
The reactivation of dormant permissions seems unlikely. If these are to recommence 'transport infrastructure' should be added to	Points considered in the policy

the list of considerations.	
Consideration of the rich historic environment which contributes	Noted
to the local economy should be noted and protected.	Noted
M26: Borrow Pits	
Support this policy	Noted
Inclusion of criterion i) is supported as this will reduce traffic and	Noted
carbon emissions	Noted
Borrow pits can become valuable for wildlife	Types of restoration would be considered at application stage under the requirements of Policy DM10.
Chapter 6: Waste	
General : Introduction	
Waste controls for highly hazardous pollutants are a concern and not all hazardous waste is covered in this Plan. (Storm water/surface run off, fracking water).	Waste water arising through 'fracking' is now addressed in Policy M18 and where necessary Policies W10 and 11. The text for W08 has been revised to focus on waste water and sewage arising from other sources. Detailed regulation of waste activities is a matter for other regulatory bodies.
The waste policies use 'self-sufficiency' and 'net self-sufficiency' consistency should be used (comment made in relation to W03, W04, W05)	Supporting text has been amended to ensure consistency throughout the Plan.
W01: Moving Waste up the waste hierarchy	
There need to be clarification on the proportion of waste disposed of at incinerators.	This has been addressed through evidence work supporting the Plan and through revisions to wording of relevant policies in Chapter 6.
Support for the waste hierarchy	Noted
Incineration should not be supported. Prioritise a zero waste approach.	Whilst this is noted, permission has already been granted for the Allerton Waste recovery facility. The Plan presents a practicable approach to moving waste further up the hierarchy taking into account relevant context for the area.
Data for waste water is not included and only small amounts of LLR waste is identified. Given the interest in fracking in the area this should be re assessed. Waste water from Fracking shouldn't be treated the same as sewage sludge.	As detailed in the Table there is no data available for waste water arisings. The information provided is an estimate of current arisings and therefore does not indicate potential future arisings of waste. As potential arisings and location of waste produced by hydraulic fracturing is uncertain there is no basis for allocation of sites to manage this waste stream. However, Policies M1 and W10 and W11 provide the relevant approach if this waste stream was to increase. The supporting text has been amended to provide further clarity on this issue.

The threshold of 75,000tpa for 'large scale facilities' is	The use of 75,000tpa as a threshold for 'large scale' has been clarified.
inconsistent with policy i01.	The use of 250,000tpa as a threshold in IO1 has been removed
Small scale facilities should also be included in this policy not just large scale facilities.	The current approach has been retained as a requirement for 'large scale' facilities but the supporting text has been amended to clarify that all
large soule radiities.	Energy from Waste facilities are encouraged to utilise heat generated.
The policy uses the term 'biodegradable residual waste' not all	The text has been amended to use 'residual waste'.
waste from waste management processes is biodegradable-	The tox had been amended to dee residual master.
consider using 'residual waste' to prevent confusion.	
There must be other ways to restore a quarry without supporting	Reducing landfill is a key objective of national and local policy and in some
landfill.	cases may be an essential, appropriate and agreed element of quarry
	restoration. Where a deposit of waste is proposed for the purposes of
	improving derelict or degraded land, however, there is a need for balance
	between benefits of bringing such land into beneficial use and the scale of
	disposal needed to achieve this. The Policy as drafted will help ensure that
	excessive volumes of waste are not disposed of in return for relatively
	limited benefits.
The reference for EFW to be developed in association with large	The current approach has been retained as a requirement for 'large scale'
scale schemes in inconsistent with the approach taken with	facilities but the supporting text has been amended to clarify that all
AWRP.	Energy from Waste facilities are encouraged to utilise heat generated.
Waste from EFW facilities need to be managed. Creation of IBA	It is agreed clarification of the approach towards such material should be
	,,,
allows additional benefits to be accrued moving waste up the	provided in the supporting text.
waste hierarchy. The policy should focus on efficient generation of energy rather	Text has been amended to refer to 'efficient recovery of energy' instead of
than efficient use- in line with national policy	'efficient use of electrical energy'
The policy doesn't consider the benefits from Advance thermal	The Policy and supporting text has been amended to include reference to
Treatment technology.	Advanced Thermal Treatment Energy recovery facilities.
Para 6.4 states that certain quarry wastes can be managed	Reducing landfill is a key objective of national and local policy and in some
locally and do not enter the 'wider waste market', however these	cases may be an essential, appropriate and agreed element of quarry
wastes are subject to Mining Waste Regulations and a permit for	restoration. Where a deposit of waste is proposed for the purposes of
disposal may be required and this does not move the waste up	improving derelict or degraded land, however, there is a need for balance
the waste hierarchy. Varying targets for recovery of CDEW have	between benefits of bringing such land into beneficial use and the scale of
been stated, but there is no data available to demonstrate that	disposal needed to achieve this. The Policy as drafted will help ensure that
quantity of excavation waste in the CDEW stream and no	excessive volumes of waste are not disposed of in return for relatively
justification for the difference in targets. Experience of recycling	limited benefits.
inert, construction and demolition waste indicates that a recovery	

of quality, saleable products will be no more than 50% of waste	
input. Policy W01, which concerns moving waste up the	
hierarchy, appears to discriminate against the landfill of waste on	
derelict and degraded land and the deposit of waste for quarry	
reclamation, which is unreasonable.	
The policy is supported	Noted
Objects to the policy	Noted
W02: Strategic Role of the Plan area in the Management of Waste	
The aim of net self-sufficiency is supported.	Noted
Recognition that some waste movements beyond the boundaries	Noted
is noted.	
There appears to be an inconsistency between the evidence base	Additional work undertaken on waste Evidence. The Plan will be amended
underpinning the Plan and the data presented.	to reflect an updated Waste Arisings and Capacity Requirements Report
	which takes into account concerns regarding consistency.
Increase recycling	Policy W01 supports moving management of waste up the waste hierarchy
	i.e. towards recycling.
Policy is supported.	Noted
Due to considerable uncertainty regarding the actual levels of	The comment has been accepted, the Policy and supporting text have
waste, identified by inconsistencies with the evidence base and	been updated to reflect the reference to the suggested text. The point
presented figures, and the fact that the WPA cannot control waste	about flexibility has been addressed in a revision to the Policy and
movements, there should be greater flexibility in the Plan.	supporting text.
Wording amendments suggested.	
Harewood Whin should be restricted to the current operational	The area proposed to be allocated reflects the current site boundary.
boundary.	
Clarify the intention of the Plan in relation to hazardous waste	Policy does not rule out new capacity for hazardous waste landfills or other
landfill.	specialised provision but is would be appropriate to revise the Policy and
	supporting text to clarify the approach and to ensure that a suitably
	positive approach to meeting future needs is established.
Consider the possible increase in hazardous waste from shale	Accepted, The supporting text has been amended to reflect the possible
gas extraction.	increase in specialist waste streams.
Do not agree that all fracking waste water will be managed	The Policy provides these as examples specifically because they have
outside the Plan area.	small arisings in the Plan area, if they were to increase to a level which
	would justify a facility within the Plan area then this could be addressed
	under Policies W10 and W11. This is clarified in the Policy and supporting
	text.

The way the waste data is presented does not provide transparency or certainty needed for investment of new facilities. The Plan should clearly identify existing levels of arisings and future levels of arisings for all waste streams through a series of scenarios based on various waste management and growth factors. And clearly identify any capacity gap that may occur or not.	The Plan will be amended to reflect an updated Waste Arisings and Capacity Requirements Report which takes into account these concerns. This will include a clear summary of the data used to determine waste management capacity requirements for the Plan area.
It is not clear that net self-sufficiency will be achieved by 2030.	The issue has been clarified in the Policy, by including the end of the Plan period as the target by which to achieve net self-sufficiency.
The fourth assumption in Para 6.45 does not accord with national policy. The future capacity requirements should be re-calculated based only on capacity of operational facilities and not include those with planning consent which have not yet been implemented.	The Plan will be amended to reflect an updated Waste Arisings and Capacity Requirements Report which takes into account these concerns, including the approach to how the inclusion of 'capacity of existing operational facilities would satisfy any identified need'.
No flexibility is included in the data presented in 6.46 to take account of imported waste. This combined with concerns relating to assumptions underpinning predictions of further capacity it is not possible to support the assumption that table 7 presents the 'worse case' scenario. An alternative approach should be used.	The Plan will be amended to reflect an updated Waste Arisings and Capacity Requirements Report which takes into account these concerns, and clarifying the assumptions made.
The approach to forecasts in supported.	Noted.
W03: Meeting Waste Management Capacity Requirements- LACM	
Harewood Whin should be restricted to the current operational boundary.	The area proposed to be allocated reflects the current site boundary.
A WTS should be built in the Selby area.	Noted. The allocation of Site WJP16 (Common Lane, Burn) will help meet this requirement.
Clarify what is meant by the term 'Residual waste'	Noted. Definition of the term 'residual waste' has been added to the introductory text of the Section.
Policy approach is supported.	Noted
CYC should look at alternative sites to Harewood Whin	The Harewood Whin site is an established strategically important location for the management of waste arising in the area and provision of support in principle for its continued availability is appropriate, subject to certain criteria
Object to the Policy	noted
HWRCs should be allowed to sell good quality items that are currently been thrown away. HWRC services should not be	Noted. The detailed management practices for waste at HWRC's is a matter outside the control of the Plan.

outsourced	
WTS will be required in all waste collection areas not just Selby and York	Noted. Transfer stations for LACW are already in place in most parts of the Plan area and permission has been granted for a facility in the Ryedale District. Notwithstanding this, the Policies in the Plan do not preclude the development of further transfer station capacity in these areas should suitable proposals come forward.
There should be more localised treatment facilities rather than AWRP	Noted but no changes proposed. Economies of scale limit the use of small scale localised EfW facilities, and EfW has been chosen as the final disposal route for LACW in NYCC and CYC.
Inclusion of facilities such as AWRP discourages recycling.	Noted but no change proposed. AWRP has been procured to meet LACW projected arisings for NYCC and CYC and includes a recycling element.
W04: Meeting Waste Management Capacity Requirements- C&I W	/aste
There is no reference to a WTS at Tancred or Ryedale but it is noted there is a proposal at Harmby. This requires further clarification.	Noted. Planning permission has been granted for a Waste Transfer facility in the Ryedale District. Notwithstanding this, the Policies in the Plan do not preclude the development of further transfer station capacity in these areas should suitable proposals come forward. The site at Harmby has been discounted from allocation.
There should be restrictions on waste accepted at Harewood Whin with no hazardous material and no new waste streams.	Noted. The permitting regime for waste management, administered by the Environment Agency, will provide the detailed means for resolving this issue.
Identify where hazardous waste will be managed, including identifying landfill sites that can take hazardous waste.	Agree. Supporting text has been amended to include reference to other areas with landfill sites that could receive hazardous waste from the Plan area. However, it is not considered appropriate to refer to specific sites as the market will influence the actual locations where waste is managed.
The amount of waste transported to Liverpool has reduced and is unlikely to give rise to any significant cross boundary issues	Noted.
Include North Selby mine and Southmoor energy centre within the Policy.	It is agreed that the issue of whether major sites for waste recovery capacity of C&I waste should be allocated needs to be reconsidered. This will take into account evidence from the updated waste capacity requirements report.
There should be a clear link in the policy that sites allocated for development must take account of the key sensitivities and incorporate the necessary mitigation measures identified in Appendix 1.	Agree. Policy text amended.

Clarify the status of IBA from AWRP, is it LACW or become C&I?	IBA is classified as C&I waste. It is agreed clarification of the approach
	towards such material should be provided in the supporting text.
Policy is supported	Noted
Harewood Whin should be excluded from this policy.	The Harewood Whin site is an established strategically important location for the management of waste arising in the area and provision of support in principle for its continued availability is appropriate, subject to certain criteria
W05:Meeting Waste Management Capacity Requirements - CDEV	
Harewood Whin, Seamer Carr, Whitby and Tancred should be identified as facilities for the treatment and disposal of CD&E waste despite this currently being the case.	Noted. Supporting text has been amended to reflect that some sites will manage a range of waste streams, including CD&E waste, but are not referred to in Policy.
Policy is supported.	Noted
There should be a clear link in the policy that sites allocated for development must take account of the key sensitivities and incorporate the necessary mitigation measures identified in Appendix 1.	Agree. Policy text amended.
Expand to include CDEW facilities – include Eggborough sandpit	Noted. Sufficient information has not been submitted in order to consider this site for allocation.
Concerned about WJP18	Noted. Site WJP18 will be considered through the site allocations process.
W06: Management of agricultural waste	
Need to make sure it doesn't cause pollution and have a detrimental impact upon amenity.	Supporting text amended to include reference to Policies D02 and D09.
Policy is supported	Noted.
Objects to this policy if food crops such as maize can be used. These can divert agricultural land from food production and can cause increased surface water run -off and silt entering the watercourse.	The AD strategy states that 'crops grown specifically for AD are not considered waste in terms of the Waste Framework Directive therefore this Policy does not apply to AD facilities accepting purpose grown feedstock'. The supporting text has been amended to clarify this.
Growing crops specifically for energy production is not supported.	The AD strategy states that 'crops grown specifically for AD are not considered waste in terms of the Waste Framework Directive therefore this Policy does not apply to AD facilities accepting purpose grown feedstock'. The supporting text has been amended to clarify this. The supporting text has also been amended to include reference to non-organic agricultural
	waste.
Include SA recommendations	

The policy should identify sites where this is to be managed. If it is to be exported – identify how much and where it is to go.	It is not practicable and nor would it be appropriate to seek to specify in the Plan exactly where waste would be managed and the amounts. There is substantial uncertainty over the volume and exact nature of any future arisings of this waste stream and commercial considerations outside the control of the Waste Planning Authorities will, be relevant. Evidence suggests that there are three main sites in Yorkshire and Humber capable of receiving such wastes, in Leeds, Bradford and Sheffield. Where new capacity is proposed in the Plan area to deal with such wastes these can be addressed through policies W10 and W11. Other Policy in the Plan (M18) supports on site management of waste fluids from drilling activity through re-use, recycling and treatment where practicable.
Basic strategy is supported	Noted
The policy fails to take account of the impacts of the unconventional oil and gas industry and the large amounts of waste water that could be classified and LLRW.	It is not practicable and nor would it be appropriate to seek to specify in the Plan exactly where waste would be managed and the amounts. There is substantial uncertainty over the volume and exact nature of any future arisings of this waste stream and commercial considerations outside the control of the Waste Planning Authorities will, be relevant. Evidence suggests that there are three main sites in Yorkshire and Humber capable of receiving such wastes, in Leeds, Bradford and Sheffield. Where new capacity is proposed in the Plan area to deal with such wastes these can be addressed through policies W10 and W11. Other Policy in the Plan (M18) supports on site management of waste fluids from drilling activity through re-use, recycling and treatment where practicable.
The policy is in accordance with national policy	Noted
There is no mention of NORM or radioactive waste from fracking.	Reference to NORM has been included in the Policy text. Detailed regulation of the management of such waste is a matter for other regulatory bodies.
The word 'industry 'is needed after 'non-nuclear'. The accepted reference is LLR Waste	Both comments are accepted and the Policy and supporting text has been amended to reflect this.
W08:Manging waste water and sewage sludge	
Consider waste fluids from fracking	The waste water arising through 'fracking' is now addressed in Policy M18 and where necessary Policies W10 and W11, with further references in the supporting text. Policy and text for W08 has been revised to focus on waste water and sewage arising from other sources.
There are indications in the Plan of increased volumes of waste	Noted

water being handled at Harewood Whin, variations from existing	
activities should be strictly controlled.	
The Policy is supported	Noted
The Policy should address the loss to phosphorous through	This comment is noted but no change is suggested in the Policy. The
sewage system, which is unsustainable. The policy should move	potential loss of phosphate through the sewage system is not a matter that
away from the view that it is a waste stream and encourage is	can be addressed in the Plan. The re-use and recovery of waste is
use as a resource.	promoted through Policy W01.
The policy should be strengthened by including reference to	It is not considered necessary to refer to this specific Policy in preference
Policy D07.	to any other Policy in Chapter 9.
W09: Managing Power station ash	
Supported	Noted
The policy should address Incinerator Bottom Ash (IBA),	It is agreed that clarification of the approach towards such material should
clarification, where it is treated for use as an aggregate, what	be provided in the supporting text.
limits imposed.	
Concerned about processing of IBA at Harewood Whin.	A scoping opinion has been submitted to City of York Council for an
	Incinerator Bottom Ash facility at Harewood Whin.
W10: Overall Locational Principles for provision of new waste capa	acity
Objects to waste sites being developed close to towns and	This comment is noted but the Development Management Polices,
densely populated areas for tourism.	including D02, provide robust protection for built up areas and tourist
	locations. However, this needs to be balanced with the need to locate
	waste management facilities close to sources of waste in order to reduce
	impacts from transport.
Policy is supported	Noted
Point a) refers to small scale facilities serving district markets for	Transfer stations for LACW are already in place in Hambleton District and
waste, this is at odds with the omission of transfer facilities in the	permission has been granted for a facility in the Ryedale District.
Ryedale and Hambleton Areas.	Notwithstanding this, the Policies in the Plan do not preclude the
	development of further transfer station capacity in these areas should
	suitable proposals come forward.
Sites within the Green Belt should not be allowed.	Policy D05 identifies forms of waste development, and the circumstances,
	in which waste development might not be inappropriate in the Green Belt
	and is considered to represent an appropriate approach in the Plan area
	whilst reflecting national policy requirements.
The policy should identify sites for treatment of waste water from	The waste water arising through 'fracking' is now addressed in Policy M18
fracking.	and where necessary Policies W10 and 11. The text for W08 has been
, and the second	revised to focus on waste water and sewage arising from other sources.
L Company of the Comp	

W11: Waste site identification principles	
Supported	Noted
There needs to be a distinction between re-useable waste water and non-reusable water from fracking. Include sites in the Plan.	Policies M18 provides guidance on the approach to be taken to managing waste water from the oil and gas industry. Policy W11 is intended to apply all forms of waste development where relevant and it would not be appropriate to provide this level of detail in the Policy.
Policy could be amalgamated with policy D05	No reason given why the two policies should be amalgamated. Policy D05 is specifically aimed at proposals within the Green Belt whereas W11 covers the entire Plan area. It is considered that merging the two policies would reduce clarity of the approach to be taken.
Give greater weight to environment and amenity	Comment noted but no change suggested. The Policy makes reference to environmental and amenity constraints and Development Management Policies, including Policy DM02, which provide robust protection. Policy W11 needs to be read in the context of all other relevant policies in the Plan. The need to consider environmental and amenity constraints is already referenced in the final paragraph of this policy.
Harewood Whin must be compliant with this policy	Noted. The area proposed to be allocated at Harewood Whin reflects the current site boundary
Previously developed land with high biodiversity value should be excluded as waste sites.	No change suggested. Policy D07 provides robust protection where the development of the site (including the brownfield sites) may lead to unacceptable impacts upon biodiversity. The final paragraph of the Policy and the supporting text indicate that environmental constraints will need to be taken into account.
The policy doesn't adequately identify suitable locations for composing or Anaerobic Digestion. The Environment Agency standing guidance on bio-aerosols (which are released form composing facilities) requires a standoff distance of at least 250m from residential properties or other public/private buildings. It is therefore often difficult to find suitable brownfield sites for such facilities.	It is agreed that a specific criterion for composting should be included, criterion 2 (now 3) has been revised to clarify that it applies to proposals for anaerobic digestion.
Recognise that anaerobic digesters can process a much wider range of organic inputs.	The criterion has also been amended to clarify that it applies to Anaerobic Digestion processes for other types of waste as well as agricultural waste.
Consider alternative to Harewood Whin.	The Harewood Whin site is an established strategically important location for the management of waste arising in the area and provision of support in principle for its continued availability is appropriate, subject to certain

	criteria.
The requirement in this policy suggesting that recycling facilities should be established at inactive mineral working sites would lead to unnecessary transport when more local facilities may be appropriate.	This is not agreed. Appropriately located mineral workings can provide suitable locations for activity which can result in a more sustainable overall approach to supply of aggregate, helping to reduce the rate of utilisation of primary materials.
Once AWRP is complete there will be no need for additional landfill or recycling facilities in the York Area.	Noted. AWRP will manage all LACW and a degree of C&I waste but other waste streams may need additional waste management facilities.
Chapter 7: Minerals and Waste Transport and Oth	ner Infrastructure
I01:Minerals and Waste transport infrastructure	
Pipelines to transport gas from fracking could result in large visual impact on the landscape and be more vulnerable to leakages	Noted
Support	Noted
There is an inconsistency in wording of the policy and justification regarding large scale waste management facilities and the use of 250,000 and a 75,000 capacity threshold.	The threshold has been removed so all new minerals and waste development in proximity to rail or water infrastructure has to consider the potential of non-road transport.
All movements of minerals and waste, irrespective of size, should be considered for non-road transport.	The threshold has been removed so all new minerals and waste development in proximity to rail or water transport infrastructure has to consider the potential of non-road transport.
Other options may be available in the Selby District following the development of the sites and Policies local Plan	Noted.
In line two of the policy, the words 'existing' and 'such' appear the wrong way round.	Noted, the words have been swapped.
Instead of 250,00tpa capacity threshold as the trigger to consider alternative to road transport, it would be reasonable to consider the proximity of alternative transport instead. Proposals should have to demonstrate that alternatives have been considered and give reasons why this is not used.	The threshold has been removed so all new minerals and waste development in proximity to rail or water transport infrastructure has to consider the potential of non-road transport.
Policy 4/6 of the existing Local Plan has recently been tested at appeal found to be sound, so there is no need to advance the policy.	Policy 4/16 is an old policy which is being updated by the new Plan, so will not apply once the Plan is adopted.
This policy doesn't seem to have been applied when considering proposed sites (MJP33)	Considered as part of the Site Assessment Process
Object the Policy	Noted.
Distinguish between the three distinct phases of hydrocarbon	The policy is generic and covers all minerals and waste and it would not be

dayslanment as each is very different in terms of the associated	annyanyiata ta maka rafaransa ta anaaifia nhaasa of gas aytrastian	
development as each is very different in terms of the associated traffic movements and infrastructure.	appropriate to make reference to specific phases of gas extraction.	
102: Locations for ancillary minerals infrastructure		
,	Toyt altered to atota no ancillary infrastructure allowed at mineral workings	
Para 7.19 states there is no working in the National Park. This is incorrect as there is the existing Boulby Mine and potential mine	Text altered to state no ancillary infrastructure allowed at mineral workings in the National Park.	
at Doves Nest Farm. This should be reflected in the Plan.	in the National Park.	
	Noted	
Policy is supported		
Criterion (i) should be applied flexibly. In certain circumstances,	It is not considered appropriate to revise the policy in this way. Minerals	
contributions from on site may be a minority but is still is more	extraction typically takes place in open countryside locations as a result of	
appropriate to locate additional products in locations to serve	the fact that minerals can only be worked where they occur. Whilst limited	
customers in the best way to minimise travel. As long as there is	importation of minerals for ancillary purposes may be justified in some	
a clear link to the site in question and the local environmental	cases, it is likely that development requiring proportionately larger imports	
impacts area acceptable the activity ought to be allowed.	of raw materials would be more suitably sited in industrial or other	
Lhadra corban douglanmant about dha kant ayyay from hyilt yn	locations rather than on quarry sites in open countryside locations.	
Hydrocarbon development should be kept away from built up	Protection of local amenity in relation to hydrocarbon development is	
areas. The policy should specifically mention the risks of air	addressed in the hydrocarbon policies. Air pollution is covered in the	
pollution associated with hydrocarbon development.	Development Management policies and, in relation to oil and gas, in Policy M17 and does not need to be repeated here.	
The policy should not exclude ancillary infrastructure, not directly	Added text 'or complementary' product to make the policy more flexible.	
producing a 'value-added' product but serving another purpose.	Added text of complementary product to make the policy more hexible.	
The reference 'siting of minerals ancillary infrastructure within the	Text altered to state no ancillary infrastructure at mineral workings I the	
North York Moors National Park will only be supported where it is	National Park. The infrastructure at Doves Nest Farm is primary	
located within the Whitby Business Park' undermines the key	processing infrastructure not ancillary so the statement stands and further	
purpose of this policy, precluding its relevance to the largest	explanation will be provided in the policy justification.	
emerging minerals scheme in the Plan area. The policy	cxplanation will be provided in the policy justification.	
contradicts policy M23. Restrictions relating to ancillary		
infrastructure in the National Park should be removed to be		
consistent with paragraph 182 of the NPPF.		
· · · · · · · · · · · · · · · · · · ·		
	Chapter 8: Minerals and Waste Safeguarding	
S01: Safeguarding Mineral Resources		
The approach to cross boundary safeguarding is supported.	Noted	
Is it appropriate to safeguard Kellingley Colliery Licence area now	It is agreed that, following the closure of Kellingley Colliery, it would no	
it has closed?	longer be appropriate to seek to safeguard the underground coal resource	
	within Kellingley Colliery licenced area as this may be an unnecessary	

	burden on surface developers.
The blanket approach to defining safeguarding areas for potash, salt and polyhalite needs to be revised to provide a proper balance between the safeguarding of these minerals and allowing exploration, appraisal and development of gas resources.	The only areas of potash resource safeguarded are the Boulby Potash licenced area and York Potash indicated and inferred area. The majority of the resource is not safeguarded. The safeguarded potash areas do not overlap with current PEDL areas.
The resource at Blubberhouses should not be safeguarded as it is within a SPA/SAC	Noted
The Map and key do not differentiate between the polyhalite area and the 'safeguarded' area. The polyhalite resource associated with the York Potash Project should be safeguarded and identified on the Map and Key.	The only sections of potash safeguarded are Boulby Potash licenced area and York Potash indicated and inferred area. The majority of the resource is not safeguarded. It is not appropriate to safeguard the York Potash surface site under this policy, which is focussed on safeguarding minerals resources.
The policy and defined buffers are supported.	Noted
Include reference to fracking and other potential works incorporating deep drilling.	Fracking is covered in the term underground minerals extraction so does not need adding in on its own.
Clarify with in the text that there is no presumption against development.	Further text added to clarify approach
2km buffer zone for potash is excessive.	It is considered that the proposed 2km buffer represents an appropriate balance but further text should be included in the Plan to help clarify the proposed approach.
Policy S01 does not make the distinction between 'exempt' sites and non-exempt sites. This is contrary to policy S02 and the Spatial Strategy of the CYC Local Plan which requires significant parts of the City and its mineral resource to be developed in order to meet the Council's objectively assessed development requirements.	Policy S01 identifies MSA's and is linked to policy S02 which deals with developments in MSAs. Policy S02 is compatible with the City of York Local Plan.
Include the text "WHERE DEVELOPMENT FOR OTHER FORMS OF MINERAL IS PROPOSED IN SAFEGUARDING AREAS AND BUFFER ZONES, THE APPLICANT SHALL PROVIDE EVIDENCE TO PROPERLY DEMONSTRATE THE MINERALS RESOURCE WILL NOT BE UNNECESSARILY STERILISED."	It is considered that the proposed 2km buffer represents an appropriate balance but further text should be included in the Plan to help clarify the proposed approach.
Safeguarding of deep coal resources with a buffer would restrict future development of the site. However safeguarding the permitted area around Sherburn in Elmet Mine (which has permission up to 2040) could allow for reactivation of the mine	Whilst the point is noted it is not considered realistic to seek to define specific buffer distances at an individual site level as this would be an unduly onerous approach. The criteria contained collectively within the various safeguarding policies allow a degree of flexibility to be applied in

during the Plan period.	specific circumstances. The proposal to safeguarded the deep coal licence area for Kellingley Colliery has been removed following the closure of the Colliery.
Object to the policy	Noted
Broadly support the policy but objects to the prescriptive buffer zone to all resources without consideration of particular sites. This may be unduly restrictive on development. Reconsider the safeguarding of Kellingley Colliery now it is closed with no prospect of re-opening, safeguarding with a buffer could compromise redevelopment of the site.	Whilst the point is noted it is not considered realistic to seek to define specific buffer distances at an individual site level as this would be an unduly onerous approach. The criteria contained collectively within the various safeguarding policies allow a degree of flexibility to be applied in specific circumstances. The proposed addition of text would lack sufficient clarity and it is considered that, in combination, the proposed safeguarding policies and exemptions provide a balanced approach to safeguarding resources. It is agreed that, following the closure of Kellingley Colliery, it would no longer be appropriate to seek to safeguard the underground coal resource within Kellingley Colliery licenced area as this may be an unnecessary burden on surface developers.
There is no requirement to safeguard all deep coal resources. Considers it is only necessary to safeguard only licenced areas.	Whilst the point is noted it is not considered realistic to seek to define specific buffer distances at an individual site level as this would be an unduly onerous approach. The criteria contained collectively within the various safeguarding policies allow a degree of flexibility to be applied in specific circumstances.
The policy appears to over protect areas for potash and polyhalite at the expense of hydrocarbons and other development.	There is no requirement to safeguard underground mineral resources. Potash resources are considered to be of strategic significance and the only known workable potash resource in the Country is in the North York Moors National Park, providing particular justification to safeguard potash for the future.
Concern about the lack of safeguards of certain resources, namely boundaries excluding operational sites.	Sand and gravel safeguarding area has been revised in line with an industry request and will be displayed on the policies map.
Concern about the lack of consultation with the minerals industry on this.	The BGS safeguarding work was undertaken with industry involvement and presented for wider consultation at the Issues and Options Stage.
Consider identifying a buffer around residential areas where fracking cannot take place. Suggestion of between 1.5km	This issue is not relevant to the safeguarding of minerals resources. Hydrocarbon development is considered under policy M16, M17, M18.
The safeguarding boundary of potash and polyhalite is not clear on the Policy Map. The policy appears to prioritise one strategic mineral (potash) over another (natural gas).	Potash resources are considered to be of strategic significance and the only known workable potash resource in the Country is in the North York Moors National Park, providing particular justification to safeguard potash for the future.

S02:Developments proposed with MSAs	
The area defined in the last paragraph is not clear and cannot be easily defined on the Policies Map. The policy should show no preference for any specific mineral and should not priorities Potash over other resources.	The only sections of potash safeguarded are Boulby Potash licenced area and York Potash indicated and inferred area. The majority of the resource is not safeguarded. The safeguarded potash areas are unlikely to overlap with the PEDL areas.
Where proposals would fall within Part 2 (deep Mineral Resources) Highways England would expect to be consulted on all proposals that could affect the SRN.	Noted
The Policy doesn't provide a clear indication that the MPA should be notified about relevant applications. Consider also the requirement to notify the operator of any applications.	Extra text has been added to clarify the role of the Mineral Planning Authority. It is not considered appropriate to include a policy requirement to consult with operators as implementation of the safeguarding process is a matter for the planning authorities.
Remove the safeguarding of Kellingley Colliery as it has now closed. As safeguarding may be restrictive on future development.	It is agreed that, following the closure of Kellingley Colliery, it would no longer be appropriate to seek to safeguard the underground coal resource within the Kellingley Colliery licenced area as this may place unnecessary burden on surface developers. This has been addressed in the context of policy S01 by removing the safeguarding of deep coal from that policy.
There is a lack of clarity regarding the approach to sensitive uses in the context of the exempt (and non-exempt) uses.	Exempt development is already referred to in this policy.
Part three states that proposals related to underground gas resources or storage within the potash, salt and polyhalite safeguarded areas will need to demonstrate there will be no adverse impact on the future extraction of the protected mineral. This approach is supported, but should refer to fracking and other works including deep drilling. This repeats part three of Policy S01.	This is already clarified via policies S01 and S02 and the supporting text.
Policy is supported.	Noted.
Support the presumption in favour of non-minerals development in safeguarding areas where it constitutes 'exempt' development (including sites which benefit from a Local Plan Allocation), there is the risk that without careful timetabling the Minerals and Waste Plan may come forward in advance of the CYC Local Plan and thus prejudice the none mineral development of Strategic Allocations before they have been formally adopted.	If the City of York Local Plan is not adopted then site allocations will have to meet criteria under Part One of this policy. City of York Council is a Unitary so will consider both minerals and housing/business development and so can resolve conflict easier.
The land at Flaxby falls within a MSA but is being promoted for	Noted. Flexibility for this eventuality is included in the Policy.

housing development. Exploratory drilling may prove the resource	
to be uneconomic to extract. Where this occurs it is reasonable to	
put the case forward to remove the area from with the MSA and	
not require prior extraction.	
The policy appears to overprotect safeguarded areas for potash	This is already clarified via policies S01 and S02 and the supporting text.
and polyhalite at the expense of underground gas extraction.	
Add the following text " APPLICATIONS FRO NON-MINERAL	Appropriate wording to reflect this has been included in the policy.
RELATED DEVELOPMENT IN MINERAL SAFEGUARDING	
AREAS ARE REQUIRED TO INCLUDE AN ASSESSMENT OF	
THE EFFECT OF THE PROPOSED DEVELOPMENT ON THE	
MINERAL RESOURCE RENEATH OR ADJACENT TO THE	
SITE OF THE DEVELOPMENT".	
Review the list of development types which are exempt from	Noted
safeguarding restrictions to ensure a clear, comprehensive and	
compatible approach.	
The list in part two should say "by subsidence or Seismic activity"	It is not considered appropriate to add in reference to seismic activity as
and should include 'housing'	the only underground mineral now proposed for safeguarding is potash,
	working of which is not expected to give rise to induced seismicity.
S03: Waste Management Facility Safeguarding	
Hessay recycling site is no longer operational and should not be	The site has been removed from the Plan.
safeguarded.	
The site boundary at north Selby mine should be revised to only	The boundary has been amended.
safeguard the area proposed for waste management.	
Harewood Whin should not be safeguarded	The boundary has been reviewed to reflect the current site boundary but
	as a strategically important site in the Plan area its safeguarding is
	considered appropriate.
The Policy is supported	Noted
Leeds CC has safeguarded waste management sites that are	Noted
operating effectively. However some are B2 class order which	
makes it difficult to retain them for waste use.	
Knapton quarry also takes household waste. There is an	Noted. The safeguarded boundary at Knapton has been reviewed. The
aggregate recycling plant at Whitewall Quarry as well as a	aggregate recycling plant at Whitewall Quarry is within the boundary of the
concrete batching plant. The council's waste operation at Toft	quarry so protected under this permission. The waste sites at Showfield
Road and Showfield Lane should be safeguarded.	Lane and Knapton are already safeguarded.
The 250m buffer is questioned. This should be specific to each	Noted. It is not considered practicable to define buffer zones on a site by

aita dapanding on the type of weste haing managed	aita basia: 250m is considered to represent a recognible belongs
site depending on the type of waste being managed.	site basis; 250m is considered to represent a reasonable balance.
Once AWRP is complete there will be no need to safeguard any waste facilities in York.	It is considered appropriate to continue to safeguard strategically important waste infrastructure in York.
The policy does not establish a clear approach to the assessment	Exempt development (and by definition non-exempt development) is
of development which does not fall within the exempt and non-	defined later in the chapter, as already referred to in the supporting text.
exempt categories. There is no definition provided for	Wording has been revised to provide further clarification of the approach to
'incompatible development'	be taken.
The boundaries of Southmoor Energy Centre proposed to be	
safeguarded should be revised to exclude land not proposed for	The area proposed has been amended
waste use.	
S04: Transport Infrastructure Safeguarding	
Opportunities for new wharves and heads should be identified	New sites for minerals and waste transport infrastructure have been
and safeguarded.	considered. It is outside the scope of the Plan to safeguard sites for
and baroguardoa.	navigation or leisure use.
The approach is supported.	Noted
Land around wharves must be safeguarded.	Access to be added to rail and wharf infrastructure maps where required.
Three new wharves proposed for safeguarding- Council Yard,	The potential of the wharves has been investigated and none are
Snaygill, Skipton; H&H Celcon Concrete Works, Heck Lane,	considered likely to be taken forward for use for minerals or waste
Pollington, and Whitley Bridge Eggborough.	transport.
The policy currently allows for the loss of mineral infrastructure if	It is agreed there should be a requirement for an alternative location to be
the need for the alternative development is overriding. This	provided where the site is in active use and this is reflected in revised
should not be allowed and the policy should ensure that the	wording to the policy.
minerals interest is left no worse off than if there were no	
development.	
Transport infrastructure should not be safeguarded exclusively for	It is outside the scope of the Plan to safeguard sites for any other use that
minerals and waste uses, as it may be more suitable to serve	minerals or waste transport.
commercial development. If there is no realistic prospect of the	,
transport infrastructure being used then it should not be	
safeguarded.	
Objects to the identification of a buffer. Each site should be	It is not considered practicable to define buffer zones on a site by site
considered separately.	basis, 100m is considered to represent a reasonable balance.
The Policy should recognise that the multi-modal facilities that the	This point is noted but as a minerals and waste plan this cannot be
policy is seeking to protect many have non-mineral and waste	addressed directly in the policy.
uses. The policy wording should ensure that there is sufficient	
flexibility to allow facilities to accommodate alternative and more	

efficient uses	
The buffer is supported	Noted
Agrees with the facilities identified for safeguarding	Noted
The wharf at Kellingley is to be relocated. This along with the coal	The new wharf area is added to the appendix and policies map.
stocking yard should be safeguarded.	
Wharfs for leisure and navigational use should be taken into	It is outside the scope of the Plan to safeguard sites for navigation or
consideration. Access must be maintained. There is a wharf	leisure use. The suggested wharf has been considered for inclusion in the
between Great Heck and Pollington which has not been included.	Plan.
S05:Minerals ancillary infrastructure safeguarding	
The policy currently allows for the loss of mineral infrastructure if	It is agreed there should be a requirement for an alternative location to be
the need for the alternative development is overriding. This	provided where the site is in active use and this is reflected in revised
should not be allowed and the policy should ensure that the	wording to the policy.
minerals interest is left no worse off than if there were no	
development.	
Safeguard infrastructure for imported marine aggregates.	Noted
The policy is supported	Noted
The buffer is supported	Noted
S06:Consideration of applications in Consultation Areas	
Welcomes the provisions made within this policy for non-except	Noted
development.	
In addition to MPAs operators who may be affected by	It would not be practicable to include this within the policy, which seeks to
development should be notified.	ensure appropriate coordination between different tier planning authorities.
The Policy is supported	Noted
Clarification is needed over some of the exempt development	Except development is discussed at the end of the chapter.
criteria.	
What mechanism will there be for updating of MCAs as new	This would be a matter to be addressed when the Plan is reviewed.
minerals and waste facilities come on stream?	
The criteria is supported	Noted
The list should include 'redevelopment of previously developed	Suggested text added into the Plan.
land of a scale and extent not substantially increasing the	
footprint of the former development'.	
The Sites proposed for safeguarding are supported.	Noted
The boundary of Southmoor, Kellingley, Old Quarry Great Heck	Boundary reviewed
should be amended	

Three new wharves proposed for safeguarding- Council Yard,	The potential of the wharves has been investigated and none are
Snaygill, Skipton; CPM Concrete Works, Pollington, and Whitley	considered likely to be taken forward for use for minerals or waste
Bridge Eggborough.	transport.
There is a wharf between Great Heck and Pollington which has	The suggested wharf has been considered for inclusion in the Plan.
not been included.	
Chapter 9: Development Management	
D01: Presumption in favour of sustainable minerals and waste dev	elopment
When a satisfactory environmental Impact assessment has been	Noted. These matters are most appropriately addressed through the
produced, enforcement officers should ensure that it is adhered	development management process.
to. Consideration should be given to agreeing a section 106	
agreement to provide funding for local communities and villages.	
Restoration to open water should be minimised, for aesthetic,	
environmental and agricultural reasons. A minimum standoff	
distance between development and residential areas should be	
implemented to preserve local amenity.	
The Development Management Policies are supported	Noted
Policy is supported	Noted
The term 'sustainable development' is clearly defined in the	Noted
NPPF and should be highlighted in the policy.	
There are serious reservations about this policy and inequality of	Noted. The setting of listed buildings and other heritage assets is covered
neighbourhood plans and the effectiveness of local consultation.	in Policy D08.
Not all areas have neighbourhood plans. Considerable weigh	
should be given to the preservation of the setting of listed	
buildings and conservation areas.	
Draft national legislation relates to a ban on development, but not	It is considered important to ensure that a robust local approach is
underground working, within the National Park, it doesn't make	followed reflecting the importance of the environment to the existing quality
reference to other levels of designation. The policy should be re-	of life and economy in the Plan area.
worded to comply with national policy and not seek to provide	
extra layers of protection for other designated land.	
Section 106 agreements should be used to ensure extraction and	Restoration is covered in Policy D10 and protection of PROW covered by
restoration are sustainable.	Policy D2.
Maintenance, temporary diversion and reinstatement of rights of	
way and prevention of loss wildlife habitat should be addressed.	
The policy should be amended to include the requirement for	The 'need' for new development is covered in specific mineral and waste

proposals to demonstrate the site is 'required in order to meet identified needs. Sites may be considered sustainable at the time of determination but a lot can happen between its implementation which could result in the scheme causing harm or conflicting with achieving sustainable development.	policies. Cumulative impacts from development is covered in Policy D02.
There should be no presumption in favour of sustainable development for hydrocarbon development.	The fact that the presumption does not apply in certain circumstances is already acknowledged in the Policy and supporting text. However, under national policy the exceptions are intended to apply in certain types of designations, not to particular types of development.
The Plan should seek to reduce vehicle movements and impacts on communities and secure highways improvements.	Noted. Transport issues are addressed where relevant in a number of policies in the Plan to help ensure that impacts are minimised.
D02: Local amenity and cumulative impacts	
The policy does not go far enough and should include protection of public health, children's wellbeing and water quality.	Agree that public health should be added to the Policy. Children's wellbeing under public health and water quality is covered by Policy D09. Further protection is also provided in Policy M17 in relation to hydrocarbon development.
Does the policy take account of such things such as pipelines crossing sites and associated hazards	Noted. This is a matter to be addressed at development management stage. A requirement to protect public health and safety is already include in the Policy.
Hydraulic fracturing stimulations are short term (hours) treatments, and workovers could be included as another example of short term operations with potential to generate noise.	The cumulative impacts of hydraulic fracturing are covered in Policy M17
The policy is too woolly. The need to accept predetermined levels of pollution is unacceptable. In terms of fracking consultation with communities should be mandatory. The policy should set out how this consultation could be made meaningful. A threshold of 80% public opinion either pro or anti should be used to trigger these views being considered material in determining a planning application.	Noted. It is not considered that these are appropriate issues to address in policies in the Plan.
The Policy is supported	Noted
Hydrocarbon development can sometimes result in short term adverse impacts. The policy should not be unduly onerous on these and should consider inserting the work 'long-term' before unacceptable effects in the third line of the policy.	It is not considered appropriate to refer to long term effects only, as it is possible that short term but high intensity impacts could be unacceptable in some circumstances.
The policy should be more explicit in terms of ensuring that the	In relation to hydrocarbon development this point is addressed in policy

impact on traffic and transport is considered as part of the criteria	M17.
for demonstrating unacceptable effects of a proposal, including	
the cumulative traffic impact alongside other development	
proposals and those within other applicable Local Plans.	
The sites considered in the Plan have not adhered to this policy.	This is a matter to be addressed in the assessment of sites
Strengthen the policy to state that 'applicants are required/must	It is not considered appropriate to make this a policy requirement and
consult/engage with local communities'.	there is no legislative basis on which to achieve this.
The term 'robust use of mitigation measures where avoidance is	Noted. The specific mechanism for achieving the required protection is a
not practicable' does not state whether these mitigation measures	matter for the development management process.
must be made legally binding and subject to separate legal	
agreement (Section 106).	
Communities should be considered individually and what is	These points will be considered during the planning application process.
'unacceptable' should be decided locally.	
Who decides what is 'unacceptable' and what a 'robust mitigation	Mitigation on a site by site basis is covered in individual site allocations in
measure' might be. Consider exclusion of less economic sites	Appendix 1 of the Plan. The acceptability of a specific proposal will be
from within the Plan.	assessed through the planning application process.
The following text should be included 'Proposals for minerals and	These additional matters are not material considerations and so cannot be
waste development, including ancillary development and minerals	taken into account.
and waste transport infrastructure, will be permitted where it can	
be demonstrated that there will be no unacceptable effects on	
local amenity, AND local business, HOUSE PRICES, LOSS OR	
INCREASE IN RESIDENTIAL AND BUSINESS INSURANCE	
COVER, including'	
The policy wording should be amended to:	Noted. It is not considered appropriate to refer to planned future
'Proposals for minerals and waste development, including	development in the policy as this would lack sufficient clarity about what is
ancillary development and minerals and waste transport	to be protected.
infrastructure, will be permitted where it can be demonstrated that	·
there will be no unacceptable effects on local amenity, local	
business AND PLANNED FUTURE DEVELOPMENT,	
including	
The policy doesn't make reference to flood risk.	Noted. This is addressed in Policy D09.
The policy doesn't offer the same level of protection as policy	It is agreed that further reference to these matters should be included in
4/15 of the Local Plan. There is a duty to assert and protect the	the supporting text.
rights of way for public use. The policy should reflect this duty.	
The term 'adverse effects to rights of way' is too imprecise.	

Consider including the following after 'cumulative effects'		
'PROPOSALS THAT CONFLICT WITH AN EXISTING RIGHT OF		
WAY OR IMPINGE ON THE SAFETY AND WELL-BEING OF		
THOSE USING THE RECREATIONAL NETWORK, WILL ONLY		
BE PERMITTED WHERE SATISFACTORY PROVISION HAS		
BEEN MADE FOR ALTERNATIVE ARRANGEMENTS BOTH		
DURING AND AFTER WORKING.'		
Concerned that consultations can be manipulated. They should	This is primarily a matter for the development management process.	
be carried out by unbiased parties. Parish councils don't always	Planning applications are advertised by site notices and neighbour	
consult residents on planning applications.	notifications.	
The policy should be clearer about preventing impact upon	Traffic impacts are covered in Policy D03.	
residential amenity form traffic movements.		
How will this policy be applied to AWRP?	The application for AWRP was approved prior to completion of this Plan.	
	Conditions were added to the decision notice and these will be monitored	
	by the monitoring and enforcement team at NYCC.	
The policy should consider the benefits of development. Reword	It is not considered appropriate to refer to this in the policy, which is aimed	
the policy to reflect this and remove the second paragraph.	at protecting local amenity from adverse effects of development.	
D03: Transport or minerals and waste and associated traffic impacts		
HGV movements of fracking developments should be considered.	This is addressed through Policy M17.	
Policy is supported	Noted	
Suggest adding another bullet point: ACCESS ARRANGEMENTS	It is agreed that reference should be made to needs for non-motorised	
MUST MAKE SAFE PROVISION FOR THE NEEDS OF NON-	users.	
MOTORISED ROAD USERS TO, AROUND OR ACROSS THE		
SITE, WHO MAY SUPPRESS THEIR JOURNEYS IF THE		
ADVERSE EFFECTS OF QUARRY TRAFFIC ARE NOT		
ADEQUATELY MANAGED.		
The emphasis to use pipelines for hydrocarbon development is	The first sentence of the policy covers alternatives to road transport.	
lost within this policy.	,	
There seems to be some repetition between this policy and i01	Noted	
The national park/AONBs should not be used for transport of	Noted. Permission for extraction of potash in the National Park has	
potash/polyhalite production.	already been granted.	
Specific reference should be made to National Parks and AONBs	Point added about nature, volume and routing of traffic and impact on local	
and include a link to D04. Traffic impacts in these areas may be	communities.	
more pronounced that extraction itself.		
The Policy is written in a way that pre-supposes that transport by	The supporting text to policy I01 recognises a range of constraints to use	

alternative modes to road is automatically preferable but this is not always the case, every proposal should use the most	of alternatives to road transport. The focus of D03 is amenity impacts of road transport which is expected to remain the main mode of minerals and
appropriate scheme. Sites with water and rail access are not	waste transports in the Plan area. However it is considered appropriate to
always compliant with this policy.	make reference, in the supporting justification, that alternative transport
	modes may not always represent the most sustainable option as site
	specific circumstances, opportunities and impacts may vary.
Don't allow any vehicle movements via Rufforth.	Noted. This comment is site specific and will be dealt with during the site
	assessment process.
The policy should not allow any development which would lead to	Noted. This is already addressed in the Policy.
unacceptable impacts to be supported. Any work improvements	
to roads and infrastructure and the impact it may cause should be	
considered as part of the application.	
Concerned about the increased traffic movements in proximity to	Noted. This is already addressed through the development control policies
designated sites, increased dust, combustion emissions and	in the Plan and, in relation to hydrocarbon development, through Policy
impact on biodiversity.	M17.
Green travel plans are largely irrelevant to minerals development	Noted. However it is considered appropriate to retain reference to these in
	the Policy to ensure there use in appropriate circumstances.
HGV movements should be restricted to protect residents and	Noted. This is addressed in the Policy.
minimise congestion.	
The policy should be clear about preventing impacts on	Noted. This is addressed in the Policy.
residential amenity	
The term 'transport assessment' and 'highways improvements' is	Noted, however it is not practicable to specify in the policy what this might
too vague, meaningless and unenforceable.	involve as circumstances will vary from case to case. The transport
	assessment requirement is clarified in paragraph 9.17 of the supporting
	justification.
How will the policy be applied to AWRP?	The AWRP application is already approved, the policies in this Plan will
	therefore not apply directly to the permitted development.
D04: North York Moors National Park and AONBs	
Would welcome buffers and other means of minimising impact	It is agreed that more specific reference to protection of ancient woodland
upon ancient woodland.	and veteran trees should be provided in Policy D07.
Amend text to say 'National Parks are designated under the 1949	It is agreed that the text should be updated for clarity.
NATIONAL PARKS AND Access to the Countryside Act' the	
same is needed for National Parks	
A new paragraph in the supporting text should be included to	It is considered important to have a specific local policy test given the
provide information and clarity on the assessment criteria in	potential for major development proposals to come forward in these highly

national policy for Major Development. (specific text provided)	designated areas. Revisions made to policy to ensure greater compatibility with national policy position and to clarify the approach to be taken.
Text amendments suggested: 'National Planning Guidance states that what constitutes Major Development in AONBS AND national Parks is a matter for the decision maker.'	It is agreed that this part of the policy should be revised for clarity.
Text amendments suggested: 'relevant authorities 'shall have regard' to their purposes. The duty applies to all PUBLIC BODIES, NOT JUST local planning authorities OR National Park Authorities. The Planning Policy Guidance explains that'	Noted. Relevant bodies are defined in the relevant legislation.
Policy is supported.	Noted
Who would judge what is in the public interest and what constitutes exceptional circumstances?	Noted. Additional text added to strengthen the policy and minimise impact.
The policy should include 'underneath' the national park.	It is not necessary to specify 'underneath' as the definition of development includes development in, on, over or under land.
Part two - suggested text amendments: 'Planning permission will be supported where proposals contribute to the achievement of, or are consistent with, the aims, policies and aspirations of the relevant AONB OR NATIONAL PARK management plan and are consistent with other relevant development management policies in THIS Plan. Part three - suggested text amendments 'Proposals for development outside of the National Parks and AONBs will not be permitted where THEY would have a harmful effect on the setting of the designated area.'	Noted. Revisions to text made where appropriate.
The local access network is an 'important asset' and should be protected.	This point is covered under Policy D02.
The policy goes beyond what is required though national guidance. The requirement in the policy for an assessment of national economy will not make any difference to the extended policy guidance for major developments in the National Parks and AONBs. Bullet point 2 seeks to restrict the impact to the local economy of the National Park or AONB rather than the local economy per se. Major development on the edge of these areas	It is considered important to have a specific local policy test given the potential for major development proposals to come forward in these highly designated areas. Revisions made to policy to ensure greater compatibility with national policy position and to clarify the approach to be taken.

may have a wider economic impact of a major development upon a National Park or AONB. The policy should be amended to refer to the local economy without restricting it to the boundaries of the National Park.	
Clarification is needed for the terms 'national need' and 'national economy'.	Whilst it is not considered practicable to define these terms in detail it is considered that their intended meaning in the Policy is sufficiently clear, when read in conjunction with the supporting text. Minerals which are nationally important are likely to be those for which there is a national need and or/are particularly important to the national economy.
The Plan doesn't include any references to locally designated sites such as the Wolds Area of High Landscape Value, nor does it recognise District Local Plans.	Protecting all landscapes should be supported, this is covered in Policy D06.
Policy partly duplicates National Policy. Where it differs from national policy it places more onerous restrictions on applicants. The policy should be amended and not go beyond national policy.	It is considered important to have a specific local policy test given the potential for major development proposals to come forward in these highly designated areas. Revisions made to policy ensure greater compatibility with natural policy position to clarify the approach to be taken.
The importance of the York potash project should be reflected in the Policy.	Noted. Policy refers to the need for a mineral at a national level, potash comes under this.
It is not clear why an extra 200m depth will make such a difference to the fracking below a National Park or AONB. It is unacceptable ring development around the National Park. Laterals are only economical up to 2km. Should the DECC 10km zone of potential impact be used or considered within the policy. The title should be amended to 'development affecting the	The 1,000ft and 1,200m restrictions on onshore hydraulic fracturing are matters directly originating from national legislation or policy and are not set through the minerals and waste plan. It is agreed that local policy should seek to enhance the level of protection to ensure that important aspects of the area are protected from adverse effects of development. It is agreed the title of the policy should be changed for clarity.
National Parks and AONBs'.	, , ,
It is unclear whether the policy provides for extraction of building stone in the National Park.	Policy M15 provides further guidance on the circumstances in which building stone extraction in the National Park may be appropriate
The Forest of Bowland AONB needs to be taken into consideration.	Noted. Part 3 of the Policy protects the setting of designated areas.
The national policy approach to planning applications outside of national parks and AONBs is to consider each proposal on a case by case basis. However, applications such as mining, quarrying and fracking plants; wind turbines and solar panel farms; energy producing plants using biowaste and wood pellets; major industrial developments; and large housing schemes, will be	Noted

objected to when proposed in National Parks and AONBs.	
D05: Minerals and Waste Development in the Green Belt	
Will any policies be put in place to cover green Belt	This is addressed in Policy D05 and other specific minerals and waste policies in chapters 5 and 6 where relevant.
The primary purpose of the York Green Belt is different to that of the West Yorkshire Green Belt. This Plan should make this clear.	It is agreed that this should be clarified in the policy.
The Green Belt is highly valued by local residents.	Noted
Policy is supported	Noted
National policy as set out in the NPPF provides sufficient guidance on mineral development in the Green Belt and additional local policies are not required.	It is considered that the approach in the Plan is generally consistent with national policy, including on minerals extraction in the Green Belt and it is considered appropriate to include policy which recognises the particular characteristics of certain forms of minerals development, where these may impact on Green Belt considerations.
Consideration should be given to the temporary impact of the first two phases of development relating to hydraulic fracturing. In comparison the longer production phase would have very limited impact on the openness of the Green Belt, and the primary reasons for allocation of the Green Belt.	It is agreed that the policies should make relevant distinctions between the production phase and other phases of hydrocarbons development. However, it is not agreed that the production phase would necessarily give rise to a lesser overall degree of impact, for example through the need for drilling of additional wells to sustain longer term production from a given location.
Mineral workings that are subject to restoration conditions are excluded from the definition of previously development land as such proposals for development has to be from the position that there is no existing development upon it. Part 2 of the policy (waste) fails to set out accurately interpret the guidance regarding proposals within the Green Belt. It fails to set out the proper test in relation to 'very special circumstances'. It needs to be clear that as 'inappropriate development' such proposals are, by definition, harmful. Such harm must be out weight by the 'very special circumstances'. The policy need to go beyond the requirement for developments to demonstrate the openness of the Green Belt will be Preserved. The policy appears to misinterpret paragraphs 89 and 90 of the NPPF. The correct approach would be for proposals to positively and clearly outweigh all the harm resulting from the proposal, including from inappropriateness. There is no justification for identifying	It is not agreed that minerals sites in the Green Belt should necessarily be returned to their pre-existing condition and use. A number of forms of reclamation and after-use could be compatible with Green Belt objectives and the purposes of the Green Belt designation, including some forms identified in Policy D10. Part two of the policy identifies a number of forms of development which is considered may not be inappropriate in the Green Belt and provides guidance on the circumstances where these forms of development may be acceptable. It is agreed that the wording of the policy and supporting text should be revised to clarify the intended approach.

	,
processes or types of waste which could be 'appropriate in Green Belt'.	
Suggests an addition to Part 2 iii) to provide for recycling of inert CDEW of sites of improvement of derelict and degraded land.	It is agreed that Part 2 of the policy should be amended to reflect that the onus is on the developer to demonstrate that very special circumstances exist for the proposal. It is not considered appropriate to include reference to the suggested text in the policy, which could lead to the development of substantial new waste uses in the Green Belt at locations not previously subject to similar forms of development.
The wording of the policy should provide greater clarity that the onus is upon the developer to demonstrate that very special circumstances exist for the proposed mineral or waste development within the Green belt. Secondly, the list of developments that may be appropriate within the Green belt. The current list should be reviewed in terms of paragraph 89 of the NPPF, specifically its position in relation to previously developed site within the Green belt. As such it is considered that an additional criterion be added to Part two v). The suggested wording is as follows "RECYCLING, TRANSFER AND TREATMENT ACTIVITIES INVOLVING THE PARTIAL OT COMPLETE REDEVELOPMENT OF PREVIOUSLY DEVELOPED SITES (BROWNFIELD LAND), WHETHER REDUNDANT OR IN CONTINUING USE (EXCLUDING TEMPORARY BUILDINGS).	It is agreed that Part 2 of the policy should be amended to reflect that the onus is on the developer to demonstrate that very special circumstances exist for the proposal. It is not considered appropriate to include reference to the suggested text in the policy, which could lead to the development of substantial new waste uses in the Green Belt at locations not previously subject to similar forms of development.
D06: Landscape	
The statements in 9.42-9.44 are true reflections on the value of the Yorkshire Wolds.	Noted
Tranquillity is an important characteristic of the Countryside	Noted
In order to provide clarity regarding the type of mitigation measure add 'Appropriate to landscape character'.	Para 9.40 of the supporting text already makes reference to use of landscape character assessment in identifying mitigation.
Policy is supported	Noted
The policy doesn't consider the preservation of farmland.	Protection of agricultural land is covered in Policy D12.
The cumulative impacts of development (including hydrocarbons) should be considered.	The cumulative impact of hydrocarbon development is addressed in Policy M17 so does not need repeating here.
The wording of the first paragraph of the policy should be adjusted to reflect the approach taken in respect of projects	Noted. It is agreed that reference to mitigation should be included.

where impacts may arise, but mitigation or compensation for impacts can be secured.	
It is not considered necessary to include a policy on landscape in the plan.	Landscape is considered an important asset in the plan area and so should be covered by policy.
The assets in Ryedale District are not fully recognised such as Historic Parks and Gardens and Listed buildings.	Noted. Further assessment of the potential impact of the sites on heritage assets will take place prior to the next publication of Appendix 1. Issues raised will be considered through the Site Assessment process where relevant and also within the identification of the key sensitivities and identification of development management matters to be considered in any future application where appropriate. Heritage assets are addressed further in Policy D08.
High volumes of traffic will damage the environment	The impact of traffic is covered elsewhere in the Plan.
The policy identifies the landscape setting of York requiring specific protection, without justification as to why. Equal weigh should be given to protecting all settings of listed buildings within the Plan area.	It is considered relevant to retain specific reference to the protection of the setting of York as this is aimed at the protection of its setting in the wider landscape sense, which is not the subject of any current policy other than via Green Belt policy.
To strengthen the policy include a reference to landscape character assessments and the special qualities of relevant protected landscapes.	Para. 9.40 of the supporting text already makes reference to use of landscape character assessment in identifying mitigation.
Consideration should be given to the TEMPORARY impact on the first two phases of development relating to fracturing. In comparison the longer production phase would have minimal impact on the landscape.	It is not considered necessary to make specific reference to temporary effects as the policy will apply as appropriate to all forms of development whether temporary or permanent and the timescale of any impact will be a matter to be considered when judging any proposals against the policy.
Tranquillity and dark skies are at risk from operations. The policy only states a high level of design where practicable. This should be amended to be more meaningful.	Cumulative impacts from hydrocarbons development is addressed in Policy M17. It is agreed that the preamble to the policy should be revised to clarify that all landscapes will be protected.
The policy overlooks the prehistoric landscapes such as the southern magnesian limestone ridge and Henges and the Vale of Pickering. Concerns that developers will just plan screening to obscure views.	Noted. Further assessment of the potential impact of the sites on heritage assets has taken place through the Site Assessment process where relevant and also within the identification of the key sensitivities and identification of development management matters to be considered in any future application where appropriate. Protection of heritage assets is addressed in Policy D08.
The Plan should ensure that the qualities of all landscapes are not harmed through inappropriate development.	It is agreed that reference should be made to protecting all landscapes, however it is not agreed that all landscapes should be afforded equal protection as it is appropriate to reflect the highly protected status of a

	particular site.
D07: Biodiversity and Geodiversity	
Biodiversity cannot be safeguarded in patches. Developers should demonstrate how they will protect all locations not just designated areas.	Reference to delivery of opportunities for a coordinated, strategic scale approach is already provided in para. 9.51 of the supporting text and is referenced in Policy D10 in the context of minerals and waste site reclamation, where it is most likely to be relevant. It is therefore not considered necessary to refer to it further in this policy.
Concerned about the impact of fracking on the biodiversity	Impact of fracking covered in policy M16, M17 and M18. It is agreed that the policy should support the development of ecological networks in line with national policy.
Amend the wording of the policy 'THE CONTEXT OF WETLAND HABITAT CREATION (E.G. REED BEDS AND WET GRASSLAND), RESTORATION SCHEMES SHOULD CONTRIBUTE TO ESTABLISHING AREAS OF HABITAT WETLAND LARGER THAN 200HA AND, IDEALLY, LARGER THAN 500-800HA (THIS SCALE WOULD PROVIDE SUFFICIENT HABITAT FOR HEALTHY POPULATIONS OF NEWLY COLONISING SPECIES SUCH AS A PURPLE HERON. Buffer zones to protect wildlife protected sites should be included. Reference policy 118 of the NPPF which states biodiversity offsetting cannot be regarded as mitigation for loss of irreplaceable habitats. Wildlife corridors and stepping stones should be referenced in the policy.	It is agreed that reference should be made in the Plan (Policy D10) to the creation of landscape scale benefits where practicable. However, it should be recognised that opportunities to deliver schemes on this scale are not currently known to exist in the area and a more flexible approach to delivery of benefits will be required. The benefits of wetland habitat creation also need to be balanced with protection of the potential of best and most versatile agricultural land, which overlaps significantly with areas of minerals resources in the plan area. It is considered appropriate to make reference to Natural England's Impact risk Zones in the Policy to help address this matter.
Offsetting takes a disproportionate role in the Policy. Minerals extraction can only take place where they occur and it is often not possible to find alternatives. Offsetting impacts can often be achieved within the development itself i.e. through restoration. The requirement within the policy would increase regulatory burden on the minerals industry.	Noted. Whilst it is not considered likely that circumstances will arise frequently where such an appropriate to include relevant guidance in the plan.

Advise that in line with the Conservation of Habitats and Species Regulations 2010 (as amended) the final section of the policy regarding offsetting should make it clear that developments within or outside but likely to have adverse effects on the integrity of a Natura 2000 or Ramsar site, cannot be subject to biodiversity offsetting. The exception to this would be where there are Imperative Reasons of Overriding Public Interest (IROPI).	Noted. Whilst it is not considered likely that circumstances will arise frequently where such an approach is required it is considered that it would, nevertheless, be appropriate to include relevant guidance in the Plan.
It is considered reasonable to disregard the biodiversity if it is 'unavoidable' or 'not possible to mitigate against'. This implies that environmental considerations must always take a back seat to economic requirements. How does this fit with sustainable development? What would be considered exceptional circumstances to apply the protection the other way around?	Whilst this comment is noted it is considered that the Policy provides a reasonable balance between support for development and protection of important biodiversity and geodiversity assets and that it is generally consistent with national policy.
Policy is supported.	Noted
The policy repeats protection found in the NPPF, other policies in the plan and statutory provisions.	There are a substantial range of biodiversity and geodiversity features and assets in the area and it is considered appropriate to include local policy on this matter.
Connectivity and local access networks are important assets and should be protected.	PROW and public open space is covered under policy D02.
Concerned about the loss of agricultural land.	Protection of agricultural land is covered by Policy D12.
Include local geo-conservation groups within the implementation section. require Geodiversity Action Plans.	It is agreed that this should be referenced in relation to implementation of the policy.
Include SINCs. Recognise that offsetting will not always compensate for loss or damage of certain habitats.	SINCs, which area a local designation, fall within the scope of the first paragraph of the Policy.
Consideration should be given to the overall net gain in biodiversity and geodiversity which can be achieved through quarry restoration.	Net gain in biodiversity and geodiversity is included in Policy M10.
Ancient woodland should be included.	It is agreed that specific reference should be made to ancient woodland, which has significant presence in the plan area and that reference should also be made to protection of veteran trees.
Greater emphasis should be given to a strategic, coordinated and landscape scale approach to the creation of priority habitats in order to create ecological networks.	Reference to delivery of opportunities for a coordinated, strategic scale approach is already provided in para. 9.51 of the supporting text and is referenced in Policy D10 in the context of minerals and waste site reclamation, where it is most likely to be relevant. It is therefore not

	considered necessary to refer to it further in this policy.
D08: Historic environment	
Refer to the buffer zone of the World Heritage Site at Fountains Abbey.	It is agreed the text should be revised to more accurately reflect this point.
The policy doesn't include locally designated areas.	The policy applies as relevant to designated assets as stated in introductory text through use of term heritage assets.
Para 9.61 is endorsed as true reflection of the value of the Yorkshire Wolds.	Noted
Supports the use of the managing landscape change project as good practice.	Noted.
The setting of Ryedale districts' other landscape assets are not fully recognised.	Landscape is covered in Policy D06. The preamble to the policy should be revised to clarify that all landscapes will be protected.
The policy is supported.	Noted.
AWRP does not comply with this policy	The AWRP facility has already been permitted.
The policy repeats national policy. The Historic city of York has protection through the RSS policy Y1 and YH9, these will be replaced by policies in the York Local Plan. It is not necessary to include a policy within this Plan.	This is not agreed. There are a substantial range of historic features and assets in the area and it is considered appropriate to include local policy on this matter.
The justification and sustainability appraisal for this policy are not supported.	It is considered that the policy as currently worded is consistent with national policy.
The wording 'where appropriate' should be changed to 'where possible'	This is not agreed.
Reference the undesignated but important sites that exist within the Vale of Pickering	Noted. Archaeological resources in Pickering are referenced in the policy.
The policy doesn't include reference to non-designated heritage assets throughout the plan area	The policy applies as relevant in both designated and non-designated assets, as stated in the introductory text through the use of the term heritage assets. The Policy also makes reference to certain non-designated assets of wider relevance to the Plan area.
The policy should include reference to designated areas of the AONBs and National Park and link to policy D04	These are addressed specifically in Policy D04 and other relevant policies in the Plan and it is not considered necessary to refer to them here.
The Howardian Hills AONB should be included in this policy.	Howardian Hills is addressed specifically in Policy D04 and other relevant policies in the Plan and it is not considered necessary to mention them here. The historic elements are covered by the phrase 'distinctive character and sense of place'.

D09: Water Environment	
There should be greater protection of the water environment and aquifers and ground water sources.	Policy and supporting text has been amended in line with Environment Agency advice.
Concerned about the impact of fracking on the water environment.	Protection of water in relation to oil and gas development is also addressed in Policies M16, M17 and M18.
The EA position statements on water pollution are important but fall short of the necessary protection.	It is considered that the policy and the Environment Agency position statements operate in parallel to ensure an appropriate degree of protection relevant to the various roles. A number of policies in the Plan, in combination, serve to protect groundwater from a land use perspective.
The plan makes minimal reference to the Water Framework Directive (WDF)	It is agreed that further reference to the Waste Framework Directive should be provided in the supporting text and elsewhere in the Plan as appropriate.
Support the recognition of increased risk to flooding as a result of climate change. Flooding could be a problem for safety of waste water from fracking.	Policy and supporting text has been amended in line with Environment Agency advice. Protection of water in relation to oil and gas development is also addressed in Policies M16, M17 and M18.
Include a cross reference to other Risk management Authorities to ensure a holistic approach to flood management.	Noted. Reference to Environment Agency advice and guidance has been included in the supporting text.
The Policy is supported.	Noted
The policy should make it clear that it is protecting ecological receptors, such as designated sites, as well as human ones.	It is agreed that the supporting text should be revised to clarify that this can be a relevant consideration when assessing the impact of proposals on water quality under the policy.
Have concerns about text in the second sentence in the second paragraph of the policy which states: 'Development which would have an adverse impact on principal aquifers and Source Protection Zones will only be permitted where the need for, or benefits of, the development clearly outweigh any harm caused.' Concerned this this could lead to confusion over what could constitute acceptable development where this may appear to run contrary to the Position Statements in 'Groundwater protection: Principles and practice (GP3). GP3 makes clear that the Environment Agency would object to development that poses an unacceptable risk of pollution or harmful disturbance to groundwater flow. Recommend that the second sentence is removed from the policy	It is agreed that the policy and text should be revised to ensure greater consistency with Environment Agency advice and greater clarity on potential sources of flooding.

or amended to take account of the constraints GP3 places on development. The wording of the policy needs to change in light of the accepted understanding of what is meant by 'surface water' flooding. Surface water flooding now has a specific meaning of pluvial (rainfall) flooding, or flooding as a result of overland flows. To include flooding from watercourses (rivers, streams etc.) we suggest the wording of the second sentence in the third paragraph of the policy is amended so it reads: 'Development which would lead to an unacceptable risk of, or be at unacceptable risk from ALL SOURCES OF FLOODING I.E. SURFACE AND GROUNDWATER FLOODING AND FLOODING FROM RIVERS AND COASTAL WATERS WILL NOT BE PERMITTED.' Without the above amendment the policy does not address flooding from watercourses.	
Consider reviewing the Environment Agency potential flood relief	Noted. This is being addressed through the sustainability appraisal
schemes involving the extraction of sand and gravel.	including strategic flood risk assessment.
Fracking may involve development in SPZs and Aquifers. The policy should relate to SPZ1 only.	Policy wording has been revised in line with Environment Agency advice.
The policy does not include over abstraction and/ or drought. There should be a water use hierarchy.	Policy and supporting text has been amended in line with Environment Agency advice. Protection of water in relation to oil and gas development is also addressed in Policies M16, M17 and M18.
Do not agree with the sustainability appraisal as when agricultural land is lost to gravelling and is restored to wetland/lakes, the reason is often to benefit nature conservation. Flood alleviation is often secondary to this. River flood water is high in nutrients and when they flood a quarry it becomes contaminated long term by these nutrients.	This policy is consistent with Environment Agency advice.
The potential to effect the mineral and chemical composition of water should be a consideration in the determination of planning applications for minerals and waste.	It is agreed that the supporting text should be revised to clarify that this can be a relevant consideration when assessing the impact of proposals on water quality under the policy.
The policy should not be used to control matters which are already controlled by other regulatory regimes. It is also not necessary to repeat national policy. The policy should make it clear that applicants are not unreasonably required to contribute	It is considered that the policy already indicates that the requirement applies in the context of specific proposals and that no further clarification is needed.

to flood alleviation that does not relate to their development.	
D10: Reclamation and Afteruse	
The importation of material should also be facilitated where this assists in the remediation of ground conditions. In part two include: 'THE REDEVELOPMENT OF SITES FOR APPROPRIATE USES WHICH CONTRIBUTE TO SOCIAL OR ECONOMIC REGENERATION, INCLUDING THE DEVELOPMENT OF RESIDENTIAL AND COMMERCIAL SCHEMES WHERE APPROPRIATE.'	It is considered that this would lack sufficient clarity and would be outside the scope of the minerals and waste plan.
There is no mention of abandoned wells and longer term management of abandoned wells.	Long term management of abandoned wells is outside the scope of the Plan. Policy D10 applies as relevant to proposals involving fracking. Further guidance on restoration of hydrocarbon development sites is provided in Policy M18.
The policy is supported.	•
Criterion i) should be deleted. The majority of sites are restored to agriculture and restoration des not normally involve communities or other stakeholders as this may over complicate the restoration process.	It is agreed that the policy should be amended to indicate that the criteria in Part one are intended to apply where appropriate to the scale nature and location of the development.
The policy should be revised to take account of fracking	Noted. The impact of hydrocarbon development is dealt with in Policies M16, M17 and M18.
Consider rewording to make the policy less onerous "APPLICANTS ARE ENCOURAGED TO DISCUSS PROPOSALS AT AN EARLY STAGE WITH LOCAL COMMUNITIES AND OTHER RELEVANT STAKEHOLDERS AND WHERE PRACTICABLE REFLECT THE OUTCOME OF THOSE DISCUSSIONS IN SUBMITTED SCHEMES." Additionally Part Two (viii) would only be achievable with large areas of land under the control of the developer. This should be borne in mind as expectations may be created that cannot be delivered. This would become a soundness issue which needs to be addressed to ensure all parts are truly and realistically deliverable. However, the more targeted approach to restoration is supported.	It is agreed that the policy should be amended to indicate that the criteria in Part one are intended to apply where appropriate to the scale, nature and location of the development.
Given the scale of opportunity that mineral site restoration provides for helping to halt and reverse on-going declines in	It is agreed that the policy should be revised to clarify the intended approach.

biodiversity part viii in part two of the policy should be amended slightly to: 'PROMOTING THE DELIVERY OF SIGNIFICANT NET GAINS FOR BIODIVERSITY AND THE ESTABLISHMENT OF A COHERENT AND RESILIENT ECOLOGICAL NETWORK; THIS SHOULD INCLUDE IMPROVEMENTS TO HABITAT NETWORKS AND CONNECTIVITY BETWEEN THESE, including the creation of Biodiversity Action Plan habitats, based on contributing towards established objectives' Concerned about the emphasis given to creating areas of best and most versatile land during reclamation of sites. The restoration to BMV land should not automatically favour restoration to agriculture, biodiversity-led restoration can also preserve soils. The wording of part i) in part 2 should be amended to: 'In areas of best and most versatile land, prioritising the protection of soils and RESTORING TO A CONDITION AND QUALITY SUCH THAT, IF REQUIRED IN THE LONG TERM, THAT LAND AND SOIL WOULD BE IN A STATE CAPABLE OF SUPPOTING AGRICULTURE.	
The proposals for some sites do not appear to take account of the polices for aviation safety/safeguarding	Proposals for sites need to take account of relevant development management policies as part of planning applications.
All applications for sites should include a detailed restoration proposal. The policy should make it clear that operators will be required to enter section 106 agreements. The policy should recognise the 'exceptional circumstances' which would result in financial bonds and guarantees being sought.	Requirements for phased restoration and for longer term management is already referenced in part one vi and vii of the policy and in the relevant supporting text, including reference to use of s.106 agreements.
Recognise the extent to which site restoration will vary for different mineral types and different types of development.	It is agreed that the policy should be amended to reflect that its application is influenced by the nature, scale and location of the development proposed.
The policy must be strengthened and state that applicants are required/must consult/engage with local communities.	It is not considered appropriate to make this an express requirement taking into account the requirements of national policy. (NPPF para 189).
The policy should be amended to include reference to land which is being restored, but have previously been farmed is restored to such a condition it is capable of being farmed again.	It is considered that the Policy as currently worded appropriately reflects the national policy of safeguarding the long term potential of best and most versatile land.
Do not support this policy as it would result in negative impacts in	Noted. It is agreed that the policy should be revised to promote net gains

y. e or
; OI
tercare
ity
be
e
)
ould
ration

There should be an agreed amount of high quality land that can be lost though development but no more than that.	Minerals development is temporary and it is likely to be practicable to restore most hydrocarbon development sites to agriculture. Minerals can only be worked where they occur, other policies in the Plan deal with restoration of mineral sites.
Supporting text should make it clear that to meet the objectives set out in paragraph 9.103 the Council will require prospective developers to ensure that sufficient site specific Agricultural Land Classification (ALC) survey data is available to inform decision making. Where no reliable information is available a new detailed ALC survey should be provided, together with proposals for mitigating any adverse impacts on soil resources or irrevocable loss of high quality land.	It us agreed that this should be referenced in the text, although it is considered that a minimum threshold of 1ha site area should be applied to avoid a disproportionate need for information for small scale proposals.
Amended to refer to reclamation to 'AGRICULTURE FORESTRY OR AMENITY (INCLUDING BIODIVERSITY' rather than just agriculture.	As the policy is concerned specifically with agricultural land it is considered appropriate to make specific reference to this in the policy. The approach for other forms of restoration is clarified in Policy D10.
In some cases, soils may have particular qualities which mean they are important for biodiversity, even if they are not suitable for formation of best and most versatile agricultural land. Such soils are also a valuable resource and should, WHEREVER PRACTICABLE, BE SAFEGUARDED FROM ANY ADVERSE IMPACTS OF THEIR DISTURBANCE OR DEVELOPMENT.' OTHER SOILS SHOULD be retained, CAREFULLY MANAGED and used effectively as part of site restoration in order to ensure that their MULTI-FUNCTIONAL value (ecosystem services) is preserved.'	It is agreed that the policy should be revised to reflect this.
To what extent is farmland is supported by Policy D12 when proposals for extraction will damage it for little return.	Best and Most Versatile Agricultural Land is covered by this policy in line with national policy.
The policy is supported	Noted
Policy wording should be updated to: 'Reclamation proposals for minerals and waste development on best and most versatile land DO NOT HAVE TO MAKE PROVISION FOR AN AGRICULTURAL AFTERUSE. FOR EXAMPLE, BIODIVERSITY-LED RESTORATION, SUCH AS WETLAND HABITAT CREATION, MAY BE A MORE APPROPRIATE OPTION IN SOME CASES. HOWEVER, SUCH	It is agreed that the policy should be revised to better reflect the objective of ensuring retention of long term potential of soil resources in BMV land.

LAND SHOULD BE RESTORED TO A CONDITION AND QUALITY SUCH THAT, IF REQUIRED IN THE LONG TERM, THE LAND AND SOIL WOULD BE IN A STATE CAPABLE OF SUPPORTING AGRICULTURE.	
Delete the words 'unnecessary and' in the first sentence of the policy. Replace with 'BEST AND MOST VERSATILE AGRICULTURAL LAND WILL BE PROTECTED FROM IRREVERSABLE LOSS.' All applications state why the loss of agricultural land is 'necessary'. Generally because of quarrying beneath the water table and not being able to fill the void to restore it to agriculture. The second paragraph of the policy should be amended to reflect Paragraph 13 of the old MPG7 - 'On many sites the ability to achieve high standards of reclamation should enable mineral extraction to occur without the irreversible loss of land quality. Where minerals underlie the best and most versatile agricultural land it is particularly important that restoration and aftercare preserve the long-term potential of the land as a national, high quality agricultural resource.	It is considered reference to 'unnecessary' is appropriate taking into account the requirements of para. 112 of the NPPF, which recognises that there may be circumstances that justify development on BMV land.
Agree with the aims - soil retention and bunding for example. The land take for fracturing development is comparatively small and accords with the aims of this policy in terms of the ability to return the site back to its original condition post appraisal/assessment/production.	Noted
The final sentence is removed and replaced with 'DEVELOPMENT PROPOSALS WILL BE REQUIRED TO DEMONSTRATE THAT ALL PRACTICABLE STEPS WOULD BE TAKEN FOR SOIL RESOURCES TO BE CONSERVED AND MANAGED IN A SUSTAINABLE WAY. DEVELOPMENT WHICH WOULD DISTURB OR DAMAGE ANY SOILS OF HIGH ENVIRONMENTAL VALUE (E.G. PEATS AND OTHER SOILS CONTRIBUTING TO ECOLOGICAL CONNECTIVITY, CARBON STORES SUCH AS PEATLANDS ETC) WILL NOT NORMALLY BE PERMITTED.'	Noted. It is agreed that the policy should be revised to refer to this.

D13:Coal Mining Legacy	
The policy is supported	Noted
Chapter 10: Introduction to site allocations (Appendix 1)	
A wide range of responses were received in relation to site the sites presented for consideration as preferred and discounted sites.	Issues raised will be considered through the Site Assessment process where relevant and also within the identification of the key sensitivities and identification of development management matters to be considered in any future application where appropriate.

Appendix 6A- List of consultees for Supporting Documents

Minerlas industry workshop and Aggregate Supply Options Paper June 2013

Darrington Quarries Ltd
Morley Brothers
Eggborough Power
UK Coal
Tarmac
Cemex
Aggregate Industries
Hanson
Lafarge- Tarmac
Sherburn Stone
Lightwater Quarries
Fenstone Quarries Ltd
W C Watts Ltd
S Smith and Son
Meakin Properties
DM Richardson, C/o Land and
Development Practice
Drax Power Station
UK Coal
Minerals Product Association
Crown Estate
Marine Management Organisation
British Aggregates Association
Cook and Son
Plasmor

List of consulteees – Demand for Aggregate forecasting June 2014

Operator
Cemex
Fenstone Quarries Ltd
Hanson
Meakin Properties
Sherburn Stone
W C Watts Ltd
Marine Management Organisation
Aggregate Industries
British Aggregates Association
Crown Estate
Darrington Quarries Ltd
Drax Power Station
Eggborough Power
Lafarge

Lightwotor Ougrico
Lightwater Quarries Minerals Product Association
Morley Brothers
S Smith and Son
UK Coal
Cook and Son
DM Richardson, C/o Land and
Development Practice
Doncaster Metropolitian Borough
Council
Wakefield Metropolitian District Council
Leeds City Council
Bradford City Council
East Riding of Yorkshire Council
Durham County Council
Lancashire County Council
Cumbria County Council
Middlesbrough Council
Stockton Council
Darlington Council
Redcar and cleveland Council
Derbyshire County Council
Nottinghamshire County Council
South Tyneside Council
North East AWP
Association of Greater Manchester
Authorities
North West AWP
East Midlands AWP
Peak district National Park
Hull City Council
York and North Yorkshire & East Riding
Local Enterprise Partnership
Leeds City Region LEP
Humber LEP (includes Scarborough)
Tees Valley LEP
Craven District Council
Hambleton District Council
Harrogate Borough Council
Richmondshire District Council
Ryedale District Council
Scarborough Borough Council
Selby District Council Kirklees
Calderdale District Council
Caluerdale District Couricii

Hartlepool Borough Council
Sheffield City Council
Rotherham
Barnsley

LAA Consultees Jan 2013

Darrington Quarries Ltd
Morley Brothers
Eggborough Power
UK Coal
Tarmac
Cemex
Aggregate Industries
Hanson
Lafarge
Sherburn Stone
Lightwater Quarries
Fenstone Quarries Ltd
W C Watts Ltd
S Smith and Son
Meakin Properties
DM Richardson, C/o Land and
Development Practice
Drax Power Station
UK Coal
Minerals Product Association
Crown Estate
Marine Management Organisation
British Aggregates Association
Tarmac-lafarge
Cook and Son

LAA consultees March 2013

D M Richardson
Wentvalley Aggregates
Plasmor Ltd
Drax Power Ltd
Eggborough Power Ltd
Minerals Products Association
Harworth Estates (UK Coal Operations Ltd)
The Marine Management Organisation
The Crown Estate
Tarmac
Sherburn Stone Co. Ltd
FCC Environment
Aggregate Industries
Hanson UK
Cook & Son (Sand Suppliers) Ltd

Fenstone Minerals Ltd
Lightwater Quarries Ltd
W Clifford Watts & Co Ltd
CEMEX
Lafarge Tarmac
Samuel Smith Old Brewery
Morley Bros
British Aggregates Association
Wakefield Metropolitian District Council
Leeds City Council
Bradford City Council
Doncaster Metropolitian Borough Council
Durham County Council
East Riding of Yorkshire Council
Lancashire County Council
Cumbria County Council
Middlesbrough Council
Stockton Council
Darlington Council
Redcar and cleveland Council
Derbyshire County Council
Nottinghamshire County Council
South Tyneside Council
North East AWP
Association of Greater Manchester Authorities
North West AWP
East Midlands AWP
Peak district National Park
Hull City Council
York and North Yorkshire and East Riding LEP
Leeds City Region Partnership
Hull and Humber LEP
Tees Valley Unlimited LEP

LAA 2014- LAA sent 19th May 2014

Cemex
Aggregate Industries
Hanson
Lafarge
Minerals Product Association
Marine Management Organisation
Darrington Quarries Ltd
Morley Brothers
Eggborough Power
Sherburn Stone
Lightwater Quarries
Fenstone Quarries Ltd

W C Watts Ltd
S Smith and Son
Meakin Properties
Drax Power Station
UK Coal
Crown Estate
British Aggregates Association
Cook and Son
DM Richardson, C/o Land and
Development Practice
Wakefield Metropolitian District Council
Leeds City Council
Bradford City Council
Doncaster Metropolitian Borough
Council
Durham County Council
East Riding of Yorkshire Council
Lancashire County Council
Cumbria County Council
Middlesbrough Council
Stockton Council
Darlington Council
Redcar and cleveland Council
Derbyshire County Council
Nottinghamshire County Council
South Tyneside Council
North East AWP
Association of Greater Manchester
Authorities
North West AWP
East Midlands AWP
Peak district National Park
Hull City Council
York and North Yorkshire and East
Riding LEP
Leeds City Region Partnership
Hull and Humber LEP
Tees Valley Unlimited LEP

LAA Update Dec 2014

LafargeTarmac
Marine Management Organisation
Eggborough Power
Lightwater Quarries
Crown Estate
Cemex
Aggregate Industries
Hanson
Minerals Product Association
Darrington Quarries Ltd/FCC
Morley Brothers

Sherburn Stone
Fenstone Quarries Ltd
W C Watts Ltd
S Smith and Son
Meakin Properties
Drax Power Station
UK Coal
British Aggregates Association
British Marine Aggregate Producers
association
Cook and Son
DM Richardson, C/o Land and
Development Practice
Leeds City Council
Doncaster Metropolitian Borough
Council
Durham County Council
Cumbria County Council, County
Middlesbrough Council
Stockton Council
Darlington Council
Redcar and cleveland Council
South Tyneside Council
Wakefield Metropolitian District Council
Bradford City Council
East Riding of Yorkshire Council
Lancashire County Council
Derbyshire County Council
Nottinghamshire County Council
North East AWP
Association of Greater Manchester
Authorities
North West AWP
East Midlands AWP
Peak district National Park
Hull City Council
Kirklees Council
Calderdale Council
Sheffield Council
Rotherham Council
Barnsley Council
Hartlepool Council
York and North Yorkshire & East Riding
Local Enterprise Partnership
Leeds City Region LEP
Humber LEP
Tees Valley Unlimited LEP
Harrogate District Council
Ryedale District Council
Environment Agency
Natural England
English Heritage
Highways Agency
, _ ,

York and North Yorkshire Local Nature
Partnership
Craven District Council
Hambleton District Council
Richmondshire District Council
Scarborough District Council
Selby District Council
Northern Upland Chain Local Nature
Partnership

Feb 2015- YHAWP LAA First Review

Leeds City Council

Doncaster Metropolitan Borough Council

Wakefield Metropolitan District Council

Bradford City Council

East Riding of Yorkshire Council

Kingston upon Hull City Council

Rotherham Metropolitan Borough Council

Sheffield City Council

North Lincolnshire Council

North East Lincolnshire Council

Kirklees Council

Barnsley Council

Calderdale Council

Crown Estate

Aggregate Industries

British Aggregate Association

British Marine Aggregate Producers

Association

Cemex

Hanson

LafargeTarmac

Mineral Products Association

Marine Management Organisation

LAA 2016 and Area of Search paper

FCC Environment
Morley Brothers
Plasmor
LafargeTarmac
Cemex
Aggregate Industries
Hanson
Sherburn Stone
Lightwater Quarries
Fenstone Quarries Ltd
W C Watts Ltd
Leases Farm Ltd

Mineral Products Association
Meakin Properties
Cook and Son
DM Richardson

LAA 2016 only

Marine Management Organisation
S Smith and Son
Drax Power Station
Crown Estate
British Aggregates Association
Middlesborough Council
Redcar and Cleveland Council
Stockton Council
Darlington Council
Durham Council
Cumbria Council
Lancashire Council
Bradford Council
Leeds Council
Wakefield Council
Doncaster Council
East Riding Council

Cross-boundary safeguarding Paper Consultees August 2014 and Dec 2014

Middlesborough Council
Redcar and Cleveland Council
Stockton Council
Darlington Council
Durham Council
Cumbria Council
Lancashire Council
Bradford Council
Leeds Council
Wakefield Council
Doncaster Council
East Riding Council

Infrastructure Safeguarding Paper

Cemex
Aggregate Industries
Hanson
Lafarge
Minerals Product Association
Marine Management Organisation
Darrington Quarries Ltd
Morley Brothers

Facility and the Devices
Eggborough Power
Sherburn Stone
Lightwater Quarries
Fenstone Quarries Ltd
W C Watts Ltd
S Smith and Son
Meakin Properties
Drax Power Station
UK Coal
Crown Estate
British Aggregates Association
Cook and Son
DM Richardson, C/o Land and
Development Practice
Wakefield Metropolitian District Council
Leeds City Council
Bradford City Council
Doncaster Metropolitian Borough
Council
Durham County Council
East Riding of Yorkshire Council
Lancashire County Council
Cumbria County Council
Middlesbrough Council
Stockton Council
Darlington Council
Redcar and cleveland Council
Derbyshire County Council
Nottinghamshire County Council
South Tyneside Council
North East AWP
Association of Greater Manchester
Authorities
North West AWP
East Midlands AWP
Peak district National Park
Hull City Council York and North Yorkshire and East
Riding LEP
Leeds City Region Partnership
Hull and Humber LEP
Tees Valley Unlimited LEP

Demand for aggregate forecasting

Craven
Hambleton
Harrogate
Richmondshire

Ryedale	
Scarborough	
Selby	
Kirklees	
Calderdale	
Hartlepool	
Sheffield	
Rotherham	
Barnsley	
York and North Yorkshire & East Riding	J
Local Enterprise Partnership	
Leeds City Region LEP	
Humber Lep	
Tees Valley Unlimited	
Doncaster Metropolitian Borough	
Council	
Wakefield Metropolitian District Council	
Leeds City Council	
Bradford City Council	
East Riding of Yorkshire Council	
Durham County Council	
Lancashire County Council	
Cumbria County Council	
Middlesbrough Council	
Stockton Council	
Darlington Council	
Redcar and cleveland Council	
Derbyshire County Council	
Nottinghamshire County Council	
South Tyneside Council	
North East AWP	
Association of Greater Manchester	
Authorities	
North West AWP	
East Midlands AWP	
Peak district National Park	
Hull City Council	
Cemex	
Fenstone Quarries Ltd	
Hanson	
Meakin Properties	
Sherburn Stone	
W C Watts Ltd	
Marine Management Organisation	
Aggregate Industries	
British Aggregates Association	
Crown Estate	
Darrington Quarries Ltd	
Drax Power Station	
Eggborough Power	

Lafarge
Lightwater Quarries
Minerals Product Association
Morley Brothers
S Smith and Son
UK Coal
Cook and Son
DM Richardson, C/o Land and
Development Practice

Appendix AA: Summary of key messages against sites received during the Issues and Options, Supplementary Sites and Preferred Options Consultation Stages.

Key Messages from responses

The following sets out, for each submitted site, issues raised in consultation and which were taken into consideration, alongside other matters, through the site assessment process.

MJP03: Scarborough Field, adjacent to Forcett Quarry

- proximity to Scheduled Monuments, Registered Park and Garden, Conservation Area and Listed Buildings in the area
- the impact that extraction may have on the elements which contribute to the significance of these features
- traffic impact including: suitability of the access, local roads and junction with the A66 and whether improvements required, potential for sustainable transport
- impacts on: SINCs, woodland and rights of way
- depth of soil and overburden above resource
- flood risk assessment, proximity to watercourses, surface water drainage information and design

MJP04: Aram Grange, Asenby

- the crossing of the site by a high pressure gas pipeline
- proximity to and potential impacts on Scheduled Monuments, Conservation Area and Listed Buildings in the area
- traffic impact including: suitability of the access and local roads and whether improvements required, potential for sustainable transport
- restoration (including opportunities for habitat creation and potential for flood storage & potential birdstrike hazard)
- proximity to villages and properties
- impacts on: amenity, health, residents, Cundall Manor School landscape character, landscape setting of River Swale and Baldersby Park, BMV agricultural land, woodland, wildlife, protected species, livestock, rights of way, property security, non-motorised users, RAF Topcliffe and Dishforth airfield
- nature of mineral resource
- potential prematurity
- the sensitivity of the landscape to development
- effects of noise, dust, vibration, emissions and visual intrusion
- flood risk assessment, surface water drainage information and design, proximity to watercourses

MJP05: Lawrence House Farm, Scotton

- proximity to and potential impacts on Scheduled Monument, Conservation Areas, Listed Buildings
- restoration (including opportunities for habitat creation)
- proximity to SSSI
- impacts on: landscape, BMV agricultural land, trees, landscape character of Nidd Hall and its associated parkland, setting of Registered Park and Garden, school and businesses, tranquillity of Scheduled Monument, Conservation Areas, Listed Buildings, rights of way, amenity
- sensitivity of the landscape to development
- traffic impact including: suitability the access and local roads and whether improvements required, cumulative impact with traffic from the business park
- flood risk assessment, surface water drainage information and design, proximity to watercourses

MJP06: Langwith Hall Farm, east of Well

- location and impact in area of known archaeological importance
- proximity to and potential impacts on Scheduled Monuments, Conservation Areas and Listed Buildings, RAF Leeming & RAF Topcliffe
- flood risk assessment, flood storage provision and potential creation in restoration, surface water drainage information and design
- traffic impacts including: suitability of the access and local roads and whether improvements required, potential for sustainable transport
- impact on BMV agricultural land, habitats, trees, hedgerows, rights of way, landscape
- restoration (including opportunities for habitat creation and potential birdstrike hazard)

MJP07: Oaklands, near Well

- location and impact in area of known archaeological importance
- proximity to and potential impacts on Scheduled Monuments, Conservation Areas and Listed Building, RAF Leeming & RAF Topcliffe
- flood risk assessment, flood storage provision and potential creation in restoration, surface water drainage information and design
- impact on rights of way and their enjoyment, BMV agricultural land, habitats, trees, hedgerows, landscape
- restoration (including opportunities for habitat creation and potential birdstrike hazard)
- traffic impacts including: suitability of the access and local roads and whether improvements required

MJP08: Settrington Quarry

- proximity to and impacts on: Scheduled Monument, Listed Buildings and Conservation Area
- proximity to and impact on: River Derwent SAC (including hydrological impacts), SSSIs
- flood risk assessment, surface water drainage information and design
- traffic impacts including: suitability of the access and local roads, routing arrangements and whether improvements required
- impacts on: landscape, BMV agricultural land, wildlife, health & safety
- impact on non-motorised users of unclassified road (Langton Lane)
- effects of noise, dust, blasting, mud on road
- restoration

MJP09: Barlby Road, Selby

- proximity to and impact on: Listed Buildings
- traffic impacts including: suitability of the access and local roads and whether improvements required, potential for sustainable transport
- proximity to Olympia Park development site
- flood risk assessment, surface water drainage information and design
- effects on visual intrusion (including from Selby bypass, Trans Pennine Trail)

MJP10: Potgate Quarry, North Stainley

- proximity to and impact on Listed Buildings and their settings, archaeological remains
- effect of proposed extension to existing quarry, scale of site, loss of field boundaries
- traffic impacts including: suitability of the access and local roads, impact on right of way, on safety and amenity of non-motorised users
- impacts on: BMV agricultural land; SINC, trees and hedgerows, ecology including protected species, residents, local community, North Stainley, rights of way, AONB, landscape features and historic patterns, water supplies, livestock

- presence of existing infrastructure and association with Gebdykes Quarry and existing businesses
- effects of visual intrusion, noise, dust, blasting, pollution
- integration of restoration scheme with existing quarry and potential habitat biodiversity creation opportunities
- flood risk assessment, flood attenuation, surface water drainage information and design

MJP11: Gebdykes Quarry, near Masham

- proximity to and impact on: Listed Buildings, Conservation Areas, Registered Historic Park and Garden
- impacts on: ecology including SSSI (such as potential hydrogeological impacts), habitats, hedgerows, BMV agricultural land, pipelines, right of way, AONB, tourism
- landscape impact including: on river corridor and approaches to Masham from north and sensitivity of area to change
- flood risk assessment, flood attenuation, surface water drainage information and design
- traffic impacts including: suitability of the access and local roads and whether improvements required, potential for sustainable transport
- association with Potgate Quarry and existing businesses
- effects of visual intrusion, noise, dust, blasting, pollution
- restoration (including opportunities for habitat creation and potential birdstrike hazard) for site and existing quarry

MJP12: Whitewall Quarry, near Norton

- principle of extension to site
- mineral type
- traffic impact, including: volume of HGVs through Malton and Norton, suitability of the access and local roads and whether improvements required, potential for sustainable transport
- proximity to River Derwent SAC (including hydrological impacts), SSSIs
- impact on: existing bund and tree planting; air quality, economy of community including horse racing industry, residents, Malton and Norton, aquifer, landscape (including ridgeline), geodiversity, water main
- lifespan of existing quarry and its restoration
- proximity to Scheduled Monuments, Listed Buildings and Conservation Area
- effect of size of site and increasing number of businesses based there
- effects of dust, noise, visual intrusion, blasting
- flood risk assessment, flood attenuation, surface water drainage information and design

MJP13: Whitewall Quarry, near Norton (recycling)

- suitability of location for the development
- traffic impact including: suitability of the access and local roads and whether improvements required, potential for sustainable transport, accessibility to trunk roads
- proximity to and impact on Scheduled Monuments, Listed Buildings, Conservation Area, River Derwent SAC (including hydrological impacts), SSSIs
- impacts on: air quality, Malton and Norton, economy of community including horse racing industry, aquifer
- effects of noise and dust
- lifespan of existing quarry
- flood risk assessment, flood attenuation, surface water drainage information and design

MJP14: Ripon Quarry, North Stainley

- the location and charactertistics of the two areas: Manor Farm West and Pennycroft & Thorneyfields
- location in an area of known archaeological importance
- impacts on rights of way, the Ripon Rowel Way and its non-motorised users
- impact of surfacing of right of way, dirt, noise and nuisance, depth of proposed lakes
- impacts on: BMV agricultural land, tranquillity, wildlife, ecological sensitivity, SSSIs, wildlife, the river, its floodplain and associated habitats, geo-hydromorphology of the area, residents, landscape, RAF Leeming & RAF Topcliffe
- restoration including opportunities for/suitability of habitat creation such as wet woodland/lake/agriculture, flood storage and potential birdstrike hazard
- flood risk assessment, flood attenuation, surface water drainage information and design
- effects of noise, dust
- traffic impact including: suitability of the access and local roads and whether improvements required, potential for sustainable transport

also

- a) In respect of Manor Farm West
 - proximity to Scheduled Monuments and impact on elements which contribute to significance of those & other heritage assets (Listed Buildings, Registered Park & Garden)
- b) In respect of Pennycroft & Thorneyfields
 - crossing of the site by a high pressure gas pipeline
 - impacts on Registered Park & Garden, Listed buildings and Scheduled Monuments

MJP15: Blubberhouses Quarry, west of Harrogate

- location in and impact on AONB
- proximity to and impact on SPA and SAC, Listed Buildings, Natura 2000 site
- flood risk assessment, flood attenuation, surface water drainage information and design
- traffic impact including: suitability of the access and local roads and whether improvements required, potential for sustainable transport
- impacts on: habitats, birds and other wildlife, properties & built-up areas in vicinity, character of landscape, blanket bog,
- effects of noise, dust, handling peat
- capability of area to accept development

MJP16: Marfield Quarry, Masham

- proximity to and impact on: Conservation Areas, Listed Buildings
- flood risk assessment, flood attenuation, surface water drainage information and design
- traffic impact including: suitability of the access and local roads and whether improvements required, potential for sustainable transport
- potential for flood storage

MJP17: Land South of Catterick

- proximity to and impact on: Scheduled Monuments, Listed Buildings and Registered park & garden
- likelihood for important archaeological remains in area potentially of national importance
- traffic impact including: suitability of the access and local roads and whether improvements required, proximity to A1(M) and associated improvements, potential for sustainable transport
- effects of: noise, dust and visual intrusion
- impacts on: farmland, SSSI, rights of way, future use of Leases Lane as a link to bridleway route being created as part of the A1(M) improvements, RAF Leeming

- timetable for implementation
- flood risk assessment, flood attenuation and storage, surface water drainage information and design
- restoration including: opportunities for flood storage, potential birdstrike hazard

MJP21: Land at Killerby

- proximity to and impact on river (including its SINC), SSSI, flood plain
- impacts on: livestock water supplies from watercourses, residents, environment, amenity, ecology, wildlife and habitats, transport and access, landscape and its character, agricultural land (including BMV), air quality, non-motorised users, rights of way, properties, road safety, the economy, RAF Leeming, water main
- proximity to and impact on Scheduled Monuments, Listed Buildings and Conservation Area
- likelihood for important archaeological remains in vicinity of A1 area that are potentially of national importance
- status of current application
- whether sites are extensions to existing sites or proposed as a new site;
- effects of: invasive species, noise, lighting, vibration, dust, fumes, HGVs, visual intrusion, site size, cumulative impact with other proposed sites in the area
- traffic impact including: suitability of the access and local roads and whether improvements required, proximity to A1(M) and associated improvements to local road network
- flood risk assessment, flood attenuation and storage, surface water drainage information and design
- potential for improvements to rights of way network
- restoration including: opportunities for flood storage, potential birdstrike hazard

MJP22: Hensall Quarry

- proximity to and impact on Listed Buildings
- flood risk assessment, flood attenuation and storage, surface water drainage information and design, opportunities for flood storage as part of restoration
- traffic impacts including: suitability of the access and local roads and whether improvements required, potential for sustainable transport

MJP23: Jackdaw Crag, Stutton

- presence of overhead power line, high pressure gas pipeline and gas facility
- proximity to and impact on Registered Battlefield, Listed Buildings and Scheduled Monument
- proximity to A64
- effects of: HGVs, blasting, noise, dust, mud in road, prevailing wind, potential contamination, cumulative impact, visibility, landscaping and screening
- revision to site area
- Impacts on: aquifer, water resources, supplies and water quality; character of area, visual amenity, landscape character, locally important Landscape Area, Old London Road, properties, residents, brewing industry, health, non-motorised users, amenity, wildlife, SINC site, local economy, road safety, rights of way, ecology and local environment, Green Belt (openness & purpose)
- site is not within any statutory MOD safeguarding zone
- nature of geological resource (faulting)
- western part of site owned by a landowner who does not wish site to be used for development including extraction – (UPDATE – western part of site WITHDRAWN)
- potential for nature conservation mitigation
- traffic impacts including: suitability of the access and local roads and whether improvements

required, potential for sustainable transport

MJP24: Darrington Quarry Processing Plant Site and haul road

- proximity to and impact on: Conservation Area, Listed Buildings & Scheduled Monument
- impact on groundwater and abstractions including for drinking water
- need for hydrogeological risk assessment
- flood attenuation and storage, surface water drainage information and design
- traffic impacts including: suitability of the access and local roads and whether improvements required, potential for sustainable transport

MJP26: Barnsdale Bar Quarry, Kirk Smeaton (recycling)

- proximity to and impact on: Listed Buildings, Conservation Areas & Scheduled Monuments
- flood attenuation and storage, surface water drainage information and design
- impact on Long Lane between Kirk Smeaton and Barnsdale Bar
- traffic impacts including: suitability of the access and local roads and whether improvements required, potential for sustainable transport

MJP27: Darrington Quarry (recycling)

- proximity to and impact on: Listed Building, Conservation Area & Scheduled Monument
- impact on groundwater and abstractions including for drinking water
- need for hydrogeological risk assessment
- flood attenuation and storage, surface water drainage information and design
- impact of non-landfill waste operations if a risk to groundwater
- traffic impacts including: suitability of the access and local roads and whether improvements required, potential for sustainable transport

MJP28: Barnsdale Bar Quarry, Kirk Smeaton

- proximity to and impact on Scheduled Monument and Listed Buildings
- revisions to the site area
- potential for: screening of site; habitat creation (Magnesian limestone grassland)
- site does not lie within any statutory safeguarding zone
- impacts on: woodland, groundwater protection, the aquifer and licensed abstraction points
- flood attenuation and storage, surface water drainage information and design
- traffic impacts including: suitability of the access and local roads and whether improvements required, potential for sustainable transport

MJP29: Went Edge Quarry, Kirk Smeaton

- proximity to and impact on: SSSI & SINC sites, Conservation Area & Listed Building, River Went
- flood risk assessment, surface water drainage attenuation, storage and design
- location on principal aquifer; water table
- movement of waste off-site & use on-site to have appropriate permits or exemptions
- traffic impacts including: suitability of the access and local roads and whether improvements required, potential for sustainable transport

MJP30: West Heslerton Quarry

- likelihood for important archaeological remains in area potentially of national importance
- development management issues
- water supplies
- flood risk assessment, surface water drainage attenuation & storage
- traffic impacts including: suitability of the access and local roads and whether improvements

required

MJP31: Old London Road

- the crossing of the site by a high pressure gas pipeline
- proximity to and impact on: Registered Battlefield, historic and archaeological sites, SSSI, SINC site, properties, landfill site
- location in Green Belt and local landscape designation
- impacts on: openness of Green Belt, character of area, visual amenity, residents, users of Old London Road, road safety, non-motorised users of area, wildlife/ecology, health, amenity, leisure uses, tree preservation orders, building structures, Source Protection Zone, water supplies, water table and local breweries; ancient woodland, agricultural land; flooding; landscape, employment, livestock, bridleway
- traffic impacts including: suitability of the access, local roads and alternatives for access (e.g. old railway line or via White Quarry Farm to A64), maintenance of access, whether improvements required, potential for mitigation (passing places & road surface), potential for sustainable transport
- effects of HGVs, noise, dust, vibration, smell, vermin including birds, litter, cumulative impact with other site submissions, potential contamination
- potential as source of building stone
- flood risk assessment, surface water drainage, attenuation & storage

MJP32: Barsneb Wood, Markington

- proximity to and impact on Scheduled Monuments, Listed Buildings and disused quarries
- impact on elements which contribute to significance of the scheduled monuments
- traffic impacts including volume of traffic, suitability of the access and local roads and whether improvements required, potential for alternative access, potential for sustainable transport
- impacts on ancient woodland, hedgerows, rights of way, landscape character and sensitivity to change & development, setting of registered park & garden
- effects of noise, dust, lighting, pollution, compaction and erosion
- potential as source of building stone
- flood risk assessment, surface water drainage, attenuation & storage

MJP33: Home Farm, Kirkby Fleetham

- proximity to, impact on & crossing of river SINC and proximity to and impact on SSSI
- proximity to Scheduled Monuments, Listed Buildings and Conservation Area; potential impact on elements which contribute to the significance of the listed buildings & other heritage assets (known and unknown)
- impacts on: landscape, river, floodplain, wildlife, watercourses used for livestock water supply, residents, businesses, properties, employment, amenity, habitats, ancient woodland, invasive species, tranquillity, quality of life, BMV agricultural land, air quality, non-motorised users, health, leisure activities, road safety, water table, rights of way, risk of flooding, rural character, RAF Leeming
- traffic impacts including: suitability of the access and local roads and whether improvements required or alternative routes available, potential for sustainable transport
- effects of: HGVs, noise, vibration, dust, fumes, pollution, lighting, visual impact, landscaping, scale of development, cumulative impact with other submitted sites in area
- proposed new site rather than extension
- flood risk assessment, surface water drainage, attenuation & storage; material storage; potential for flood storage on restoration
- restoration including: potential for flood storage, potential for new routes for non-motorised

users, potential birdstrike hazard

MJP34: Potash

- Impacts on National Park, designated sites and areas (including historic, landscape and ecological); landscape, non-motorised users, rights of way, quality of life, amenity, residents, environment, economy
- effects of HGVs, visual intrusion
- site size, site life
- traffic impacts including: suitability of the access and local roads and whether improvements required, potential for sustainable transport, potential use of railway
- flood risk assessment, surface water drainage, attenuation & storage
- availability of alternative sources

MJP35: Ruddings Farm, Walshford

- proximity to and impacts on Registered Park & Garden, Listed Buildings, Conservation Area,
 Scheduled Monument and buildings at Ruddings Farm, SAC
- impacts on: A1(M), RAF Linton on Ouse, BMV agricultural land, wildlife, river and other watercourses, protected species, Green Infrastructure Corridor, landscape sensitive to inappropriate development
- traffic impacts including: suitability of the access and local roads and whether improvements required, potential for sustainable transport
- sustainability of land use and prematurity
- effects of HGVs, pollution
- flood risk assessment, surface water drainage, attenuation & storage, material storage;
 potential for flood storage on restoration
- restoration including: opportunities for habitat creation and potential birdstrike hazard

MJP37: Moor Lane Farm, Great Ouseburn

- crossing of the site by a high pressure gas pipeline
- proximity to and impact on Registered Park & Garden, Listed Buildings, Conservation Areas
- likelihood for important archaeological remains in area potentially of national importance
- impacts on: ancient woodlands and other trees, hedges, farm, amenity, rights of way, wildlife, habitat, screening, non-motorised users, tranquillity
- opportunities for landscape diversification
- sensitivity of the landscape to development
- traffic impacts including: suitability of the access and local roads and whether improvements required, potential for sustainable transport
- effects of scale, lifespan & restoration, cumulative impact, noise, dust, pollution, HGVs
- flood risk assessment, surface water drainage, attenuation & storage
- need for mitigation

MJP38: Mill Cottages, West Tanfield

- impacts on: properties, village, residents, businesses, tourism and leisure, local economy, amenity, health, quality of life, biodiversity, wildlife, habitats, BMV & other agricultural land, road safety, rights of way, non-motorised users, water table, floodplain and flooding, landscape
- effects of noise, dust, dirt, disruption, pollution, HGVs, flooding, visual impact, cumulative impact of quarrying, landfill and water areas
- type of restoration, including potential for use for flood storage upon restoration and habitat links

- proximity to and impacts on: Scheduled Monuments, Conservation Area, Listed Buildings, River Ure, landfill sites
- impact on elements which contribute to the significance of the listed buildings & other heritage assets
- traffic impacts including: suitability of the access and local roads and whether improvements required, potential for sustainable transport
- availability of alternative sites
- flood risk assessment, surface water drainage, attenuation & storage

MJP39: Quarry House, West Tanfield

- impacts on: properties, village and its setting, residents, businesses, tourism and leisure, amenity, health, ecology, BMV and other agricultural land, road safety, rights of way and leisure routes such as Ripon Rowel, non-motorised users, water table, floodplain and flooding, river bank stability, hydrology of river, landscape
- effects of noise, dust, HGVs, flooding, visual impact, cumulative impact of quarrying,
- type of restoration, including: depth of any water, or whether infill, potential for use for flood storage upon restoration
- proximity to and impact on: Scheduled Monuments, Conservation Area, Listed Buildings, River
 Ure
- impact on elements which contribute to the significance of the listed buildings & other heritage assets in an area of known archaeological importance
- traffic impacts including: suitability of the access and local roads and whether improvements required, potential for sustainable transport
- availability of alternative sites
- flood risk assessment, surface water drainage, attenuation & storage

MJP41: Scalibar Farm, Knaresborough

- presence of overhead power line
- proximity to and impacts on: Registered Parks and Gardens, Listed Buildings, Conservation Areas, farm, village, river
- impacts on landscape, river corridor, river hydrology, ecology, ancient woodland
- traffic impacts including: suitability of the access, local roads and access to strategic road network, whether highway improvements required, potential for sustainable transport
- effects of noise, dust, lighting, pollution
- type of restoration including depth of any proposed water body, sustainability, potential to diversify
- flood risk assessment, surface water drainage, attenuation & storage, material storage, potential for use for flood storage upon restoration

MJP43: Land west of Scruton

- proximity to and impact on: village, properties and businesses, Listed Buildings, Conservation
 Areas, Scheduled Monuments and other archaeological features
- traffic impacts including: suitability of the access, local roads, junctions (including absence of pavements, road width, HGV movements, capacity, level crossings) and whether improvements required, potential for sustainable transport
- impacts on: heritage assets, agricultural land (including BMV), hedgerows, woodland, countryside and rural community, village, economy, businesses (including food industries, fishery), properties, residents, amenity, wildlife, habitats, landscape, character (of landscape, rural area, villages), water table, watercourses, drainage, flooding risk, subsidence/land stability, rights of way and leisure routes, quality of life, health, land and water contamination,

- leisure (walking, cycling, riding) and tourism, Wensleydale Railway, road safety, tranquillity, overhead powerlines, RAF Leeming (including any proposals for water areas and potential for bird strike), pipelines, food production, Scruton Moor battlefield, Bedale-Aiskew-Leeming Bar Bypass, other road users (including non-motorised), impacts on livestock including horses
- effects of: cumulative impact with other developments (industrial estate, truckstop, bypass, A1 upgrade, other existing, past and submitted quarrying proposals, RAF Catterick & Leeming), HGVs and other traffic, machinery, noise, dust, dirt, lighting, vibration, fumes and emissions, prevailing wind, disruption, congestion, site size, visual intrusion, landownership, output, site shape, site life, type of restoration
- availability of alternative sites in area
- level of detail regarding the nature and design of the proposal
- permission for use of part of site as a borrow pit
- potential for alternative means of transport for material (railway)
- benefits and negative impacts (e.g. scope for restoration to benefit wildlife)
- flood risk assessment, surface water drainage, attenuation & storage

MJP44: Land between Plasmor Block making Plant

- proximity to and impact on Listed Building
- flood risk assessment, surface water drainage, attenuation and storage
- impact on right of way
- traffic impacts including: suitability of the access and local roads and whether improvements required, potential for sustainable transport

MJP45: Land North of Hemingbrough

- proximity to and impacts on Conservation Area, Listed Buildings, Scheduled Monuments
- proximity to and impact on SAC (including potential hydrological impacts)
- flood risk assessment, surface water drainage, attenuation and storage
- traffic impacts including: suitability of the access and local roads and whether improvements required, potential for sustainable transport
- impacts on: groundwater protection, the aquifer, rights of way, Trans Pennine Trail and National Cycle Network
- effects of: potential contamination, dewatering, water abstraction

MJP46: Kiplin plant processing site, Kiplin

- proximity to and impacts on Listed Buildings, Scheduled Monuments, RAF Leeming
- proposed retention as potential processing area for mineral extracted in area
- traffic impacts including: suitability of the access and local roads and whether improvements required, potential for sustainable transport
- effects of HGVs, noise, dust, fumes and cumulative impact if all sites proposed for quarrying go ahead
- impact on environment & wildlife
- flood risk assessment, surface water drainage, attenuation and storage, potential for flood storage upon restoration
- restoration issues including potential birdstrike hazard

MJP49: Metes Lane, Seamer

- proximity to Scheduled Monument & impact on elements which contribute to the significance of the Monument
- proximity to A64
- impacts on: wetland project, SINC sites, rights of way and associated links in network, water

- table, aquifer, groundwater, existing landfill site
- effects of: depth of extraction, infilling and potential for contamination
- flood risk assessment, surface water drainage, attenuation and storage, potential for flood storage upon restoration
- traffic impact including: suitability/safety and capacity of the access and local roads and whether improvements required, potential for sustainable transport

MJP50: Sands Wood, lane to east of Sandy Lane, Wintringham

- proximity to and impact on: Registered Park & Garden, Listed Buildings, Conservation Area and Scheduled Monument
- likelihood for important archaeological remains in area potentially of national importance
- potential impact on elements which contribute to the significance of the Registered Park & other historic assets
- proximity to A64
- impacts on: biodiversity; SINCs, woodland, SSSI, spring, water supplies
- need for visual screening of development
- flood risk assessment, surface water drainage, attenuation and storage
- traffic impacts including: suitability of the access and local roads and whether improvements required, potential for sustainable transport

MJP51: Great Givendale, Ripon

- proximity to and impact on: Registered Park and Garden, Listed Buildings, Conservation Area, unscheduled moat, property and medieval village, RAF Topcliffe and Dishforth airfield
- visual impact from Ripon
- impacts on river, canal, Green Infrastructure corridor, floodplain, river ecology and hydrology, amenity, recreational uses (rights of way, other paths, & boating), tourism, wildlife, economy, SSSI
- type of restoration (including depth of water and potential for right of way link (using bridging point if developed), potential for birdstrike risk
- flood risk assessment, surface water drainage, attenuation and storage, potential for flood storage upon restoration
- potential for gypsum related subsidence
- traffic impacts including: suitability of the access and local roads and whether improvements required, potential for sustainable transport

MJP52: Field SE5356 9513, to north of Duttons Farm, Upper Poppleton

- proximity to and impact on: Conservation Area, Listed Buildings, school, playing fields and City
 of York (including the special character and setting)
- effects of HGVs, pumping (if required), noise, dust, pollution, mud on road
- impacts on: village, amenity, SSSI, wildlife, existing lake, watercourse, Green Belt
- traffic impacts including: suitability of the access and local roads and whether improvements or restrictions required, potential for sustainable transport
- flood risk assessment, surface water drainage, attenuation and storage, potential for flood storage upon restoration
- restoration proposed by landfill

MJP53: Land to the north of Old London Road

- the crossing of the site by a high pressure gas pipeline
- proximity to and impact on: Registered Battlefield, Listed Buildings and impact on elements which contribute to the significance of the battlefield

- proximity to markets for material in Selby, York, Leeds and West Yorkshire
- impacts on: Green Belt and local landscape area, SSSI, openness of green belt and its character, amenity, residents and properties, road safety, rights of way, non-motorised users of area, users of Old London Road, wildlife, health, leisure and tourism, tree preservation orders, building structures, aquifer, groundwater Source Protection Zone, water table, water supplies and local breweries, SINC and ancient woodland, agricultural land, flooding, potential for contamination, employment
- traffic impacts including: suitability of the access and local roads and alternatives for access (e.g. old railway line or from A64 past White Quarry Farm), maintenance of access and potential for mitigation of traffic impact (passing places and road surface), potential for sustainable transport
- effects of: HGVs, noise, dust, disruption, landfill, vibration, smell, vermin (including birds), litter, visual intrusion; cumulative impact with other site submissions, lifespan of site
- flood risk assessment, surface water drainage attenuation, storage and design

MJP54: Mill Balk Quarry, Great Heck

- proximity to and impact on: Listed Buildings, landfill site
- flood risk assessment, surface water drainage attenuation, storage and design
- impact on: water table, aquifer, groundwater and water supplies, agricultural land, woodland
- effects of landfill & potential for contamination
- potential for restoration without infilling
- traffic impact including: suitability of the access and local roads and whether improvements required, potential for sustainable transport

MJP55: Land adjacent to former Escrick brickworks

- proximity to and impact on Conservation Areas, Listed Buildings, Registered Park & Garden
- potential for improvements & enhancement of Trans Pennine Trail
- potential for landscape screening of site
- site not in any statutory MOD safeguarding zones
- impacts on: BMV agricultural land, wildlife, pond, A19 & its capacity, ancient woodland/SINC, Trans Pennine Trail & its users, environment, residents, businesses, nursery, amenity, bridge over trail, SSSI
- site restoration to be to applicable contours, quality of restoration, potential for restoration to nature conservation including ponds
- effects of: size of site and lifespan of site (including revisions), recycling and reduction in landfill material available, HGVs, other developments in area, lighting, noise, dust, surface runoff, pollution to air & groundwater
- availability of alternative sites
- flood risk assessment impact, surface water drainage attenuation, storage and design, potential for flood storage upon restoration, proximity to landfill
- traffic impact including: suitability of the access and local roads and whether improvements required, potential for sustainable transport

MJP57: Potgate Quarry, North Stainley (recycling)

- proximity to and impact on: Listed Buildings
- impacts on: AONB, ecology including protected species, rights of way, landscape features and historic patterns
- effects of: noise, dust, visual intrusion, loss of field boundaries
- flood risk assessment impact, surface water drainage attenuation, storage and design
- traffic impact including: suitability of the access and local roads and whether improvements

required

MJP58: Old London Road, Stutton (recycling)

- proximity to and impact on: SSSI, Registered Battlefield, Listed Buildings
- impact on elements which contribute to significant of Scheduled Monuments & other heritage assets
- appropriateness in Green Belt; impact on openness of green belt & harm to character
- traffic impacts including: suitability of the access and local roads and alternatives for access (e.g. old railway line or from A64 past White Quarry Farm) and maintenance of access, and potential for mitigation of traffic impact (passing places & road surface), potential for sustainable transport
- effects of: HGVs, noise, dust, disruption, vibration, smell, vermin including birds, litter, visual intrusion, cumulative impact with other site submissions, potential contamination from recycling
- impacts on: road safety, residents, non-motorised users of area, users of Old London Road, rights of way, wildlife, health, amenity, Green Belt (including appropriateness, openness and character), leisure use, tree preservation orders, building structures, Source Protection Zone, aquifer, water table, water supplies & local breweries, SINC & ancient woodland, agricultural land, flooding, landscape, employment, amenity
- flood risk assessment impact, surface water drainage attenuation, storage and design, potential for flood storage upon restoration

MJP59: Spikers Quarry, East Ayton

- proximity to and impact on: Scheduled Monument, Conservation Area, Listed Buildings
- impacts on non-motorised users, wildlife, ancient woodland, source protection zone, aquifer, National Nature Reserve, SSSI, rights of way, non-motorised users
- effects of hours of operation, noise, dust, blasting, lighting, extraction below water table, infilling (if proposed), contamination/pollution
- potential for additional right of way & screening
- flood risk assessment, surface water drainage attenuation, storage and design
- location relative to former quarry
- potential as source of building stone
- traffic impacts including: suitability of the access and local roads and whether improvements required, potential for sustainable transport

MJP60: Land West of Kirkby Fleetham

- impacts on: rural character, environment and countryside, landscape, hedges, woodland, habitats, wildlife and livestock, migrating birds, health, quality of life, amenity, tranquillity, residents, businesses, other developments (e.g. housing), school, churchyard and church, electricity supply, tourism, recreation, leisure, economy, agricultural land (including BMV), road safety, non-motorised & other road users, RAF Leeming, air quality, water table, watercourses, flooding, right of way, land stability, Objective 9, hydrology (if landfill proposed), employment
- effects of: prevailing wind, noise, dust, lighting, dirt/mud on road, pollution, emissions, fumes, blasting, smell, vermin, HGVs and other traffic, disruption, visual intrusion, potential birdstrike hazard, topography upon restoration, type of restoration (potential import of material for landfill); site size & lifespan, potential contamination
- effects arising from cumulative impact of: other development (A1 upgrade, Bedale-Aiskew-Leeming Bar bypass, truck stop,), other site submissions, existing quarries
- proximity to & impact upon properties, villages, Scheduled Monuments, Conservation Area,

- Listed Buildings, nearby lake, battlefield
- availability of alternative sites
- traffic impacts including: suitability of the access and local roads and whether improvements required, potential for sustainable transport
- landownership and economics of a land holding
- potential: hours of operation, landscape screening, pumping, habitat creation and site management upon restoration
- likelihood of important archaeological remains some of which may, potentially, be of national importance
- type of site: greenfield, not extension to an existing site
- compliance with national and local policy
- flood risk assessment impact, surface water drainage attenuation, storage and design

MJP61: Land to South of Alne Brickworks, Forest Lane, Alne

- location within airfield safeguarding zones
- support for brick manufacture
- proximity to and impact on Conservation Area and Listed Buildings
- potential for restoration to nature conservation (including ponds)
- flood risk assessment impact, surface water drainage attenuation, storage and design, waste management
- proximity to landfill site & potential migration of landfill gas
- impacts on right of way
- traffic impacts including: suitability of the access and local roads and whether improvements required, potential for sustainable transport

MJP62: Land at Toft Hill, Near Kiplin

- proximity to and impact on: Scheduled Monument and Listed Buildings
- location within airfield safeguarding zones
- impact on environment, agricultural land and habitats
- potential for screening
- effects of HGVs, dust, visual intrusion, cumulative impact
- traffic impact including: suitability of the access and local roads and whether improvements required, potential for sustainable transport
- potential scope for restoration to add to local landscape character
- Flood risk assessment, surface water drainage attenuation, storage and design; potential for flood storage upon restoration

MJP63: Brows Quarry, Malton

- proximity to and impact on: SAC (including hydrological impacts), groundwater, geodiversity, residents
- potential source of building stone (including for maintenance & repair of historic buildings)
- traffic impact including: need for a suitable access

MJP64: Cropton Quarry

- impact on: amenity, groundwater (including hydrological and quality)
- effects of pollution
- potential source of building stone (including for maintenance & repair of historic buildings)
- traffic impact including: suitability of the access and local roads

WJP01: Hillcrest Harmby

- proximity to and impact on: Conservation Area, Listed Buildings, Registered Park & Garden
- impacts on: residents, caravan site, village, 'gateway to the Dales', amenity, tourism, TPO trees, rights of way, ecology including beck and waterfall
- effects of: proposed building, proposed cessation of scrap yard use, visual intrusion, HGVs noise, dust, odour, runoff, pollution, vermin, prevailing wind
- current use of site and former quarry use
- availability of alternative sites
- potential for landscaping
- traffic impact including: suitability of the access and local roads and whether improvements required
- surface water drainage attenuation, storage and design

WJP02: Former North Selby Mine, Deighton

- proximity to and impact on: Conservation Areas, Listed Buildings
- impacts on: Green Belt

WJP03: Southmoor Energy Centre, former Kellingley Colliery

- proximity to and impact on: Listed Building, residents
- impacts on: overhead powerline, canal
- role in use of waste materials
- availability of wharf for transport
- flood risk assessment, surface water drainage attenuation, storage and design

WJP04: Old London Road Quarry, Stutton

- proximity to and impacts on Registered Battlefield, Listed Buildings, strategic highway
- impact on elements which contribute to significance of battlefield
- impacts on: environment, landscape, agricultural land, SSSI, SINC, ancient woodland, wildlife, Green Belt (appropriateness, openness and character), residents, health, amenity, leisure & recreation, employment, road safety, users of Old London Road, non-motorised users of area, rights of way, building stability, Source Protection Zone, water table, water supplies, local breweries, flooding
- effects of: HGVs, noise, dust, disruption, vibration, smell, type of waste, vermin including birds, litter, potential for contamination, visual intrusion, cumulative impact with other site submissions
- traffic impacts including: suitability of the access and local roads and alternatives for access (e.g. old railway line or from A64 past White Quarry Farm), maintenance of access and potential for mitigation of traffic impact (passing places and road surface), potential for sustainable transport
- impact on potential for site to supply building stone
- flood risk assessment, surface water drainage attenuation, storage and design
- restoration issues: including potential for reclamation of unrestored quarry and opportunities for habitat creation

WJP05: Field to north of Duttons Farm, Upper Poppleton

- proximity to and impacts upon Conservation Area and character and setting of the historic City of York, Green Belt, tourism
- effects of HGVs, noise, visual intrusion, congestion, pollution, dirt/mud on road, runoff
- impacts on: river, wildlife
- traffic impacts including: suitability of the access and local roads and whether improvements required, potential for sustainable transport

- availability of alternative sites
- flood risk assessment, surface water drainage, attenuation and storage, potential for flood storage upon restoration

WJP06: Land adjacent to former Escrick Brickworks, Escrick

- proximity to and impact on Conservation Areas, Listed Buildings, Scheduled Monument and Registered Park and Garden
- potential for improvements to and enhancement of Trans Pennine Trail
- effects of: HGVs, congestion, landfill, distance from waste sources, lighting, noise, air pollution groundwater pollution, smell, surface runoff, visual intrusion, landscape screening, restoration, cumulative impact with other developments, lifespan of site
- impacts on: pedestrians, non-motorised and other road users, Trans Pennine Trail, environment, ancient woodland, SINC, SSSI, residents, businesses, properties, amenity
- traffic impacts including: suitability of the access and local roads and whether improvements required, potential for sustainable transport
- potential for ecological management plan
- flood risk assessment, surface water drainage attenuation, storage and design
- proximity to landfill

WJP07: Land on former Pollington airfield

- proximity to and impact on Listed Buildings
- impact on SSSI
- traffic impacts including: suitability of the access and local roads and whether improvements required, potential for sustainable transport

WJP08: Allerton Park, near Knaresborough

- proximity to and impact on Registered Park & Garden, Listed Buildings, Conservation Area
- restoration scheme
- flood risk assessment, surface water drainage attenuation, storage and design
- proximity to landfill
- traffic impacts including: suitability of the access and local roads and whether improvements required, potential for sustainable transport
- impacts on amenity, right of way

WJP09: Whitewall Quarry Materials Recycling Facility, Norton

- effects of: HGVs, noise, congestion
- traffic impact including: suitability of the access and local roads and whether improvements required, potential for sustainable transport
- proximity of Scheduled Monuments, Listed Buildings & Conservation Area, River Derwent SAC (including hydrological impacts), SSSI
- impacts on: Norton, Malton, air quality, businesses (including horse racing industry)
- lifespan of proposal and quarry
- availability of alternative facilities
- flood risk assessment, surface water drainage attenuation, storage and design

WJP10: Went Edge Quarry Recycling, near Kirk Smeaton

- proximity of and impact on Conservation Areas & Listed Building
- impact on potential for site to supply building stone
- flood risk assessment, surface water drainage attenuation, storage and design
- impact on SSSI & Green Belt

• traffic impacts including: suitability of the access and local roads and whether improvements required, potential for sustainable transport

WJP11: Harwood Whin, Rufforth

- proximity to and impact on Listed Buildings and Conservation Area
- revisions to site area
- impacts on: environment, watercourse, water quality, groundwater, character of rural area, village (Rufforth), Green Belt (including setting of a precedence), rural area, residents, amenity, quality of life, non-motorised and other road users, road safety, health, lifespan of site, landscaping
- effects of: HGVs, wind, litter, fumes, odour, landfill gas, noise, lighting, fire, visual intrusion, type of waste, pollution, congestion, site safety and management, cumulative impact with existing development
- location within airfield safeguarding zone
- availability of alternative sites
- flood risk assessment, surface water drainage attenuation, storage and design
- proximity to landfill site
- traffic impacts including: suitability of the access and local roads and whether improvements required, potential for sustainable transport
- restoration including scope for rights of way

WJP13: Halton East, near Skipton

- proximity to and impact on Conservation Areas
- flood risk assessment, surface water drainage attenuation, storage and design
- traffic impacts including: suitability of the access and local roads and whether improvements required, potential for sustainable transport

WJP15: Seamer Carr, Eastfield, Scarborough

- proximity to Scheduled Monument & impact on elements that contribute to its significance
- proximity to A64
- impacts on groundwater quality and resources, water supplies
- effects of pollution
- traffic impacts including: suitability of the access and local roads and whether improvements required, potential for sustainable transport

WJP16: Common Lane, Burn

- proximity to and impact on Trans Pennine Trail
- flood risk assessment, surface water drainage attenuation, storage and design
- traffic impacts including: suitability of the access and local roads and whether improvements required, potential for sustainable transport

WJP17: Skibeden, Near Skipton

- proximity to and impact on Listed Buildings
- flood risk assessment, surface water drainage attenuation, storage and design
- traffic impacts including: suitability of the access and local roads and whether improvements required, potential for sustainable transport

WJP18: Tancred, near Scorton

- proximity to and impact on Scheduled Monuments, Listed Buildings & Conservation Areas
- flood risk assessment, surface water drainage attenuation, storage and design

- proximity to landfill site
- traffic impacts including: suitability of the access and local roads and whether improvements required, potential for sustainable transport

WJP19: Fairfield Road, Whitby

- proximity to and impact on: Listed Buildings & Scheduled Monument
- existing facility
- flood risk assessment, surface water drainage attenuation, storage and design
- traffic impacts including: suitability of the access and local roads and whether improvements required, potential for sustainable transport

WJP21: Brotherton Quarry, Burton Salmon

- impact on potential for site to supply building stone
- proximity to and impact on: Listed Buildings, SINC sites, protected species
- flood risk assessment, surface water drainage attenuation, storage and design
- opportunities for landscaping and restoration including to nature conservation habitat
- effects of: type of waste, HGVs and site operation management, vehicle emissions
- impacts on pollution
- traffic impacts including: suitability of the access and local roads and whether improvements required, potential for sustainable transport

WJP22: Land on Former Pollington airfield

- proximity to and impact on: Listed Buildings, groundwater quality and resources, Trans
 Pennine Trail
- potential for transport by water and associated impact on congestion and emissions
- effects of HGVs
- flood risk assessment, surface water drainage attenuation, storage and design
- traffic impacts including: suitability of the access and local roads and whether improvements required

WJP23: Potgate (former piggery), North Stainley

- proximity to and impact on: RAF Leeming, AONB
- traffic impacts including: suitability of the access and local roads and whether improvements required, potential for sustainable transport
- impacts on rights of way, protected species, groundwater quality and resources, water supplies, agricultural land, livestock
- effects of noise, dust, pollution
- type of restoration

Note:

The following matters were raised in the context of individual sites but were taken into consideration in the development of policy on that particular subject:

- The supply of sand and gravel (need, resource quantity and quality, greenfield site, markets)
- The existence of alternative sources of silica sand outside AONB

- The role of quarries in the supply of building stone
- The need for future sites for landfill
- Mitigation, management & monitoring of development

The following matters were also raised in a number of instances but have not been taken into account: impact on house prices/property values because those are not material planning considerations; impact on Green Belt where a site is not within a designated Green Belt; numbers of objections

Contact us Minerals and Waste Joint Plan Team Planning Services, North Yorkshire County Council, County Hall, Northallerton, North Yorkshire, DL7 8AH

Email: mwjointplan@northyorks.gov.uk

Tel: **01609 780780**