Schedule of **Main Modifications** to the Publication Draft – Post hearing on 13.4.18 and 25 January 2019 and following consultation on Written Ministerial Statement 2018, Select Committee Report, quashing of NPPF para. 209a and Written Ministerial Statement November 2019 – Produced July 2021

Introduction

- 1. It has been accepted by the Inspector that the changes suggested in the "Addendum of Proposed Changes" (July 2017)(CD09) be treated as part of the Plan as submitted for examination, along with the Publication Draft and its Appendices (CD17-21).
- 2. The document sets out further modifications which have emerged since the addendum. The changes identified in this document include those identified in the "Schedule of Further Proposed changes to Publication Draft" (November 2017)(SD01), which were incorporated into "Suggested Main Modifications between Submission and MIQs" (February 2018)(LPA37). LPA37 also included amendments to Tables and other supporting text in the draft plan which arose from the document "Implication of any changes resulting from the North Yorkshire sub region LAA 2017 and Addendum of Proposed Changes to Publication Draft July 2017"(January 2018)(LPA06). Some further changes need to be made to those Tables and supporting text (see the Note LPA/68) and these are incorporated into this Schedule.
- 3. Also included in this Schedule are modifications identified in the Authorities responses to the MIQs and discussed at the examination hearings in Spring 2018 along with extra modifications suggested by the Inspector during the Hearings. It also includes further modifications which have arisen in relation to recent MIQs December 2018 (INS/11) and the hearings on 24th and 25th January 2019.
- 4. Two types of change/modification have been identified;
 - Additional Changes (AC) this will include corrections to text, typographical errors and any changes which will not influence the
 policies in the Plan
 - Main Modifications (MM) this will include any changes to Policy or supporting text which will have an influence on the Policy.

This document only includes the Main Modifications; the Additional Changes are included in a separate document which can be viewed on the website.

<u>Key</u>

Example: New Text
Example: Deleted Text

Example: Text in bold is Policy wording

MM	Page	Policy	Change proposed				
number	No.	Ref/Paragraph					
		Number/Refer					
		ence point					
MM01	45	Waste Key	Amend plan to reflect the additional safeguarded waste site detailed at 'Addendum of Proposed Changes to				
		Diagram	Publication Draft Plan':				
			1) Showfield Lane, Malton				
MM02	46	4.10	National <u>legislation and planning policy requires that development plans be kept under reviewed every five years</u>				
			from adoption. It is also possible that matters justifying a review may arise over a timeframe of less than five				
			years. The need for review may arise as a result of factors such as a significant change in circumstances, including				
			the availability of important new evidence, or a major change to national policy, or as a result of changing and				
			unforeseen development pressures in an area.				
MM03	46	4.11	Add additional text and trigger point under 3 rd bullet point				
			To respond to new issues arising out of any further exploration activity for shale gas in the area. <u>Around</u>				
			the time of finalisation of the Joint Plan, in November 2019, the Government imposed an effective				
			moratorium on hydraulic fracturing by introducing a presumption against the issuing of any further				
			Hydraulic Fracturing Consents, until compelling new evidence is provided which would address concerns				
			about the prediction and management of induced seismicity. A written Ministerial Statement				
			accompanying the introduction of the moratorium emphasised the Government's view that natural gas				
			remains an important source of secure and affordable energy and that shale gas has a potential role in				
			this. As the Joint Plan is intended to cover the period to 2030, the Authorities take the view that it is				
			important to maintain local policy for shale gas development, so as to ensure that local policy coverage is				
			in place should the moratorium be lifted, but it will be necessary to keep under review both the need for,				
			and scope of, these policies. At present there is substantial uncertainty over the extent and geographical				

MM04	50	M02	Change reference of "mid-term review" to "5 yearly review" and link to Table 1 Total provision for sand and gravel over the 15 year period 1 st January 2016 to 31 st December 2030 will be 36.6 million tonnes, at an equivalent annual rate of 2.44 million tonnes as indicated in Table 1 and Table 2. Additional provision shall be made, through a mid-term-5 yearly review of provision in the Plan, if necessary to maintain a landbank of at least 7 years for sand and gravel at 31 December 2030 and/or to meet additional requirements identified through updates to the Local Aggregate Assessment, based on an annual rate of provision to be determined through the review.
			distribution of any commercially recoverable gas and this factor leads to lack of clarity over the scale of development pressure the area could be facing. There is also some uncertainty over the specific development 'model' that may be followed by industry in the UK with respect to shale gas, and how this might influence the scale and nature of planning impacts that could arise. Such impacts might include those affecting a localised area only, whereas other effects, particularly those relating to greenhouse gas emissions for example, could have wider implications in terms of climate change considerations. Whilst the policies in the Joint Plan set out a comprehensive range of criteria to deal with proposals for hydrocarbon development, based on available information, and represent a precautionary approach reflecting this uncertainty, it may be practicable to develop these further in future. This could require, in due course, provision of more detailed spatial guidance on the location and scale of new development which may be acceptable, as well as updated criteria on relevant operational issues which may arise. The MPAs will therefore initiate a review of these policies where this would be justified by significant new evidence emerging on relevant matters including: a) the scale and distribution of proposals for commercial production that could come forward following further exploration and appraisal activity; b) the environmental, economic, amenity or public health impacts of hydrocarbon development (including impacts from greenhouse gas emissions and on climate change, and as a result of induced seismicity); c) the award of any further Petroleum Exploration, Production and Development Licences in the Plan area or other significant regulatory changes relevant to the development of local planning policy; d) where the capacity and capability of existing treatment facilities to deal with waste water arisings may

MM05	51	5.15	Revise paragraph:
			To ensure that an adequate supply (i.e. to maintain a landbank of at least 7 years) is available at the end of 2030, additional resources may be needed to deliver this, depending on the actual scale of demand that arises. As it is intended that the Local Aggregates Assessment will be updated regularly, and that it may be expected that the demand forecast may change over the Plan period in response to new information, it is not considered appropriate to specify, at this stage, the precise level of further provision that may be needed in order to maintain a minimum landbank of at least 7 years landbank at 31 December 2030. This is a matter which can be addressed in monitoring of the Joint Plan and via a mid-term-5 yearly review, at which time the level of additional provision which may be needed can be the subject of updated assessment, through the annual review of the Local Aggregates Assessment, with additional site allocations brought forward if necessary. A commitment to maintaining a landbank of at least 7 years is set out in Policy M04 and Policies M07 and M08 identify sites which could be brought forward to meet landbank requirements for sand and gravel in the later part of the Plan period.
MM06	51	M03	Add in additional paragraph and link Overall provision of sand and gravel will be allocated in the following proportions: • Concreting sand and gravel (Southwards distribution area): 50% • Concreting sand and gravel (Northwards distribution area): 45% • Building sand: 5% in accordance with the numerical requirements identified in Tables 1 and 2 and based on the indicative location of the Northwards and Southwards distribution areas as shown in the Minerals Key Diagram on page 44. If it is not practicable to make overall provision in accordance with this ratio, through grant of permission on allocated sites, provision for concreting sand and gravel shall be made across both areas in combination. Add additional text into Key links to other relevant policies and objectives M01, M02, M04, M07, M08, S01, S04, S05, D01, Minerals Key Diagram (page 44)
MM07	52	5.18	Revise last sentence
14114107	J2	3.10	Nevise last semence

			The division between the concreting sand and gravel northwards and southwards distribution areas is shown indicatively on the minerals key diagram (see page 44 of the Plan). Specific requirements for sand and gravel in order to maintain an adequate supply throughout the Plan period are set out in Policies M07 and M08 and Tables 1 and 2.
MM08	52	M04	A-minimum landbank of at least 7 years landbank for concreting sand and gravel will be maintained throughout the Plan period for each of the northwards and southwards distribution areas identified on the key diagram. A separate minimum 7 year landbank of at least 7 years will be maintained throughout the Plan period for building sand.
MM09	53	M05	Total provision for crushed rock over the 15 year period 1 st January 2016 to 31 st December 2030 shall be 56.3 51.75 million tonnes, in accordance with the numerical requirements identified in Table 3, at an equivalent annual rate of 3.745 million tonnes, within which specific provision for a total of 22.5 18 million tonnes at an equivalent annual rate of 1.520 million tonnes per annum shall be for Magnesian Limestone and 6.8 million tonnes at an equivalent annual rate of 0.45 million tonnes per annum shall be for Jurassic Limestone. Additional provision shall be made through a mid-term 5 yearly review of provision in the Plan, if necessary, in order to maintain a minimum at least a 10 year landbank of crushed rock, including a separate minimum 10 year landbank of at least 10 years for Magnesium Magnesian Limestone, at 31 December 2030 and/or to meet additional requirements identified through updates to the Local Aggregates Assessment, based on annual rate of provision to be determined through the review.
MM10	54 - 55	5.30	Revise the paragraph: To ensure that an adequate supply of crushed rock (i.e. a minimum 10 year landbank of at least 10 years) is available at the end of 2030, it may also be necessary to identify some additional resources towards the end of the Plan period, depending on the actual scale of demand and the extent to which any reserves are permitted as

			a result of implementing the Joint Plan. As it is intended that the Local Aggregates Assessment will be updated regularly, and that changes to the demand forecast may be expected over the Plan period, it is not considered appropriate to specify, at this stage, the level of further provision that may be needed to maintain a minimum 10 year landbank of at least 10 years at 2030. This is a matter which can be addressed in monitoring of the Joint Plan and via a mid-term 5 yearly review, at which time the level of additional provision which may be needed can be the subject of an updated assessment, and additional provision made if necessary. A commitment to maintaining a-minimum 10 year landbank of at least 10 years of crushed rock throughout the Plan period, including a separate minimum 10 year landbank of at least 10 years for Magnesium Magnesian Limestone, is set out in the following policy.
MM11	55	M06	Revise the wording of the Policy: A minimum An overall landbank of at least 10 years will be maintained for crushed rock throughout the Plan period. A separate minimum landbank of at least 10 years landbank will be identified and maintained for Magnesium Magnesian Limestone crushed rock.
			Where new reserves of crushed rock are required in order to maintain the an overall landbank above the of at least 10 years minimum period these will, as far as practical, be sourced from outside the National Park and Areas of Outstanding National Natural Beauty.
MM12	55	5.32	Revise 1 st sentence: National Planning Policy requires a landbank of crushed rock sufficient for <u>a-minimum of at least</u> 10 years based on the anticipated rate of supply
MM13	55	5.33	National policy supports the maintenance of landbanks of aggregate minerals from locations outside National Parks and AONBs, so far as practical. Crushed rock resources occur within highly protected parts of the plan area, including the National Park and in both the Howardian Hills and Nidderdale AONBs. There are no current crushed rock workings in the National Park and the release of crushed rock in the Park to maintain the landbank would not be supported by national policy, unless it is not practical to make provision outside the designated area. Both AONBs currently contribute to the supply of crushed rock and therefore the overall landbank of

			reserves. The minerals supply policies in the Joint Plan support the limited working of additional resources at these sites. However, such support is provided in order to maintain the benefits that these established sites bring to the local employment and economy rather than the contribution they may make to the landbank. It therefore follows that the release of additional reserves in the AONBs, specifically in order to maintain the landbank of at least 10 years, over the 10 year minimum period will not be supported under this policy, unless it is not practical to make provision outside the designated area.
MM14	56	M07	Revise wording of the Policy:
			Requirements for concreting sand and gravel will be met through existing permissions and the grant of permission on sites and areas identified in the Joint Plan and shown on the Policies Map for working, as shown on the Policies Map and as indicated in Table 1. Part 1) Sand and gravel (northwards distribution) site allocations:
			Part 1) Sand and graver (northwards distribution) site anocations.
			i) Allocations required in order to meet requirements during the Plan period:
			Land at Killerby (MJP21), in Hambleton and Richmondshire Districts
			ii) Allocations potentially required to contribute to maintenance of an adequate landbank at 31 December 2030. Permission will not be granted for development of these allocations prior to 2025, unless there is a shortfall in the sand and gravel landbank in the northwards distribution area or there is a shortfall in production capacity in the northwards distribution area requiring the release of additional sites for working:
			Land at Home Farm, Kirkby Fleetham (MJP33), in Hambleton District
			Land South of Catterick (MJP17), in Hambleton and Richmondshire Districts
			Additional Preferred Area on Land South of Catterick, in Hambleton and Richmondshire Districts
			Proposals for development of these sites will be required to take account of the key sensitivities and incorporate the necessary mitigation measures that are set out in Appendix 1.
			Part 2) Sand and gravel (southwards distribution) site allocations and Areas of Search:

i) Allocations required in order to meet requirements during the Plan period:

Land at Langwith Hall Farm (MJP06), in Hambleton District
Land at Pennycroft and Thorneyfields, Ripon (MJP14), in Harrogate Borough
A Preferred Area on land at Oaklands (MJP07), in Hambleton District

Proposals for development of these sites will be required to take account of the key sensitivities and incorporate the necessary mitigation measures that are set out in Appendix 1.

ii) Areas of Search for concreting sand and gravel are identified as shown on the key diagram. Areas of Search A and C for concreting sand and gravel are identified as shown on the key diagram on page 44 and are set out in Appendix 1 as Area of Search A (in Harrogate Borough with a small part in Hambleton District) and Area of Search C (in Harrogate Borough). Planning permission will be granted for development of sites within an Area of Search where necessary in order to maintain an adequate landbank at 31 December 2030 in the southwards distribution area and the need cannot be met through development of allocated sites or preferred areas. Permission will not be granted for development within these Areas of Search prior to 2025, unless there is a need for the earlier release of further reserves in order to maintain an adequate landbank or there is a shortfall in production capacity in the southwards distribution area requiring the release of additional sites for working.

<u>Proposals for development of site(s) in the Areas of Search A and C will be required to take account of the key</u> sensitivities and incorporate the necessary mitigation measures that are set out in Appendix 1.

Part 3) Permission will be granted outside allocated sites, Preferred Areas and Areas of Search where the development would contribute to maintenance of an adequate and steady supply of concreting sand and gravel that cannot be met through reserves on sites or areas identified in the Plan, and/or the development would support the maintenance of adequate production capacity or an effective geographical distribution of sources of supply in the Plan area. Proposals will also need to be consistent with the development management policies in the Plan.

Key Links to other relevant policies and objectives

			M02, M03, M04, S01, Miner	als Key Diagram (pa	ge 44)			
			Objectives 5, 6, <u>7</u>					
MM15	57	5.38	Revise 1 st sentence					
			Proposed site allocations in t	the southwards distr	ibution area contain an indi	cative 6.6 -5.8mt. This does not		
MM16	57	New para after existing 5.38	Insert new paragraph					
		CAISTING 5.50	Whilst overall provision mad	e through the Plan,	in combination with existing	permitted reserves, is expected to		
			be sufficient to maintain a st	eady and adequate	supply of concreting sand ar	nd gravel over the Plan period, it is		
						be able to deliver the expected		
						ircumstances could arise where the		
						benefits. This could include benefits		
					•	tion capacity within the Plan area		
						es of supply of concreting sand and		
				gravel (for example through reducing reliance on imports from outside the Plan area, or the meeting of specific and more localised demands, not foreseen at the time of preparation of the Plan, and where a local supply				
			source would deliver demonstrable sustainability benefits compared with reliance on established supply					
				sources). Any proposals for release of further reserves on land not allocated in the Plan, and not falling within				
						eed to be supported with evidence		
			of the claimed sustainability	benefit and demons	trate compliance with relev	ant development management		
			policies set out in Chapter 9 of the Plan.					
MM17	58	Table 1	Revise figures in Table 1:					
			Summary of concreting sand and gravel requirements and proposed					
			allocations					
				Northwards	Southwards			
				Distribution	Distribution			
			Total estimated					
			requirement over the	16.5	18.3			

l l	period 1 January 2016 to		
	31 December 2030 (million		
	connes)		
	Estimated shortfall		
	balance between	10.3	5.9
	permitted reserves at 1		
	anuary 2016 and total		
	requirement to 31		
	December 2030) (million		
t	connes)		
	Additional reserves		
	required to provide a 7	7.7	8.5
y	ear landbank at 31		
	December 2030 (million		
t	connes)		
I	Total estimated reserves		6.6 <u>5.8</u>
	available in sites proposed	11.4	Comprising:
l f	or allocation in Part 1(i) of	Comprising:	2.3mt (Langwith Hall
P	Policy M07 (million tonnes)	Killerby site MJP21)	Farm site MJP06)
			4.3 3.5 mt (Land at
			Pennycroft and
			Thorneyfields, Ripon
			site MJP14)
			Oaklands site
			Preferred Area
			MJP07 (tonnage
			estimate not
			available)
T	Total estimated reserves	6.7 <u>5.67</u>	Estimated
a	available in sites proposed	Comprising:	requirement to be
	or allocation in Part 1(ii)	3.5mt (Home Farm	provided from Areas
	of Policy M07 in order to	site MJP33)	of Search in the
C	contribute to longer term		southwards

			landbank requirements (million tonnes)	3.2 2.17mt (Land south of Catterick site allocation MJP17) and Land south of Catterick additional Preferred Area (tonnage estimate not available)	distribution area: 6-8mt depending on scale of any reserves delivered via the Oakland Preferred Area (MJP07)	
			Sites with permitted reserves of concreting sand and gravel as at 30 June 2016 (excludes dormant sites)	Scorton Quarry, Bridge Farm (Pallet Hill) Quarry, Manor House Farm Quarry	Marfield Quarry, Ripon Quarry, Ripon City Quarry, Nosterfield Quarry, Wykeham Quarry, Ings Farm	
MM18	58	5.39	Change reference of "mid-ter Additional provision, if require will be met through a mid-ter	ed in order to meet long	eview" as following: er term concreting sand	and gravel landbank requirement
MM19	59	M08	on sites allocated in t Land at Hensall Quar Land at West Heslert Land adjacent to Plas Land at Mill Balk Qua Proposals for the dev	the Joint Plan for working (MJP22), in Selby Distron Quarry (MJP30), in Resmor blockworks, Great Heck (MJP54)	g and shown on the Policict yedale District Heck (MJP44), in Selby I , in Selby District will be required to take	e account of the key sensitivities

			2) Permission will be granted outside allocated sites where the development would contribute to maintenance of an adequate and steady supply of building sand that cannot be met through reserves on sites identified in the Plan, and/or the development would support the maintenance of adequate production capacity or an effective geographical distribution of sources of supply in the Plan area. Proposals will also need to be consistent with the development management policies in the Plan. Key links to other relevant policies and objectives M02, M03, M04, S01 Objectives 5, 6, 7
MM20	59	5.41	Revise text: Evidence suggests that the scale of additional provision for building sand needed to meet requirements over the Plan period is relatively small (amounting to around 0.9 million tonnes (mt) over the period to 31 December 2030). A further 0.8mt would be required in order to provide a minimum 7 year landbank of at least 7 years at 31 December 2030. Although there is only very limited evidence available on the distribution of potentially suitable building sand resources, a range of specific locations have been put forward by industry for consideration during preparation of the Joint Plan and these have been assessed. Requirements for building sand during the Plan period can be met through the release of reserves on specific sites put forward for consideration, which contain an estimated 2.5mt of reserves and therefore would also be sufficient to maintain a 7 year-landbank of at least 7 years for of building sand at 31 December 2030. The following table summarises requirements and proposed site allocations for building sand, as well as sites with existing permitted reserves expected to be able to contribute to supply.
MM21	59	New paragraph after existing 5.41	Uhilst overall provision made through the Plan, in combination with existing permitted reserves, is expected to be sufficient to maintain a steady and adequate supply of building sand over the Plan period, it is possible that, for a range of reasons, reserves in these sites or areas may not be able to deliver the expected supply, or demand may be higher than expected. It is also recognised that circumstances could arise where the release of further reserves for working could help deliver clear sustainability benefits. This could include benefits arising through proposals which would ensure that adequate overall production capacity within the Plan area can be

			maintained, or an effective overall geographical distribution of sources of supply of building sand (for example
			through reducing reliance on imports from outside the Plan area, or the meeting of specific and more localised
			demands, not foreseen at the time of preparation of the Plan, and where a local supply source would deliver
			demonstrable sustainability benefits compared with reliance on established supply sources). Any proposals for
			release of further reserves on land not allocated in the Plan, and not falling within the scope of Policy M10
			Unallocated extensions to existing quarries, would need to be supported with evidence of the claimed
			sustainability benefit and demonstrate compliance with relevant development management policies set out in
			Chapter 9 of the Plan.
			Chapter 9 of the Flan.
MM22	60	M09	Revise wording Policy:
			Requirements for Magnesian Limestone crushed rock over the Plan period will be met through existing permissions and the grant of permission on sites allocated in the Joint Plan for working shown on the Policies
			Map, and as indicated in Table 3.
			Magnesian Limestone allocations:
			Part 1) Allocations required in order to meet requirements during the Plan period:
			Land at Jackdaw Crag South, Stutton (MJP23), in Selby District
			Land at Barnsdale Bar Quarry (MJP28), in Selby District
			Land at Went Edge Quarry, Kirk Smeaton (MJP29), in Selby District
			Part 2) Allocations required to contribute to maintaining an adequate landbank at 31 December 2030:
			Land at Gebdykes Quarry (MJP11), in Hambleton District and Harrogate Borough
			Land at Potgate Quarry (MJP10), in Harrogate Borough
			Maintenance of supply of crushed rock is also supported through the identification of allocated sites at:
			Land at Settrington Quarry (MJP08) (Jurassic Limestone), in Ryedale District
			Land at Whitewall Quarry (MJP12) (Jurassic Limestone), in Ryedale District

			Land at Darrington Quarry (MJP24) (retention of processing plant site and haul road), in Selby <u>District</u>				
			Proposals for the development of sites identified in this Policy will be required to take account of the key sensitivities and incorporate the necessary mitigation measures that are set out in Appendix 1.				
			Part 3) Permission will be granted outside allocated sites where the development would contribute to maintenance of an adequate and steady supply of Carboniferous Limestone, Magnesian Limestone and Jurassic Limestone crushed rock that cannot be met through reserves on sites identified in the Plan, and/or the development would support the maintenance of adequate production capacity or an effective geographical distribution of sources of supply in the Plan area. Proposals will also need to be consistent with the development management policies in the Plan.				
			Key links to other relevant policies and objectives M05, M06, S01 Objectives 5, 6, 7				
MM23	61	5.43	Evidence indicates that a further 8.166.9 million tonnes (mt) of reserves of Magnesian Limestone are needed in order to meet requirements over the period 1 January 2016 to 31 December 2030, based on permitted reserves at the end of 2015. Permission was granted in early 2016 for working of 0.7mt of Magnesian Limestone within an area submitted for allocation at Barnsdale Bar (North area), reducing the remaining requirement to 7.46.2mt. Sites expected to be able to contribute to supply of Magnesian Limestone during the Plan period are identified in Table 3 below. A further 1512mt of reserves would be required in order to maintain a minimum 10 year landbank of at least 10 years for Magnesian Limestone at 31 December 2030.				
MM24	61	Table 3	Revised Table 3: Summary of crushed rock requirements and allocations Rock Type Million Tonnes a) Crushed rock (total)				

<u>, </u>			
	Total estimated requirement over the Plan	<u>51.8</u>	
	period 1 January 2016 to 31 December 2030		
	at 3.45 million tonnes per annum.		
	Additional requirement to maintain 10 year	<u>34.5</u>	
	landbank at 31 December 2030		
	<u>Total</u>	<u>86.3</u>	
	Permitted reserves at 1 January 2016	91.9	
	Residual shortfall to be met through the Plan	Nil	
	Total volume of reserves in allocations via	18.2 (sites MJP08, MJP10,	
	Policy M09	MJP11, MJP12, MJP23,	
		MJP28 and MJP29).	
	b) Carboniferous Limestone		
	Total estimated requirement over the Plan	26.4	
	period 1 January 2016 to 31 December 2030		
	at 1.76 million tonnes per annum.		
	Additional requirement to maintain 10 year	17.6	
	landbank at 31 December 2030		
	<u>Total requirement</u>	44.0	
	Permitted reserves at 1 January 2016	71.5	
	Residual shortfall to be met through the Plan	Nil	
	Total volume of reserves in allocations via	Nil	
	Policy M09		
	c) Magnesian Limestone		
	Total estimated requirement over the Plan	22.5 18.0	
	period 1 January 2016 to 31 December 2030		
	(million tonnes) at 1.20 million tonnes per		
	annum.		
	Estimated shortfall (balance between	7.4	
	permitted reserves at 1 January 2016 and		

total requirement to 31 Dec	cember 2030	
(million tonnes)		
Additional reserves required		15.0 12.0
year landbank at 31 Decemb	\	
tonnes) Additional requirem	nent to maintain	
10 year landbank at 31 Dece	<u>ember 2030</u>	
<u>Total requirement</u>		30.0
Permitted reserves at 1 Jan	uary 2016	11.1
Residual shortfall to be met	through the Plan	18.9
Total estimated reserves av	ailable in sites	7.0
proposed for allocation in P	art 1 of Policy	Comprising:
M09 (million tonnes)		3.0mt (Jackdaw Crag Quarry
		(south) site MJP23)
		2.0mt (Barnsdale Bar Quarry
		site MJP28 North west area)
		2.0mt (Went Edge Quarry
		site MJP29)
Total estimated reserves av	ailable in sites	7.5
proposed for allocation in P	art 2 of Policy	Comprising:
M09 in order to contribute to	to longer term	3.8mt (Gebdykes Quarry site
landbank requirements (mil	llion tonnes)	MJP11)
		3.7mt (Potgate Quarry site
		MJP10)
<u>Total volume of reserves in </u>	allocations via	14.5 comprising: 7.0 part 1
Policy M09		(sites MJP23, MJP28 and
		<u>MJP29)</u>
		7.5 part 2 (sites MJP10 and
		MJP11)
d) Jurassic Limestone		
<u>Total estimated requirement</u>	nt over the Plan	6.8
period 1 January 2016 to 31	December 2030	
at 0.45 million tonnes per au	nnum.	

			landbank at 31 December 2030Total requirement1Permitted reserves at 1 January 20169Residual shortfall to be met through the Plan1		4.5 11.3 9.5 1.8 3.7 (MJP08 and MJP12)	
				Magnesian Limestone: Gebdykes Quarry Potgate Quarry	Jurassic Limestone: Newbridge Quarry Settrington Quarry	
			Potgate Quarry Pateley Bridge Quarry Barton Quarry Forcett Quarry Leyburn Quarry Wensley Quarry Low Grange Quarry Potgate Quarry Brotherton Quarry Newthorpe Quarry Went Edge Quarry Barnsdale Bar Quarry		Wath Quarry Whitewall Quarry Hovingham Quarry	
MM25	62	5.46	Table 3: Summary of Massites with existing perm		hed rock requirements, and pre	pposed allocations and existing
IVIIVIZO	02	3.40	During preparation of the and Jurassic Limestone) the release of further reasons and However, a small volum) were put forward for co eserves of these types of it is not considered that ne of further reserves of	onsideration ¹ . No specific requi crushed rock in order to meet identifying allocations for these Jurassic Limestone (estimated a	urces (Carboniferous Limestone irement has been identified for requirements over the period to e is a priority for the Joint Plan. at 1.8mt) could be needed to rd, only one is two are considered

¹Site MJP03 for working Carboniferous Limestone from land at Scarborough Field, Forcett, was subsequently withdrawn.

			suitable for allocation. The reserves in this-these sites (43.7mt) could help to sustain security of supply of Jurassic Limestone in this part of the Plan area. Should proposals come forward for extensions to other existing Carboniferous or Jurassic Limestone sites these will be assessed under the requirements of Policy M10 Unallocated extensions to existing quarries and, if the site is located in an AONB, Policies M01 and D04.
MM26	62	New paragraph after existing 5.46	Insert new paragraph: Whilst overall provision made through the Plan, in combination with existing permitted reserves, is expected to be sufficient to maintain a steady and adequate supply over the Plan period, it is possible that, for a range of reasons, reserves in these sites or areas may not be able to deliver the expected supply, or demand may be higher than expected. It is also recognised that circumstances could arise where the release of further reserves for working could help deliver clear sustainability benefits. This could include benefits arising through proposals which would ensure that adequate overall production capacity within the Plan area can be maintained, or an effective overall geographical distribution of sources of supply of the three main types of crushed rock worked in the area (for example through reducing reliance on imports from outside the Plan area, or the meeting of specific and more localised demands, not foreseen at the time of preparation of the Plan, and where a local supply source would deliver demonstrable sustainability benefits compared with reliance on established supply sources). Any proposals for release of further reserves on land not allocated in the Plan, and not falling within the scope of Policy M10 Unallocated extensions to existing quarries, would need to be supported with evidence
			of the claimed sustainability benefit and demonstrate compliance with relevant development management policies set out in Chapter 9 of the Plan.
MM27	67	M12	1) Proposals for the continuing extraction of silica sand at Burythorpe Quarry, including proposals for lateral extensions or deepening, will be supported in principle where necessary to maintain reserves during the period to 31 December 2030 and a minimum 10 year stock landbank for the site. 2) In order to secure an adequate supply of silica sand of at least 15 years where significant new capital is required reserves are provided through a site allocation Proposals for development of silica sand resources at Blubberhouses Quarry (MJP15)., including p Proposals to extend time to complete existing permitted development or proposals for lateral extensions or deepening, will be supported in principle subject, where relevant, to compliance with the requirements for major development in Policy D04,

			compliance with the Habitats Regulations and compliance with other relevant development management policies. Any proposals will need to demonstrate a very high standard of mitigation of any environmental impacts and high quality restoration, including protection of peat resources.
MM28	67	5.66	Revise 2 nd and 3 rd sentences: of peat. The site has been dormant since 1991 and the original permission has now expired, although prior to expiry an application (ref. NY/2011/0465/73) for an extension of time was submitted, which is currently undetermined. The national policy requirement for available reserves at the Blubberhouses site would be met in the event that the current planning application for an the extension of time is granted and the allocation of the site reflects that, for extraction at the site to occur, significant new capital investment would be required. The location of the site
MM29	68	5.67	Revise paragraph: The proximity of designated internationally important nature conservation sites also means that Appropriate Assessment under the Habitats Regulations will be needed. Where applicable to the location, any planning application for future development will need to consider appropriately the impacts on the integrity of the internationally important nature conservation designations in accordance with The Conservation of Habitats and Species Regulations 2017. This may include the need to demonstrate potential "Imperative Reasons of Overriding Public Interest" (IROPI) subject to securing compensatory measures that ensure the overall coherence of the Natura 2000 network. Any development that would be likely to have a significant effect on a European site, either alone or in combination with other plans or projects, will be subject to assessment under the Habitats Regulations at project application stage. If it cannot be ascertained that there would be no adverse effects on site integrity the project will have to be refused or pass the tests of regulations 63 and 64, in which case any necessary compensatory measures will need to be secured in accordance with regulation 68. As a result of these major constraints, the acceptability of future development at Blubberhouses Quarry can only will be fully tested if specific proposals are brought forward in a when the planning application (ref. NY/2011/0465/73) or any other relevant applications are determined.

MM30	72	5.83	Add additional sente	ence and table	to end of Para:		
			The following table i	identifies activ	e huilding stone sites in the	a loint Dlan area a	and the details of the stone
			extracted and uses.	identifies activi	e building stone sites in the	e John Flan area a	ind the details of the stone
			extraocea arra ases.				
			Site name	Type of stone	<u>Details of stone</u>	<u>Uses</u>	
			Gatherley Moor	<u>Sandstone</u>	Alston sandstone –	Building	
			<u>Permitted</u>		generally fine to	stone and	
			Until 28 th		medium grained, iron	used for flags	
			February 2020		rich which gives an	and roofing	
					orange colour tinged with grey.	<u>tiles.</u>	
			Grey Yaud	Sandstone	Lower follifoot grit –	Repair and	
			Permitted until		coarse grain buff	<u>renovation</u>	
			20 December		<u>coloured sandstone</u>	of local	
			<u>2036</u>			<u>buildings</u>	
			Carkin Moor	<u>Sandstone</u>	<u>Alston sandstone –</u>	Building	
			Permitted until		generally fine to	stone and	
			31 July 2036		medium grained, iron	used for flags	
					rich which gives an	and roofing	
					orange colour tinged	<u>tiles.</u>	
					with grey.	5 11 11	
			Melsonby	<u>Limestone</u>	<u>Underset limestone –</u>	Building	
			Permitted until 3		grey base containing	<u>stone</u>	
			December 2032		white or crystalline fossils, also known as		
					Swaledale Fossil		
					Limestone		
			Highmoor	Limestone	Lower magnesian	Quality	
			Permitted until	LITICSTOTIE	limestone – fine to	building	
			28 July 2021		coarse grained, pale	stone	
					yellow-white	330	

		1	_		
	Low Grange	<u>Limestone</u>	<u>Underset limestone –</u>	Building	
	Permitted until		grey base containing	<u>stone</u>	
	22 February 2042		white or crystalline		
			fossils, also known as		
			Swaledale Fossil		
			<u>Limestone</u>		
	Went Edge		Lower magnesian	Quality	
	Permitted until		<u>limestone – fine to</u>	building	
	September 2023		coarse grained, pale	stone	
			yellow-white		
	Brotherton	Limestone	Upper magnesian	Field walls	
	Permitted until		limestone – Fine to	and farm	
	31 December		coarse grained, pale	buildings,	
	2020		yellow-white	also used as	
				a source of	
				lime.	
	Aislaby	Sandstone	Aislaby stone – medium	Building	
	(Does not have a		to coarse grained, buff,	stone,	
	time limit, but has		yellow and brown in	freestone,	
	a resource limit		colour	ashlar, farm	
	instead)		<u> </u>	buildings,	
				walls and	
				monumental	
				sculptures	
	Lowther's Crag	Sandstone	Saltwick sandstone -	Slabs,	
	Permitted until 6	Sanustone	medium to coarse		
	December 2022		grained, buff, yellow	freestone, ashlar,	
	December 2022				
			and brown	quoins,	
				<u>walling stone</u>	
				and rubble	
				<u>fill</u>	

			Whitewall Quarry Limestone Coralline Oolite Building
			Formation stone
MM31	72	M15	Provide additional text in Policy:
			 In order to secure an adequate supply of building stone, proposals will, where consistent with other policies in the Joint Plan, be permitted for: the extension of time for completion of extraction at permitted building stone extraction sites; the lateral extension and/or deepening of workings at permitted building stone extraction sites; the re-opening of former building stone quarries; the opening of new sites for building stone extraction, including the small-scale extraction of building stone at new sites adjacent to existing historic buildings or structures where the use is specifically for their repair; the incidental production of building stone in association with the working of crushed rock; the grant of permission on sites allocated in the Joint Plan for working of building stone; development for building stone products and processing activities including at appropriate locations functionally but not physically linked to an existing quarry;
			where development is proposed in the National Park or an AONB under criteria i) to iv) above, and where the development comprises major development due to its scale and nature, proposals will need to meet the requirements for major development set out in Policy D04.
			2) Proposals for the supply of building stone should be supported by evidence to demonstrate the contribution that the stone proposed to be worked would make to the quality of the built and/or historic environment in the Plan area and/or to meeting important particular requirements for building stone outside the area, such as geological matching . The scale of the proposal should be consistent with the identified needs for the stone.
			3) For proposals Proposals for the supply of building stone from locations within the National Park or AONBs, it will need to be demonstrated that the stone is required primarily to meet requirements arising from new build or repair work within the National Park and/or AONBs, or for the repair of important designated or

			 undesignated buildings or structures which rely on the proposed source of stone as the original source of supply, or provide a directly equivalent product which can no longer be provided from the original source supply, or is required to be sold out of the National Park or AONB so as to preserve the overall economic viability of the source quarry. 4) Additional reserves to help to maintain the supply of building stone are also provided through a site allocation as shown on the Policies Map for: Land at Brows Quarry (MJP63) in Ryedale District. Proposals for development at this site will be required to take account of the key sensitivities and incorporate the necessary mitigation measures that are set out in Appendix 1. Revise 'Key links to other relevant policies and objectives' table: M10, 102, S01, D04, D08
MM32	73	5.86	Add additional sentence to end of paragraph: Building stone quarries are typically relatively small in scale but, as a result of the need to source stone of particular technical or aesthetic properties, may sometimes be proposed in sensitive locations with the potential for impacts on the environment or local communities. It is therefore important that proposals can demonstrate compliance with other relevant policies in the Joint Plan. Proposals for sustainable stone processing at a quarry or at an existing stone recycling facility including; sawing, tooling and screening would need to demonstrate compliance with the development management and other infrastructure policies in the Joint Plan.
MM33	73	5.88	Add additional text: It is nevertheless recognised that in some instances it may be appropriate for high quality building stone worked in the Plan area to serve wider markets, including in cases where stone from the Plan area has been used in important buildings and structures elsewhere or can provide a similar match to stones which are no longer available elsewhere. It is therefore important that applications for working of high quality stone such as ashlar are accompanied by supporting information on requirements for the stone, including, for example, reference to

			the Strategic Stone Study (a national study led by Historic England working with the British Geological Survey which identifies the most significant building stone resources as well as, in some cases, the original sources of stone for particular buildings or settlements). Existing quarries in designated areas are important in terms of preserving and enhancing the built character of the protected areas by providing geologically matching stone. Where it can be demonstrated that sale of stone outside the designated area is necessary to preserve the economic viability of an existing quarry which primarily supplies stone to the designated area, such sales to preserve economic viability will be supported.
MM34	74	5.90	Add additional text: There may be occasions where suitable stone resources are available immediately adjacent to the site where they will be utilised and, as this can represent a sustainable option, limited extraction specifically to serve repair needs for adjacent existing historic structures or buildings will be supported in principle. There may be sites dealing with stone products that are not at existing quarries, which are nevertheless important for the supply of stone products to the plan area. It is therefore appropriate to support their ongoing development where there is compliance with the development management and other infrastructure policies in the Joint Plan.
MM35	75	5.93	Since work started on the Joint Plan, there has been increasing public and commercial interest in issues associated with developing onshore shale gas resources. This is a highly relevant issue for the Plan area following the announcement by Government in late 2015 of new oil and gas exploration and development licences (PEDLs) in the eastern part of the area (see fig. 12), as well as the approval in 2016 of proposals for hydraulic fracturing for shale gas at an existing well site near Kirby Misperton, in Ryedale District. Nevertheless, substantial uncertainties remain about the scale and distribution of any future proposals that could come forward. Around the time of finalisation of the Joint Plan, in November 2019, the Government imposed an effective moratorium on hydraulic fracturing by introducing a presumption against the issuing of any further Hydraulic Fracturing Consents, until compelling new evidence is produced which would address concerns about prediction and management of induced seismicity. A Written Ministerial Statement of 4 November 2019, accompanying the introduction of the moratorium, emphasised the Government's view that natural gas remains an important source of secure and affordable energy and that shale gas has a potential role in this. As the Joint Plan is intended to cover the period to 2030, the Authorities take the view that it is important to maintain local policy for shale gas development, so as to ensure that policy coverage is in place should the moratorium be

explained
ere is a
<u>erial</u>
nportance o create the
a further
o the local
minerals
Ministerial
nt source of
ents of
<u> </u>
f the Plan.
ting a
raph was
of NPPF
<u>l in</u>
om shale
ving
elopment,
nced in
v el

	1		
			Further significant developments in the wider regulatory context to shale gas development took place in November 2019, with the announcement by Government of a presumption against the issuing of any further Hydraulic Fracturing Consents, until compelling new evidence is provided which would address concerns around the prediction and management of induced seismicity. Nevertheless, an Energy Update Written Statement of 4 November 2019, accompanying the introduction of the moratorium, emphasised the Government's view that natural gas remains an important source of secure and affordable energy and that shale gas has a potential role in this.
MM39	79	5.109	Revise 2 nd last sentence
			Although typically 98-99% of the liquid is water, small quantities of chemicals are often added. Operators must demonstrate to the Environment Agency that all the chemicals used in the process are non-hazardous to groundwater.
MM40		5.111	Add in additional text
			A range of issues are likely to be relevant when considering planning applications for hydrocarbon development. For example, there is the potential for landscape and visual impact, impacts from noise, vibration, external lighting, flaring and traffic, and impacts on the natural environment.
MM41	81	5.115	Add additional text:
			All drilling operations are subject to notifying the Health and Safety Executive, which will check operators' plans, assess engineering designs and reports and be responsible for checking sites to ensure they meet the requirements of the relevant legislation. The Health and Safety Executive requires that an independent well examiner reviews the design of the well before drilling begins and subsequently monitors its' construction and operation. The drilling operations are also regulated by the Oil and Gas Authority who will approve each stage of the progression of the well through their WONS system (Well Operations Notification System).
MM42	82	5.117	Add additional text
			In 2012 DECC (now DBEIS) introduced measures to control seismic risks from fracking. Operators are now required to assess the location of any relevant faults before fracking operations can take place. Operators must

			submit to DBEIS a plan of operations, starting with small test fractures before main operations and install real-
			time monitoring based on a traffic light system. Operators must stop and investigate if they detect tremors
			above the normal range. Further guidance on the regulation of hydrocarbons proposals is set out in the DECC
			publication 'Onshore Oil and Gas Exploration in the UK: regulation and best practice (England) (December 2015).
			A diagram illustrating the 'traffic light' system is provided below. Notwithstanding the introduction of this
			system, in 2018 and 2019 hydraulic fracturing of wells at the Preston New Road Site, also near Blackpool, gave
			rise to further induced seismicity, culminating in a magnitude 2.9 event in August 2019 which was widely felt,
			and reportedly caused damage to property in the area. An interim report by the Oil and Gas Authority into the
			2018 seismic activity at Preston New Road concluded that, on the basis of current evidence, it cannot evaluate
			with confidence whether a proposal to resume hydraulic fracturing in the area, or to start operations elsewhere,
			will not cause unacceptable levels of seismicity. This led to the announcement by Government in November
			2019 of the introduction of a presumption against issuing any further Hydraulic Fracturing Consents, until
			compelling new evidence is provided which addresses the concerns around the prediction and management of
			induced seismicity.
			induced seismicity.
MM43	84	M16 b) ii)	Revise text Part b) ii)
			ii) Sub-surface proposals for these forms of hydrocarbon development, including lateral drilling, underneath the designations referred to in i) above, will only be permitted where it can be demonstrated that significant harm to the designated asset will not occur. Where lateral drilling beneath a National Park or AONBs is proposed for the purposes of appraisal or production and is also this will be considered to comprise major development it and will be subject to the requirements of Policy D04.
MM44	84	M16, d) i)	Revise text of Part d):
			d) All Additional criterion applying to surface hydrocarbon development:
			i) Where proposals for surface hydrocarbon development <u>meet other locational criteria set out in this</u>
			policy but fall within a National Park or an AONB or the associated 3.5km visual sensitivity zone around
			these areas, as 3.5km buffer zone identified on the Policies map, or where located beyond this zone, are
			otherwise considered to have the potential to cause significant harm to a National Park and/or AONB,
			applications should must be supported by a detailed assessment of the potential impacts on the

			designated area(s), unless it can be demonstrated that such an assessment is not required taking into account the particular locational circumstances of the proposed site relative to the designated area/s. Where detailed assessment is required this should include an assessment of views of and from the designated area/s. This includes views of and from the associated landscapes from significant viewpoints and an assessment of the cumulative impact of development in the area. Permission will not be granted for such proposals where they would result in unacceptable harm to the special qualities of the designated area(s) or are incompatible with their statutory purposes in accordance with Policy D04.
MM45		5.121	Add text: The NPPF indicates that great weight should be given to conserving landscape and scenic beauty in National Parks and AONBs, which have the highest status of protection in relation to landscape and scenic beauty. The Infrastructure Act 2015 has introduced a ban on hydraulic fracturing activity taking place anywhere at a depth less than 1000m below the ground surface. The Government has also set out through secondary legislation to the Infrastructure Act, which came into force on 6 April 2016, that high volume hydraulic fracturing will not be supported beneath National Parks, AONBs, protected groundwater source areas and World Heritage sites, unless it would take place at a depth in excess of 1,200m below the surface. These controls do not remove the potential for lateral hydraulic fracturing at a greater depth under the National Park, AONBs or other protected areas, from surface locations beyond their boundary, or expressly prevent the possibility of surface development for the purposes of shale gas development, or development for other forms of unconventional hydrocarbons, in these areas. When considering the potential impact of a development on the special qualities of a National Park or AONB, reference to their special qualities can be found in the relevant management plan for the area. Whilst the specific qualities relevant to each protected landscape may differ from one another, they will all include qualities relating to such as landscape and views, tranquillity, remoteness, dark night skies, biodiversity and geodiversity and rare species and heritage, and it is the combination of these qualities that led to these areas being
MM46	86	5.124	designated and protected as National Parks and AONBs. As such, development which would result in significant harm to the special qualities of a National Park or AONB will generally be resisted. Revise last sentence of para. 5.124 and add new text at end (beyond change of PC66):
			An additional consideration is that the new Regulations and surface restrictions will only apply to high volume hydraulic fracturing. "associated hydraulic fracturing". The Authorities have taken into account the WMS of May 2018 and recognise this statutory definition, and have paid due regard to Planning Practice Guidance. It is

			considered that whereas the definition in the Regulations applies to high volume hydraulic fracturing as defined, whereas in terms of land use and the potential impacts on the environment, local amenity and other relevant planning matters, impacts could occur at lower levels of activity. It is not therefore considered appropriate to distinguish in the Policy between high-volume hydraulic fracturing and fracking involving lower volumes of fracture fluid. This approach is reflected in the broader definition of hydraulic fracturing contained in paragraph 5.119 f) of the Plan. The definition of hydraulic fracturing used in the Plan is related to the PPG definition in that it does not rely on a minimum volumetric threshold. Similarly, it is considered that where hydraulic fracturing is proposed for the purposes of supporting the production of conventional gas resources, there is potential for this to give rise to a generally similar range of issues and potential impacts, although it is acknowledged that fracturing for stimulation of conventional gas production would be likely to involve generally lower volumes and/or pressures. In these circumstances, whilst it is therefore appropriate that such development is subject to
			the same policy approach. However, it is not the intention of the Mineral Planning Authorities to unreasonably restrict activity typically associated with production of conventional resources, which is a well-established industry in the Plan area. Where hydraulic fracturing is proposed in association with development of conventional hydrocarbons, the authorities will consider exceptions to the more restrictive approach set out in Policy M16 part b) where it is satisfied that, based on the circumstances of the specific proposal, it would not result in unacceptable impact on the protected area and full compliance with other relevant elements of the Plan can be demonstrated. and they will therefore apply the policy accordingly and reasonably based on the specific circumstances of the proposal under consideration
MM47	86	5.125	Add text after to 1 st sentence: In view of the limited protection provided by existing and proposed legislation, as well as current uncertainty about the potential scale and geographical distribution of any commercial gas production that may be sought by industry, it is considered important that a comprehensive range of key environmental and other designations in the Plan area are afforded an appropriate degree of protection as a matter of local planning policy. The local policy needs to align with express Government policy on meeting national need and ensure that the exploration and development of shale gas and oil resources is carried out in a safe and sustainable way meeting the highest environmental standards.
MM48	87	5.126	Revise text:

			Mining operations and drilling at any depth would constitute "development" as defined in the Town and Country Planning Act 1990 ("development" means the carrying out of building, engineering, mining or other operations in, on, over or under land, or the making of any material change in the use of any buildings or other land). Where horizontal drilling beneath a National Park is proposed from a location outside the Park, a 'straddling' application to both mineral planning authorities will be required in accordance with the Town and Country Planning Act 1990, Schedule 1, paragraph 1(1)(i). Such a development, which is likely to fall under EIA regulations, involves mineral extraction from a protected landscape and may be regarded as major development in combination with the wider surface development activity associated with it which could impact on the National Park environment itself. For example, emissions to air and ground and surface water close to the National Park could in turn result in ecological impacts in such a sensitive area, where there are important interactions between ground and surface waters and the heath and moor habitats, which are designated as Special Protection Areas and Special Areas of Conservation for both their vegetation and specific bird species they support. As the sub-surface protections in the Infrastructure Act and the Onshore Hydraulic Fracturing (Protected Areas) Regulations only refer to high-volume hydraulic fracturing, it is considered that the starting point in local policy is that all applications for appraisal or production of unconventional hydrocarbons within the National Park and AONBs will be considered as major development and should be steered away from these highly protected areas. Further details on how proposals are assessed in terms of the major development test are set out in Policy D04.
MM49	88	5.128	In order to ensure that National Parks and AONBs are provided with a degree of protection commensurate with their significance to the landscape and overall quality of the environment within the Plan area, proposals for surface hydrocarbons development within the visual sensitivity zone of the National Park or AONB a 3.5km zone around a National Park or AONB should be supported by detailed information assessing the impact of the proposed development, including views into and out of on the designated area, including views into and out from the protected area. The Authorities consider that, for development outside the boundary of the designated area, such a requirement is most likely to apply within a 3.5km zone around the boundary, as defined on the Policies Map. This 3.5km zone This distance is based on typical standard planning practice relating to assessment of landscape and visual impact for EIA purposes, where it may be justified to 'screen out' consideration of a 35m tall and relatively linear structure beyond a distance of 3.5km from the receptor. Whilst it is considered that a 3.5km zone is likely to be adequate to ensure that, in the large majority of cases, the potential for significant impacts is identified and considered, there may be particular circumstances, for example as a result of the local topography, that mean that similar information will be required in respect of proposals beyond the 3.5km zone.

		1	,
			Similarly, the particular topography of the landscape surrounding the designated area in places may, within this
			3.5km zone, effectively screen the development in views from or towards the designated area and in such cases,
			as well as cases involving small scale surface hydrocarbon development such as monitoring equipment,
			additional assessment and supporting information may not be required. Prospective applicants should seek
			advice from the relevant Mineral Planning Authority on this matter at pre-application stage.
MM50	88	Add new	Add new paragraph to support Policy M16
		paragraph after	
		existing 5.130	Coal mine methane from former mine workings at Kellingley Colliery and within the Selby Coalfield is currently
			extracted in the Plan area and used to generate electricity. National planning policy encourages capture and use
			of this resource and it is appropriate to provide corresponding support in the Plan, through Policy M16 part c). It
			is likely that such development, which is small in scale, can be accommodated within surface sites associated
			with the former mine workings, or on industrial estates or employment land, and these are likely to remain the
			most appropriate locations for this form of development. However, where it is not practicable to access the
			resource from such a location then proposals in other locations will be considered in relation to the development
			management policies in Chapter 9 of the Plan.
MM51	89	M17	M17 1) iii) revise wording to read and add reference to climate change to 2) i)
			 Where produced gas needs to be transported to facilities or infrastructure not located at the point of production, including to any remote processing facility or the gas transmission system, this should be via underground pipeline where practicable, with the routing of pipelines selected to have the least practicable environmental or amenity impact. Where hydraulic fracturing is proposed, proposals, where practicable, should also be located where an adequate water supply can be made available without the need for bulk road transport of water.
			2) Cumulative impact
			i) Hydrocarbon development will be permitted in locations where it would not give rise to unacceptable cumulative impact, as a result of a combination of individual impacts from the same development and/or through combinations of impacts in conjunction with other existing, planned or unrestored hydrocarbon development. Applications for appraisal and production activities

			should specifically address the potential for cumulative impacts of development upon climate change and, where appropriate, propose such mitigation and adaptation measures as may be available and are consistent with Policy D11 and the requirements of other relevant regulators.
MM52	90	M17	Local economy Hydrocarbon development will be permitted in locations where a high standard of protection can be provided to environmental, recreational, cultural, heritage or business assets important to the local economy including, where relevant, important visitor attractions. The timing of short term development activity likely to generate high levels of noise or other disturbance, or which would give rise to high volumes of heavy vehicle movements, should be planned to avoid or, where this is not practicable minimise, impacts during local school holiday periods and take into account seasonal variations and peaks in traffic movements.
MM53	88	M17 4) i)	i) Hydrocarbon development will be permitted in locations where it would not give rise to unacceptable impact on local communities or public health. Adequate separation distances should be maintained between hydrocarbon development and residential buildings and other sensitive receptors in order to protect against unacceptable ensure a high level of protection from adverse individual and cumulative impacts on amenity and public health, from noise, light pollution, emissions to air or ground and surface water and induced seismicity, including in line with the requirements of Policy D02. Proposals for surface hydrocarbon development, particularly those involving hydraulic fracturing, within 500m of residential buildings and other sensitive receptors, are unlikely to be consistent with this requirement and will only be permitted following the particularly careful scrutiny of supporting information which robustly demonstrates how in site specific circumstances an unacceptable degree of adverse impact can be avoided. in exceptional circumstances.
MM54	90	M17	Add additional bullet point to M17 4):

			iv) Proposals should include measures appropriate and proportionate to the development to manage waste gas emissions, including the capture and use of the gas where practicable, to ensure there is not an unacceptable impact on local communities or public health and to make practical use of any waste gas available.
MM55	94	5.146	Revise text to reflect M17
			Unlike other forms of minerals development currently taking place or expected in the Plan area, some phases of hydrocarbon development, such as the drilling of a well, require 24-hour operations. Such operations have acute potential to impact on local residents communities adversely, for example due to noise and light intrusion. This potential exists over much of the area that is currently subject to PEDLs, which is rural in nature, often with relatively low background noise levels, and relatively dark night skies. It is therefore important that locations for development are selected which will ensure adequate separation distances from residential property and other sensitive receptors. This would also help to ensure adequate protection from other potential impacts, such as emissions to air or water or induced seismicity. The significance of this latter issue has increased following the announcement by Government in November 2019 of an effective moratorium on hydraulic fracturing by introducing a presumption against the issuing of any further Hydraulic Fracturing Consents, until compelling new evidence is provided which would address concerns around the prediction and management of induced seismicity. The adequacy of separation distances to properties and other receptors will need to be determined by the Mineral Planning Authority on a case by case basis, but in all cases a robust rigorous assessment of potential impacts is required and a high standard of effective mitigation provided where necessary. The Authorities consider that the potential for adverse impacts to arise will tend to increase with greater proximity to sensitive receptors and that proposals within 500m of sensitive receptors are generally likely to create higher risks of harmful impacts on amenity. Such development will generally require especially careful scrutiny of existing conditions, potential impacts and the effectiveness of proposed mitigation measures during consideration of any planning application. The Authority will accordingly expe

5.148	complex range of individual and cumulative impacts including on amenity and public health, comprising noise, vibration, lighting and light pollution and visual impact, including impacts arising from potential mitigation measures. Disturbance during the night time periods (23:00 – 7:00) has the potential for a greater degree of perceived impact. To the extent that other factors, relating to emissions to air or ground and surface water, or and other emissions, as well as the potential for some forms of hydrocarbon development to generation of induced seismic activity, are relevant, these will also be taken into account. generate disturbance during night time periods, when there is potential for a greater degree of perceived impact. For the purpose of interpreting this approach, the term 'sensitive receptor' includes comprises residential dwellings and institutions such as residential care homes, children's homes, social services homes, hospitals and non-residential institutions such as schools. Revise paragraph A further specific consideration associated with hydraulic fracturing is the possibility of induced seismicity. This has the potential to impact local amenity adversely and can be a significant concern to local communities.
5.148	measures. Disturbance during the night time periods (23:00 – 7:00) has the potential for a greater degree of perceived impact. To the extent that other factors, relating to emissions to air or ground and surface water, or and other emissions, as well as the potential for some forms of hydrocarbon development to generation of induced seismic activity, are relevant, these will also be taken into account. generate disturbance during night time periods, when there is potential for a greater degree of perceived impact. For the purpose of interpreting this approach, the term 'sensitive receptor' includes comprises residential dwellings and institutions such as residential care homes, children's homes, social services homes, hospitals and non-residential institutions such as schools. Revise paragraph A further specific consideration associated with hydraulic fracturing is the possibility of induced seismicity. This
5.148	perceived impact. To the extent that other factors, relating to emissions to air or ground and surface water, or and other emissions, as well as the potential for some forms of hydrocarbon development to generation of induced seismic activity, are relevant, these will also be taken into account. generate disturbance during night time periods, when there is potential for a greater degree of perceived impact. For the purpose of interpreting this approach, the term 'sensitive receptor' includes comprises residential dwellings and institutions such as residential care homes, children's homes, social services homes, hospitals and non-residential institutions such as schools. Revise paragraph A further specific consideration associated with hydraulic fracturing is the possibility of induced seismicity. This
5.148	and other emissions, as well as the potential for some forms of hydrocarbon development to generation of induced seismic activity, are relevant, these will also be taken into account. generate disturbance during night time periods, when there is potential for a greater degree of perceived impact. For the purpose of interpreting this approach, the term 'sensitive receptor' includes comprises residential dwellings and institutions such as residential care homes, children's homes, social services homes, hospitals and non-residential institutions such as schools. Revise paragraph A further specific consideration associated with hydraulic fracturing is the possibility of induced seismicity. This
5.148	induced seismic activity, are relevant, these will also be taken into account. generate disturbance during night time periods, when there is potential for a greater degree of perceived impact. For the purpose of interpreting this approach, the term 'sensitive receptor' includes comprises residential dwellings and institutions such as residential care homes, children's homes, social services homes, hospitals and non-residential institutions such as schools. Revise paragraph A further specific consideration associated with hydraulic fracturing is the possibility of induced seismicity. This
5.148	time periods, when there is potential for a greater degree of perceived impact. For the purpose of interpreting this approach, the term 'sensitive receptor' includes comprises residential dwellings and institutions such as residential care homes, children's homes, social services homes, hospitals and non-residential institutions such as schools. Revise paragraph A further specific consideration associated with hydraulic fracturing is the possibility of induced seismicity. This
5.148	this approach, the term 'sensitive receptor' includes comprises residential dwellings and institutions such as residential care homes, children's homes, social services homes, hospitals and non-residential institutions such as schools. Revise paragraph A further specific consideration associated with hydraulic fracturing is the possibility of induced seismicity. This
5.148	residential care homes, children's homes, social services homes, hospitals and non-residential institutions such as schools. Revise paragraph A further specific consideration associated with hydraulic fracturing is the possibility of induced seismicity. This
5.148	schools. Revise paragraph A further specific consideration associated with hydraulic fracturing is the possibility of induced seismicity. This
5.148	Revise paragraph A further specific consideration associated with hydraulic fracturing is the possibility of induced seismicity. This
5.148	A further specific consideration associated with hydraulic fracturing is the possibility of induced seismicity. This
	· · · · · · · · · · · · · · · · · · ·
	has the potential to impact local amenity adversely and can be a significant concern to local communities.
i i	
	Furthermore, the Plan area contains a wide range of historically important buildings, which may be more
	vulnerable to damage from induced seismicity than more modern structures. Although evidence suggests that
	any earth tremors that could be induced are likely to be of very low magnitude, it will be important to ensure
	that development which could give rise to induced seismicity is located in areas of suitable geology. Government
	indicated in an Energy Update Written Statement in November 2019 that the causes of seismicity are highly
	dependent on local geology and that the limitations of current scientific evidence means it is difficult to predict
	the probability and maximum magnitude of any seismic events. Proposals should therefore be supported by
	compelling evidence which demonstrates that induced seismicity can be managed and mitigated to an
	acceptable level. This should include information which demonstrates the known location of any faults, including
	any information available as a result of former underground workings in the vicinity, and an assessment of the
	potential for induced seismicity to occur as a result of the proposed development. Operators will be expected to
	apply the DBEIS traffic light system (see Fig.15) during their operations.
5.150	Add a sentence to the end of paragraph:
3.230	This should include measures to manage waste gas emissions and include the capture and use of the gas as
3.133	
3.133	energy, so as to achieve a green completion where practicable.
	5.150

			Proposals for hydrocarbon development will be permitted where it can be demonstrated, through the submission of details relating to the a waste water management plan of waste water , that adequate capacity exists and adequate arrangements can be made for the management or disposal of any returned water and Naturally Occurring Radioactive Materials arising from the development. Proposals should, where practicable and where a high standard of environmental protection can be demonstrated, provide for on-site management of these wastes through re-use, recycling or treatment. Where off-site management or disposal of waste is required, proposals should demonstrate that adequate arrangements can be made for this. Where new off-site facilities are proposed in the Plan area for the management or disposal of waste arising from hydrocarbon development, these should be located in accordance with the principles identified in Policies W10 and W11
MM59	96	M18	Additional text to M18 2) i)
			i) Following completion of the operational phase of development, or where wells are to be suspended pending further hydrocarbon development, notwithstanding the requirements and obligations under any other regulatory regimes, any wells will be decommissioned, insofar as this involves the complete removal of any associated surface development, so as to both prevent the risk of any contamination of ground and surface waters and emissions to air and ensure the proper restoration and after-care of the site;
MM60	97	5.157	Insert revised text
			This should include information about the dismantling of equipment and clearance of the site <u>surface</u> , the decommissioning of any wells to prevent the risk of contamination of ground or surface waters or any emissions to air; and how the site <u>surface</u> will be restored
			As stated above oother regulators also pay a role in ensuring that decommissioned sites would not pose a risk as a result of pollution of ground or <u>sub</u> surface waters or emissions to air.
MM61	98	New paragraph after existing 5.159	New paragraph to explain that waste water management is subject to other regulatory controls and that the LPA will work with those other bodies.
			In applying policy the Authorities will have regard to other regulatory regimes and will work effectively with other regulatory bodies as explained in paragraph 5.151.

MM62	100	M20	Add wording to M20 1) 1) Proposals for surface and underground development for the mining of deep coal will be permitted where
			all the following criteria are met:
			 i) the location, siting and design of the surface development would ensure a high standard of protection for the environment and local communities in line with the development management policies in the Joint Plan;
			ii) the proposals would enable coal to be transported in a sustainable manner;
			 iii) where located in the Green Belt, the proposals would comply with national policy on Green Belt; iv) the effects of subsidence upon land stability and important surface structures, infrastructure (including flood defences) and the natural and historic environment, will be monitored and controlled so as to prevent unacceptable impacts;
			v) that opportunities have been explored, and will be delivered where practicable, to maximise the potential for reuse of any colliery spoil generated by the development and that proposed arrangements for any necessary disposal of mining waste materials arising from the development are acceptable in line with Part 3 below;
			vi) the proposal's impact upon climate change has been considered.
MM63	101	M21	Add wording to M21 2)
			2) Other proposals for the working of shallow coal will be permitted where the following criteria are met:
			 i) Where located in the National Park or an AONB the development would be consistent with Policy D04 or, where the development would be located outside the National Park or AONB, would provide a high standard of protection to the designated area;
			ii) A high standard of protection would be provided to internationally and highly important nature conservation designations;
			iii) Where located in the Green Belt, the working, reclamation and afteruse of the site would be compatible with Green Belt objectives in line with national Policy on Green Belt;
			 iv) The site is well located in relation to the highway network and intended markets; v) The proposal's impact on climate change has been considered.

MM64	102	M22	Insert revised text
			Policy M22: Potash and Salt
			Proposals for the extraction of potash, and salt sites within the North York Moors National Park and renewed applications for the existing sites at Boulby Mine and Doves Nest Farm Woodsmith Mine beyond their current planning permissions will be assessed against the criteria for major development set out in Policy D04.
			Proposals for new surface development and infrastructure associated with the existing permitted potash and salt mine sites in the National Park, or their surface expansion, which are not considered to be major development, will be permitted provided they meet the requirements of Policy D11 and Policy I02 and that no unacceptable impact would be caused to the special qualities of the National Park, its environment or residential or visitor amenity in the context of any need for the development. Proposals for new surface development and infrastructure which are considered to represent major development will be assessed against the criteria for major development set out in Policy D04.
			Proposals for increased volume of potash extraction, the extraction of other forms of potash not included in existing permissions, or sub-surface lateral extensions to the permitted working area in locations accessible from the existing sites at Boulby Potash Mine and the Doves Nest Farm-Woodsmith Mine site as well as proposals for new sites outside of the National Park, will be permitted where it can be demonstrated that the following criteria are met:
			 i. The proposals would not result in unacceptable harm to detract from the special qualities of the National Park, taking account of any mitigation measures proposed; ii. The effects of subsidence upon land stability, coastal erosion and important surface structures, infrastructure (including flood defences) and environmental and cultural designations, can be monitored and controlled so as to prevent unacceptable impacts; iii. The proposed arrangements for disposing of mining waste materials arising from the development are acceptable; and iv. The requirements of Policy IO1 for transport and infrastructure have been fully considered.
MM65	103	5.173	Add text to the end of Para:

DANACC	114	6.26	in 2016 under the NSIP process. The "North Yorkshire Polyhalite Project" was approved by the North York Moors National Park Authority when it concluded that the potential economic benefits from the proposal represented a transformational economic opportunity at a regional and local level. At the same time it was concluded that the innovative nature of the mine design and associated landscaping would result in an acceptable reduction in the long term environmental impacts of the development. It was also recognised that there was no realistic scope for locating the development elsewhere outside the National Park. (It is important to note that the need for the mineral was not considered to represent exceptional circumstances as this form of potash did not have any established market globally, and in any case was available in significant volumes at the nearby Boulby Potash mine). Construction of the mine began formally on the 4 th May 2017. At the time of commencement of the MWJP Hearings, site preparation works at both the mine site and the Lockwood Beck intermediate tunnel site (located just outside the National Park in the Redcar & Cleveland BC area) were substantially complete and construction of the project is continuing, with first Polyhalite production currently expected to commence in the first few years following adoption of the MWJP.
MM66	114	6.26	Environment Agency data indicates that in 2014 the North Yorkshire sub-region imported a minimum of 212,000 tonnes of waste (251,000 tonnes in 2012 and 193,000 tonnes in 2013). However, the actual figure is likely to be higher due to the lack of detail on the origin of some waste arisings. In the same year In each year, from 2012-2014, the sub-region is known to have exported over 300,000 tonnes of waste. The majority of import and export movements were from or to other locations in Yorkshire and Humber or the North East. However, as indicated above, data suggests that there are significant annual variations in the scale of movements between particular areas and this limits the potential to establish a comprehensive understanding of current and likely future waste flows.
MM67	115	W02	Add additional text to W02 3) 3) Except as provided for in 2) above, where a facility is proposed specifically to manage waste arising outside the Plan area, including specialist facilities such as those accommodating hazardous waste, it will not be permitted unless it can be demonstrated that the facility would represent the nearest appropriate installation for the waste to be managed.

MM68	118	Table 6	Revise figures in	Table 6:			
			Waste Managemen t Method	Capacity 2016 (tonnes)	Capacity 2020 (tonnes)	Capacity 2025 (tonnes)	Capacity 2030 (tonnes)
			Recycling (C&I, LACW, Agricultural)	644,338 734,450	889,639 979,751	864,639 945,230	814,639 895,230
			Recycling (CD&E)	279,160 <u>315,920</u>	204,160 <u>240,920</u>	151,990 <u>177,482</u>	151,990 <u>177,482</u>
			Recycling (Specialist Material)	105,049 106,200	105,049 106,200	105,049 106,200	105,049 106,200
			Treatment Plant	198,226 272,935	184,780 381,949	177,756 374,925	177,756 <u>374,925</u>
			Composting	317,877 163,171	357,877 163,171	342,877 148,171	329,541 134,835
			Energy from Waste	0	320,000	320,000	320,000
			Landfill (C&I, LACW, Agricultural)	478,822 525,927	103,822 148,563	85,075 56,816	37,140 <u>0</u>
			Landfill (CD&E)	559,961 <u>658,444</u>	289,312 300,406	53,637 <u>131,340</u>	53,637 <u>131,340</u>
			<u>Landfill (Haz)</u>	<u>610</u>	<u>0</u>	<u>0</u>	<u>0</u>
			TOTAL	2,583,433 2,777,657	2,454,639 2,640,960	2,101,023 2,260,164	1,989,752 2,140,012
			Table 6: Total actu Yorkshire sub-region		• •	5 and 2030) oper	ating waste mana
MM69	120	Table 8	Revise figures in	Table 8:			

			Waste Management Method	Projected Capacity Gap/Surplu s 2016 (tonnes)	Projected Capacity Gap/Surplu s 2020 (tonnes)	Projected Capacity Gap/Surplu s 2025 (tonnes)	Projected Capacity Gap/Surplu s 2030 (tonnes)
			Recycling (C&I, LACW, Agricultural)	-228,319 -318,261	-442,284 -532,226	-405,451 -477,369	-342,710 -414,655
			Recycling (CD&E)	16,672 -20,088	386,458 349,698	456,283 422,315	471,418 437,450
			Treatment Plant	52,534 <u>135,378</u>	90,615 <u>90,959</u>	111,350 111,694	124,564 124,908
			Composting	-134,199 -136,992	-133,483 -136,276	-117,558 -120,351	-103,265 -106,058
			Energy from Waste	46,386	-102,961	-95,418	-89,631
			Incineration (Specialist High Temp)	13,632	13,632	13,632	13,632
			Landfill (C&I, LACW, Agricultural)	-261,451 -308,556	-64,585 -109,326	-44,356 -16,097	4,983 42,123
			Landfill (Hazardous)	7,252 6,642	23,464	24,379	25,266
			Landfill (CD&E)	-75,841 -159,364	-20,927 -32,021	179,749 102,046	185,642 107,939
			Table 8: Main project capacity gaps are pos		•		ub-region (tonne
170	121	W03	Insert relevant Dist		ational Park/Ci	ty to site and cr	oss reference t
	1		In Part 1) of the Pol	ıcy:			

			 Identification of the Allerton Park (WJP08), in Harrogate Borough, and Harewood Whin (WJP11), in the City of York, sites as strategic allocations over the Plan period for the management of LACW. Proposals to extend the time period for continued waste management operations at these sites over the Plan period and the development of other appropriate waste management infrastructure will be permitted subject, in the case of the Harewood Whin site, to compliance with relevant national and local Green Belt policy. Insert a new Part 4) of the Policy and renumber the existing Part 4) to Part 5): Provision of capacity for management of LACW is also supported through site allocations for recycling, recovery of energy, transfer and treatment of LACW, as applicable, at:
			North Selby Mine Anaerobic Digestion (WJP02), in the City of York Southmoor Energy Centre (WJP03), in Selby District Land at Halton East, near Skipton (WJP13), in Craven District Land at Seamer Carr, near Scarborough (WJP15), in Scarborough Borough Land at Skibeden, near Skipton (WJP17), in Craven District Land at Tancred, near Scorton (WJP18), in Richmondshire District Land at Fairfield Road, Whitby (WJP19), in the North York Moors National Park Former ARBRE Power Station (WJP25), in Selby District
			4) 5) Proposals for development at the allocated sites referred to in 1), and 2) and 4) above, and as shown on the Policies Map, will be required to take account of the key sensitivities and incorporate the necessary mitigation measures that are set out in Appendix 1.
MM71	124	W04	Revise text: In Part 1) iii) of the Policy:
			iii) Providing large scale capacity for recovery of energy and anaerobic digestion for C&I waste through a combination of spare capacity within the Allerton Waste Recovery Park facility and the Southmoor Energy Centre (WJP03), in Selby District, former ARBRE Power Station (WJP25), in Selby District, and North Selby

			Mine anaerobic digestion (WJP02), in the City of York, sites, which are identified in the Plan as allocated sites for these uses. The development of the WJP02 site will only be permitted where it would be consistent with the principles of including land in the York Green Belt; In Part 2) of the Policy:
			Provision of capacity for management of C&I waste is also supported through site allocations for recycling, transfer and treatment of C&I waste at:
			Land at Halton East, near Skipton (WJP13), in Craven District Hillcrest, Harmby (WJP01), in Richmondshire District Land at Tancred, near Scorton (WJP18), in Richmondshire District Land at Skibeden, near Skipton (WJP17), in Craven District Land at Allerton Park, near Knaresborough (WJP08), in Harrogate Borough Land at Seamer Carr, near Scarborough (WJP15), in Scarborough Borough Land at Common Lane, Burn (WJP16), in Selby District Land at Pollington (WJP22), in Selby District Land at Fairfield Road, Whitby (WJP19), in the North York Moors National Park Land at Harewood Whin, Rufforth (WJP11), in the City of York In Part 3) of the Policy:
			3) Proposals for development of the allocated sites referred to in 1) and 2) above, and as shown on the Policies Map, will be required to take account of the key sensitivities and incorporate the necessary mitigation measures that are set out in Appendix 1.
MM72	125	6.64	Add additional text:
			In these circumstances it is not considered appropriate to support the principle of further large-scale recovery capacity in the area where the waste proposed to be managed would arise mainly outside the Plan area, unless it can be demonstrated that the facility would represent the nearest appropriate installation for recovery of the waste, in line with relevant legislation. Any such proposals will also be expected to provide for utilisation of heat

			in accordance with Policy W01 and be consistent with the requirements of Policies W10 and W11 in order to meet needs arising within it. For the purposes of this policy it is considered appropriate to use a threshold of 75,000tpa as an indicator of large scale, in line with the threshold used to identify strategically significant facilities in the Waste Position Statement for Yorkshire and Humber ² . The following will form part of the annual monitoring associated with this Policy: implementation of committed capacity, capacity requirements and decisions on all C&I planning applications that would provide additional commercial and industrial waste (including hazardous C&I waste) capacity.
MM73	127	6.70	Revise 5 th sentence:
			However, the Waste Arisings and Capacity Assessment (2016) (updated March 2017) identifies an expected capacity gap for recycling under all scenarios considered, up to a maximum of approximately 470,000 437,000 tonnes per annum in the highest case scenario, based on available capacity for managing CD&E waste only.
MM74	127	6.73	Revise 1 st sentence:
			There is a forecast shortfall in capacity for landfill of non-hazardous CD&E waste, particularly from around 2022, as a result of the expiry of a number of time limited permissions, with a maximum annual gap of around 186,000 tonnes per annum by 2030 in the highest case scenario.
			Revise 3 rd sentence:
			If rates of recycling nearer to that modelled in the higher recycling scenario included in the waste arisings and capacity assessment are achieved, then the requirement for capacity for landfill of non-hazardous CD&E waste could be significantly less, reaching a maximum of around 96,000 18,000 tonnes per annum by 2030.
MM75	128	W05	Revise text in part 2 and 3:
			2) Provision of capacity for management of CD&E waste is also supported through site allocations for:

² Yorkshire and Humber Waste Position Statement (Feb 2016)

			i) Allocations for recycling of CD&E waste:
			Land at Potgate Quarry, North Stainley (WJP24), in Harrogate Borough
			Land at Allerton Park, near Knaresborough (WJP08), in Harrogate Borough
			Land at Darrington Quarry, Darrington (MJP27), in Selby District
			Land at Barnsdale Bar, Kirk Smeaton (MJP26), in Selby District
			Land at Went Edge Quarry, Kirk Smeaton (WJP10), in Selby District
			Land to the west of Newlands Lane, Upper Poppleton (WJP05)Land to the north of at Duttons Farm,
			Upper Poppleton (WJP05), in the City of York
			Whitewall Quarry, near Norton (MJP13), Ryedale District
			ii) Allocations for landfill of CD&E waste:
			Land at Brotherton Quarry, Burton Salmon (WJP21), in Selby District
			Land to the west of Newlands Lane, Upper Poppleton (WJP05)Land to the north of at Duttons Farm,
			Upper Poppleton (WJP05), in the City of York
			Land adjacent to former Escrick Brickworks, Escrick (WJP06), in Selby District
			3) Proposals for development of the allocated sites for recycling or landfill referred to in 2) above, and as shown on the Policies Map, will be required to take account of the key sensitivities and incorporate the necessary mitigation measures that are set out in Appendix 1.
MM76	133	W08	Add additional text:
			1) Proposals for the development of new infrastructure and increased capacity for the management of waste water and sewage sludge, not including waste water from hydrocarbon activities, will be permitted in line with requirements identified in asset management plans produced by waste water infrastructure providers active in the Plan area. Preference will be given to the expansion of existing infrastructure in appropriate locations rather than the development of new facilities. Where it is not practicable to provide required additional capacity at existing sites, support will be provided for the development of new sites for the management of waste water and sewage sludge in line with the requirements of Policies W10 and W11.
MM77	140	W11	Add additional text:

			5) Siting facilities to provide additional waste water treatment capacity, including for waste water containing Naturally Occurring Radioactive Materials and hazardous waste, at existing waste water treatment works sites as a first priority. Where this is not practicable, preference will be given to use of previously developed land or industrial and employment land. Where development of new capacity on greenfield land is necessary then preference will be given to sites located on lower quality agricultural land. Siting of facilities for management of waste water from hydrocarbons development will also be considered under the requirements of Policy M18 where relevant;
MM78	145	7.12	Add text:
			In addition to transport infrastructure, supply of minerals is supported by a range of other associated infrastructure. This includes facilities such as plant and equipment for routine processing or preparing for sale of minerals extracted at the site. In certain circumstances these ancillary routine processing activities, together with their associated plant and buildings, may constitute permitted development under the Town and Country Planning (General Permitted Development) Order 1995 (as amended). Where they do not, and a planning application is required to be submitted, this will be considered against the development management policies in Chapter 9.
MM79	146	102	3 In addition to the requirements of Part 1), within the North York Moors National Park Tthe siting of ancillary minerals infrastructure within the North York Moors National Park will only be supported where it would be located within the Boulby mine existing operational surface site or Doves Nest Farm mine surface site if developed, on other existing industrial land, or within the Whitby Business Park or is constrained to a particular location for which there is sufficient overriding justification identified on the Policies Map.
MM80	149	S01	Policy S01: Safeguardinged Surface Mineral Resources Part 1) - Surface mineral resources:
			The following surface minerals resources and associated buffer zones identified on the Policies Map will be safeguarded from other forms of surface non-mineral development to protect the resource for the future:

			 i. All crushed rock and silica sand resources with an additional 500m buffer; ii. All sand and gravel, clay and shallow coal resources with an additional 250m buffer; iii. Building stone resources and active and former building stone quarries with an additional 250m buffer. Part 2) Deep mineral resources: Potash and (including polyhalite) resources within the Boulby Mine licensed permitted area and Doves Nest Farm indicated and inferred resource area, identified on the Policies Map, will be safeguarded from other forms of surface development to protect the resource for the future. Reserves and resources of potash and polyhalite identified on the Policies Map, including a 2km buffer zone,
			will also be protected from sterilisation by other forms of underground minerals extraction, deep drilling and the underground storage of gas or carbon in order to protect the resource for the future.
MM81	152	S02	Policy S02: Developments proposed within Minerals Safeguarding Areas Safeguarded Surface Mineral Resource areas Part 1) - Surface mineral resources:
			 Within the Safeguarded Surface Minerals Resource Safeguarding Aareas shown on the Policies Map, permission for development other than minerals extraction will be granted where: It would not sterilise the mineral or prejudice future extraction; or The mineral will be extracted prior to the development (where this can be achieved without unacceptable impact on the environment or local communities), or The need for the non-mineral development can be demonstrated to outweigh the need to safeguard the mineral; or It can be demonstrated that the mineral in the location concerned is no longer of any potential value as it does not represent an economically viable and therefore exploitable resource; or The non-mineral development is of a temporary nature that does not inhibit extraction within the timescale that the mineral is likely to be needed; or It constitutes 'exempt' development (as defined in the Safeguarding Exemption Criteria list, as set out in paragraph 8.47).

Applications for development other than mineral extraction in Minerals Safeguardeding Surface Minerals Resource Aareas should include an assessment of the effect of the proposed development on the mineral resource beneath or adjacent to the site of the proposed development.

Part 2) - Deep minerals resources:

In areas identified as Underground Mineral Safeguarding Areas on the Policies Map, proposals for the following types of development should be accompanied by information about the effect of the proposed development on the potential future extraction of the safeguarded underground resource, as well as on the potential for the proposed surface development to be impacted by subsidence arising from working of the underlying minerals resource:

- Large institutional and public buildings;
- Major industrial buildings including those with sensitive processes and precision equipment vulnerable to ground movement;
- Major retail complexes;
- Non-residential high rise buildings (3 storeys plus);
- Strategic gas, oil, naphtha and petrol pipelines;
- Vulnerable parts of main highways and motorway networks (e.g. viaducts, large bridges, service stations and interchanges);
- Security sensitive structures;
- Strategic water pumping stations, waterworks, reservoirs, sewage works and pumping stations;
- Ecclesiastical property;
- Power stations; and
- Wind turbines

Permission will be granted where the assessment demonstrates that a significant risk of adverse impact on the development from mining subsidence will not arise or that the criteria in Part 1) of the Policy (other than the final criterion) are met.

Part 3) - Protecting potash and polyhalite resources from other underground minerals development:

Where proposals for deep drilling or development of underground gas resources or the underground storage of gas or carbon are located within the area safeguarded for potash, salt and polyhalite shown on the Policies

			Map, permission for development will only be granted where it can be demonstrated that the proposed development will not adversely affect the potential future extraction of the protected mineral.
MM82	153	8.22	Revise text: The purpose of safeguarding is not to protect the minerals resource in all circumstances, but to ensure that the presence and potential significance of the resource is taken into account when other proposals in a safeguarded area are under consideration, and that sterilisation of the resource only takes place where there is appropriate justification. In some cases, it may be practicable for prior extraction of the resource to take place, where this can be done without unacceptable impacts on local communities or the environment, in line with the development management policies in the Joint Plan. In other cases, the need for the sterilising development may outweigh the need to protect the resource, or it may be possible to demonstrate that the safeguarded resource is no longer justified for safeguarding. Where non-exempt development (see Safeguarding Exemptions Criteria list in para. 8.47) is proposed in a safeguarded area for surface mineral resources, or where development of the forms identified in Policy SO2 (part two) is proposed in an area safeguarded for underground resources, applicants should consider at an early stage any implications that the presence of the safeguarded resource may have for their proposals and include information in any application, via a minerals resource assessment, about
MM83	154	New S03	measures that would be implemented to avoid unnecessary sterilisation, or to demonstrate that the need for the sterilising development outweighs the need to protect the resource. POLICY S03: Safeguarded Deep Minerals Resource areas
Wilvies		New 303	Part 1) – Safeguarding potash from surface development vulnerable to subsidence: Potash (including polyhalite) resources expected to be recovered by the Woodsmith Mine over its permitted life are identified on the Policies Map for safeguarding, and will be safeguarded from the following forms of non-mineral surface developments to protect the resource for the future; Large institutional and public buildings; Major industrial buildings and other industrial buildings and infrastructure with sensitive processes and precision equipment vulnerable to ground movement; Major retail complexes; Non-residential high rise buildings (3 storeys plus); Strategic gas, oil, naphtha and petrol pipelines;

			 Vulnerable parts of main highways and motorway networks (e.g. viaducts, large bridges, service stations and interchanges); Security sensitive structures; Strategic water pumping stations, waterworks, reservoirs, sewage works and pumping stations; Ecclesiastical property; Power stations; Wind turbines; Permission for the above forms of development will be granted where it can be demonstrated that a significant risk of sterilisation of the safeguarded mineral deposits would not arise, or the need for the surface development would demonstrably outweigh the need to safeguard the mineral deposit. Part 2) – Protecting potash (including polyhalite) resources from other underground minerals development: Potash (including polyhalite) resources expected to be recovered by the Woodsmith Mine over its permitted life, identified on the Policies Map for safeguarding, will also be protected from sterilisation by other forms of underground minerals extraction, deep drilling and the underground storage of gas or carbon in order to protect the resource for the future. Where proposals for deep drilling or development of underground gas resources or the underground storage of gas or carbon are located within the area safeguarded for potash, (including polyhalite) shown on the Policies Map, permission for development will be granted where it can be demonstrated that the proposed development will not adversely affect the potential future extraction of the protected mineral, or the benefits of the proposed development would demonstrably outweigh the need to safeguard the resource.
MM84	154	8.15 – 8.19 (old para ref. moved to after new Policy S03	Policy justification for safeguarding of Potash and Polyhalite Resources (lifted from S01 and added to new Policy S03) 8.15 Underground mineral resources are not at direct risk of sterilisation through non-mineral surface development in the same way as surface resources and there is no specific requirement in national policy to safeguard them within protected areas. However, certain forms of surface development, particularly large structures or those with sensitive processes taking place in them, may be particularly vulnerable to subsidence damage.

8.16 Potash, salt and including polyhalite resources in the Plan area are considered to be of strategic significance, as the potash and polyhalite deposits are the only known potentially workable resources in the country and planning permission currently exists for their extraction. Whilst remaining resources associated with the Boulby Mine are understood to be located offshore, resources permitted for extraction through the new Woodsmith Mine, currently under construction, underlie the eastern part of the National Park. Diagram (Figure 19) shows the location of the potential sources of potash and polyhalite in relation to the Woodsmith Mine permission area, the National Park Boundary, the remainder of the Plan area and adjacent areas of East Yorkshire. The permitted life of mineral extraction at the Mine is approximately 100 years. It is therefore considered that there is particular justification to safeguard them appropriate resources for the future.

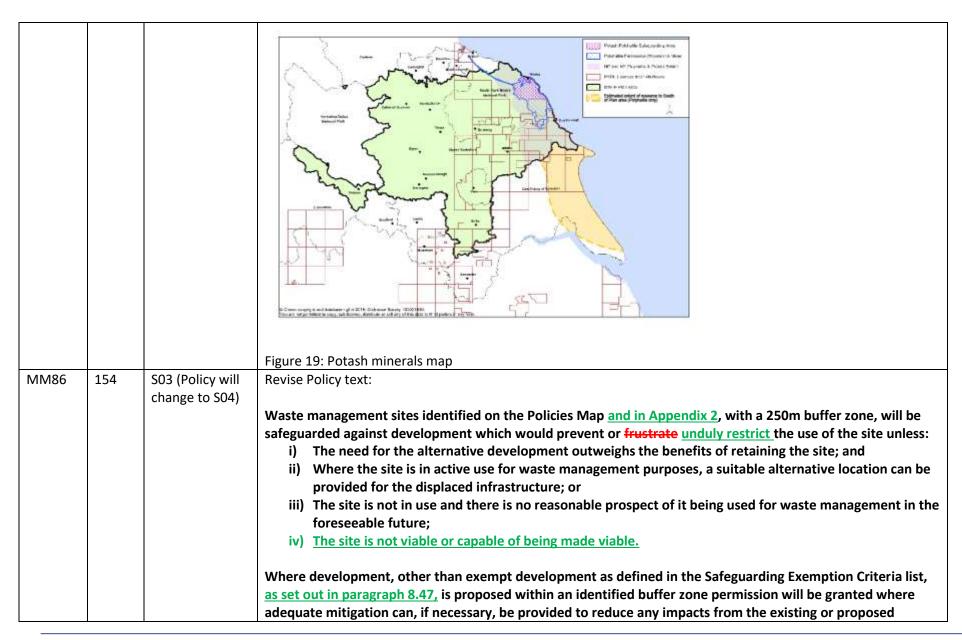
8.17 These Extensive resources cover a relatively large area of potash and polyhalite exist in the north-eastern part of the Plan area and also extend southwards beyond the Plan area boundary, into the East Riding of Yorkshire down to Kingston upon Hull, as shown in Figure 19. Available information suggests that the resource, which is already at a very substantial depth below ground level, gets significantly deeper to the south, beyond the National Park boundary, and is also extensively faulted in the Vale of Pickering area, to the extent that extraction is not expected to be technically feasible or economically viable within the current Plan period. it is not considered necessary or proportionate to safeguard the whole of the potential resource area. Furthermore, a large area of the resource within the Plan area is located beneath the North York Moors National Park, where the risk of sterilisation as a result of significant surface development is relatively low as a consequence of national and local policies restraining major development. However, notwithstanding this position, it would be is appropriate to safeguard-reserves and resources within the area licensed for extraction from Boulby Mine (the only active potash mine in the Plan area) along with those resources forming part of the York Potash project thathavebeen identified with a higher degree of confidence—an area of resource expected to be sufficient to cover the duration of the permission that has been granted. The extent of the area identified on the Policies Map for safeguarding includes those resources-forming part of the York Potash project that have been identified with a higher degree of confidence (i.e. the indicated and inferred resources) as well as adjacent areas expected to be required to sustain the Mine over its permitted life. This will help to ensure that, where certain types of surface development, sensitive to subsidence, are proposed within the licensed safeguarded area, the presence of the underground resource is taken into account. In this respect, the purpose of safeguarding underground resources is not to prevent surface development in the relevant area but to ensure that the potential implications for sterilisation of potash or polyhalite are taken into account. The Authorities acknowledge that it will be appropriate to keep under review the extent of the area necessary to provide adequate safeguarded resources

over the permitted life of the Mine and will address this through subsequent reviews of the Plan where necessary. In the meantime, the Policies Map accompanying the Plan shows the overall extent of potential potash resources within the Plan area, as well as the area currently subject to safeguarding. Prospective developers should refer to this map for information on the distribution of the overall potash resource and seek further advice from the relevant mineral planning authority if there is any doubt about how a potential development may be impacted by the potash and polyhalite safeguarding requirements included in the Plan. Types of surface development which are considered relevant for the purposes of safeguarding underground potash and polyhalite are identified in Policy SO23 (part two one). A surface safeguarding buffer zone has not been identified due to the scale of the area and the extremely low risk of sterilisation by surface development in this part of the Plan area.

8.18 Extraction of gas in proximity to underground mining operations can give rise to particular concerns including the potential for gas to migrate towards, or accumulate in, mine tunnels. This could be a particular issue where hydraulic fracturing ('fracking') techniques are involved. Similar considerations could apply where proposals are brought forward for the underground storage of gas or carbon, for example in depleted natural gas reservoirs. The presence of a hydrocarbons well could in itself lead to a direct local sterilisation of potash and polyhalite resources, and also act as a constraint to the driving of access tunnels towards target areas of more viable resources. The long term sterilising effect of such constraints may be difficult to foresee during the early stages of Mine development.

8.19 To ensure that consideration is given to protecting reserves and resources of potash, salt and including polyhalite from the potential effects of sub-surface hydrocarbons development extracting—or storing gas, safeguarding is considered appropriate.; including an underground buffer zone in addition to the area proposed to be safeguarded on the surface. A buffer zone of 2km is considered to offer a reasonable balance between protection of the resource and providing flexibility for other development to take place where appropriate, representing a horizontal distance which is readily achievable with current technology for horizontal drilling of oil and gas wells. The safeguarding area, identified on the Policies Map, is considered to provide for safeguarding of resources sufficient to cover the permitted life of the Woodsmith Mine and offers a reasonable balance between protection of the resource and providing flexibility for other development to take place where appropriate and consistent with other policies in the Plan, recognising that PEDLs are located within the southern part of the National Park. Whilst There are no current PEDLs in the area covered by the safeguarded area, a number, including some recent PEDL's awarded during the 14th onshore licensing round, overlap with the southern part of the Woodsmith Mine permission area. The effect of national policy and other policies in the Plan, particularly

	need to demonstrate, including through use of Interaction Agreements where appropriate, that measures can be implemented to ensure that the safeguarded resource is adequately protected. 8.20 Planning guidance and case law makes clear that Minerals Planning Authorities do not need to carry out their own assessments of potential impacts which are controlled by other regulatory bodies. It states that they can determine applications having considered the advice of those bodies without having to wait for the other approval processes to be concluded. The Mineral Planning Authorities will therefore carry out consultation with other appropriate regulatory bodies (such as the Environment Agency, Health and Safety Executive, Oil and Gas Authority and Mines Inspector) on planning applications which might impact on the safeguarded underground minerals resource, to ensure that the Authorities can be satisfied that sub-surface issues can and will be
	implemented to ensure that the safeguarded resource is adequately protected. 8.20 Planning guidance and case law makes clear that Minerals Planning Authorities do not need to carry out
	noted in paragraph 8.17, the Authorities acknowledge that it will be appropriate to keep under review the extent of the area necessary to provide adequate safeguarding of potash, including polyhalite, resources over the permitted life of the Mine and will address this through subsequent reviews of the Plan where necessary. This will allow further consideration to be given to safeguarding issues in the event of any further PEDL rounds, or any new information on the extent and distribution of viable potash and polyhalite resources following commencement of extraction at Woodsmith Mine which is expected to commence in the first few years following adoption of the MWJP. and buffer zone. As with other forms of safeguarding, the purpose is not to prevent other forms of development from taking place under any circumstances, but to ensure that the presence of the safeguarded resource is taken into account, and given priority where appropriate. In some circumstances



			adjacent waste uses to an acceptable level, and the benefits of the proposed use outweigh any safeguarding considerations.
MM87	155	8.29	Revise Para:
			As some waste uses are relatively low-value developments, they are at risk of being replaced by competing, higher-value land uses. Safeguarding facilities can help to guard against this. The purpose of safeguarding certain waste facilities is not to prevent other development from taking place but to ensure that the need to maintain important waste infrastructure is factored into decision-making for other forms of development. Where a site is not in use, viability issues will be relevant to considering whether there is a reasonable prospect of the site being used for waste management in the foreseeable future. This will be particularly important in the two-tier parts of the Plan area, where many development decisions are not taken by the waste planning authority.
MM88	155	Para. 8.30 (Italics: PC85 in the Addendum of Proposed Changes to Publication Draft (July 2017))	In some cases, the introduction of other forms of development in close proximity to established or allocated waste uses, can lead to conflict given the potential for impacts on local amenity due, for example, to noise, dust odour or bioaerosols. Whilst it is not possible to identify all such forms of development exhaustively, they include residential uses and also commercial and industrial uses that depend on a high quality local environment (for example within the food and health care sectors). The identification of a buffer zone around safeguarded waste facilities ensures that the potential for such impacts can be properly taken into account, whilst also recognising the importance of allowing the waste facility to continue to operate. As a range of types and scales of development could be associated with waste management activity, it is not practicable to define individual buffer zones for each facility. A 250m buffer zone reflects a balance between ensuring that the potential for significant impacts arising from some waste uses is allowed for, whilst limiting the extent to which consultation for safeguarding purposes is required. It is also consistent with the Environment Agency's restrictions on open composting of waste taking place within 250m of residential property. Where proposals for non-exempt development in these zones would not be compatible with the safeguarded use then permission will be refused unless suitable mitigation can be provided as part of the proposals for the encroaching development or there are other overriding benefits. It is acknowledged that in some cases, including at the former mine sites in the Plan area, there are other extant proposals for redevelopment which are matters for determination by the relevant local planning authority and that such proposals could overlap with land proposed for safeguarding in the Joint Plan. In these circumstances the Minerals and Waste Planning Authority will seek to work constructively with the

			relevant local planning authority and developers to ensure that a proportionate approach to implementing safeguarding of minerals and waste infrastructure requirements is taken.
MM89	155	S04 (Policy will change to S05)	Railheads, rail links and wharves identified on the Policies Map and in Appendix 2, with a 100m buffer zone, will be safeguarded against development which would prevent or frustrate unduly restrict the use of the infrastructure for minerals or waste transport purposes, unless: i) The need for the alternative development outweighs the benefits of retaining the facility; and ii) Where the minerals or waste transport infrastructure is in active use on the land, a suitable alternative location can be provided for the displaced infrastructure; or iii) The infrastructure is not in use and there is no reasonable prospect of it being used for minerals or waste transport in the foreseeable future; iv) The site is not viable or capable of being made viable. Where development, other than exempt development as defined in the Safeguarding Exemption Criteria list, as set out in paragraph 8.47, is proposed within an identified buffer zone permission will be granted where adequate mitigation can, if necessary, be provided to reduce any impacts from the existing or proposed adjacent minerals or waste infrastructure uses to an acceptable level, and the benefits of the proposed use outweigh any safeguarding considerations.
MM90	156	8.34	Revise Para: Transport of coal by barge has previously occurred in the Selby area, and some infrastructure remains but needs repair if it is to be used again. Growing interest in the potential for increased supply of marine aggregate into the Yorkshire and Humber area may increase the significance of both water and rail transport of minerals in future, adding to the justification for safeguarding wharfs and railheads ⁴² . Where a site is not in use, viability issues will be relevant to considering whether there is a reasonable prospect of the site being used for minerals or waste transport in the foreseeable future.
MM91	157	S05 (Policy will change to S06)	Revise text of Policy

			Minerals ancillary infrastructure sites identified on the Policies Map and in Appendix 2, with a 100m buffer zone, will be safeguarded against development which would prevent or frustrate unduly restrict the use of the site for minerals ancillary infrastructure purposes, unless: i) The need for the alternative development outweighs the benefits of retaining the site; and ii) Where minerals ancillary infrastructure is in active use on the land, a suitable alternative location can be provided for the displaced infrastructure; or iii) The site is not in use and there is no reasonable prospect of it being used for minerals ancillary infrastructure in the foreseeable future; iv) The site is not viable or capable of being made viable. Where development, other than exempt development as defined in the Safeguarding Exemption Criteria list, as set out in paragraph 8.47, is proposed within an identified buffer zone permission will be granted where adequate mitigation can, if necessary, be provided to reduce any impacts from the existing or proposed adjacent minerals ancillary infrastructure uses to an acceptable level, and the benefits of the proposed use outweigh and safeguarding considerations.
MM92	157	8.41	Revise Paragraph:
			To protect safeguarded facilities from encroachment by other non-compatible development which may compromise the continued use of the site minerals ancillary infrastructure, for example development which may be sensitive to disturbance from noise or dust, a buffer zone around safeguarded facilities has also been identified. A 100m buffer zone is considered to be adequate to ensure that the potential for significant impacts is taken into account for these forms of development. Where proposals for non-exempt development in these zones would not be compatible with the safeguarded use then permission will be refused unless suitable mitigation can be provided as part of the proposals for the encroaching development or there are other overriding benefits. Where a safeguarded site is not in use, viability issues will be relevant in considering whether there is a reasonable prospect of the site being used for minerals ancillary infrastructure in the foreseeable future.
MM93	161	D02	Revise Part 1) of the Policy:
			1) Proposals for minerals and waste development, including ancillary development and minerals and waste transport infrastructure, will be permitted where it can be demonstrated that there will be no

			unacceptable impacts on local amenity the amenity of local communities and residents, local businesses
			and users
MM94	161	9.13	Revise wording in paragraph
			Planning authorities are advised in national Planning Practice Guidance not to duplicate other statutory means of pollution control. Examples include the issuing of environmental permits for waste operations and crushing plant, and the control of statutory noise nuisance. The Authorities will liaise with other agencies including the Environment Agency and, where applicable, District Council Environmental Health Departments, on such matters. However, certain pollution control matters can also be relevant when determining minerals and waste planning applications, particularly where they are relevant to the use and development of land, for example, those impacting on public health. Applicants are advised to have early discussions with the Minerals and Waste Planning Authority and other relevant regulatory authorities to ensure a coordinated approach. With regard to development that is required by The Town and Country Planning (Environmental Impact Assessment) Regulations 2017 to be accompanied by an environmental statement, a developer needs to include in the statement a description of the likely significant effects of the development resulting from, inter alia, the risk to human health. In determining such applications consideration will be given, where appropriate to the case, as to whether specific monitoring measures may be required, as part of a decision granting planning permission, by means of a planning condition or planning obligation (as applicable), to monitor identified significant adverse effects on the environment arising from proposed EIA development (which may include health effects if applicable).
MM95	166	D04	Revise Policy wording: Part 1) – Major minerals and waste development
			Proposals for major development in the National Park, Howardian Hills, Nidderdale, North Pennines and Forest of Bowland Areas of Outstanding Natural Beauty will should be refused except in exceptional circumstances and where it can be demonstrated it is in the public interest. The demonstration of exceptional circumstances and public interest will require justification based on the following: a) The need for the development, which can will usually include a national need for the mineral or the waste facility and the contribution of the development to the national economy; and

			b) The impact of permitting it, or refusing, it upon the local economy which includes that of the National Park or AONB; and c) Whether, in terms of cost and scope, the development can viably and technically and viably be located elsewhere outside the designated area, or the need for it can be met in some other way; and d) Whether-The extent to which any detrimental effect on the environment, the landscape and recreational opportunities, can be moderated. to a level which does not significantly compromise the reason for the designation. Where there are exceptional circumstances and the proposal is considered to be in the public interest, every effort to avoid adverse effects will be required. Particular consideration will be given to the extent to which the proposal may affect the qualities which contributed to the designation of the landscape. Where adverse effects cannot be avoided, harm should be minimised through appropriate mitigation measures. Appropriate and practicable compensation will be required for any unavoidable effects which cannot be mitigated. Part 2) – All other developments Planning permission will be supported where proposals contribute to the achievement of, or are consistent with, the aims, policies and aspirations of the relevant Management Plan and are consistent with other relevant development management policies in the Joint Plan. Part 3) – Proposals which impact the setting of Designated Areas Proposals for development outside of the National Parks and AONBs will not usually be permitted where it would have an unacceptable harmful effect on the setting of the designated area.
MM96	167	9.25	Add additional text to paragraph 9.25 and add an additional paragraph after 9.25:
			9.25 For major development in the National Park and AONBs, the four strands of the major development test need to be addressed in order to determine whether the proposal represents an exceptional circumstance and is in the 'public interest'. One of the main considerations in this assessment, where relating to proposals for minerals extraction, should be the need for the resource itself, including at a national level, and whether there are alternative sources available to meet any national need. The potential for a specific mineral to be extracted on a national basis only from within the National Park or AONB will be a relevant consideration when assessing need. The outcome of these considerations will then, where relevant, need to be assessed in accordance with the Habitats Regulations and other relevant policies contained in this Joint Plan and the NPPF. Applicants will be

			expected to supply sufficient information to demonstrate robustly that proposals fulfil the requirements of the major development test.
			Proposals should be designed to avoid adverse impacts (including cumulative impacts) on the special qualities of the National Park, though because of the inherent nature and scale of major development it is unlikely that impacts can be moderated to a level where significant adverse effects can be completely avoided. A proposal that is likely to harm a National Park or AONB to the extent that it compromises the reason for its designation is unlikely to be regarded as being in the public interest. The North York Moors has an existing potash mine and a second mine is under construction which in terms of volume of production is stated to become the largest potash mine in the world. Other significant major developments have also been located in the National Park such as RAF Fylingdales and there is growing pressure on the southern part of the Park from the hydrocarbons industry. Cumulatively it is considered that the impact of these large scale developments of an industrial nature are starting to impact on the special qualities of the National Park, particularly in terms of far reaching open moorland views, remoteness and a sense of wildness and tranquillity which were important reasons for its designation.
MM97	169	D05	Revise Part 2) of the Policy
			Proposals for waste development in the Green Belt, including new buildings or other forms of development which would result in an adverse impact on the openness of the Green Belt or on the purposes of including land within the Green Belt, including those elements which contribute to the historic character and setting of York, that include the construction of new buildings in the Green Belt will be considered inappropriate. Substantial weight will be given to any harm to the Green Belt and inappropriate waste development in the Green Belt will only be permitted in very special circumstances, which must will need to be demonstrated by the applicant, in which the harm by reason of inappropriateness, or any other harm, is clearly outweighed by other considerations order to outweigh harm caused by inappropriateness, and any other harm.
			Proposals for other forms of waste development which would result in an adverse impact on the openness of the Green Belt or on the purposes of including land within the Green Belt, including those elements which contribute to the historic character and setting of York, will only be permitted in very special circumstances,

			which must be demonstrated by the applicant, in which the harm is clearly outweighed by other considerations. The following forms of waste development will be appropriate may be permitted in the Green Belt provided
			they preserve the openness of the Green Belt and do not conflict with the purposes of including land in the Green Belt, including those elements which contribute to the historic character and setting of York: i) open windrow composting; ii) individual farm-scale on-farm composting and anaerobic digestion; iii) recycling of construction and demolition waste in order to produce recycled aggregate where it would take place in an active quarry or minerals transport site and is linked to the life of the quarry or site; iv) short term waste sorting and recycling activity in association with, and on the same site as, other permitted demolition and construction activity; v) recycling, transfer and treatment activities at established industrial and employment sites in the Green Belt where the waste development would be consistent with the scale and nature of other activities already taking place at the site; vi) landfill of quarry voids including for the purposes of quarry reclamation and where the site would be restored to an after use compatible with the purposes of Green Belt designation; vii) small scale deposit of inert waste for agricultural improvement purposes or the improvement of derelict or degraded land; and viii) continued activities within the footprint of established waste sites in the Green Belt.
ММ98	170	9.35	Revise text In order to provide local guidance on this matter, the policy identifies a number of types of waste management activities and types of locations where waste development may be appropriate permitted, provided that openness is maintained and the development would be consistent with the purposes for which the land is included in the Green Belt.
MM99	173	D07	1) Proposals will be permitted where it can be demonstrated that, having taken into account any proposed mitigation measures , there will be no unacceptable impacts on biodiversity or geodiversity. **rectangle of the proposed mitigation measures**, there will be no unacceptable impacts on biodiversity or geodiversity. **rectangle of the proposed mitigation measures**, there will be no unacceptable impacts on biodiversity or geodiversity. **rectangle of the proposed mitigation measures**, there will be no unacceptable impacts on biodiversity or geodiversity. **rectangle of the proposed mitigation measures**, there will be no unacceptable impacts and features**, Sites of Importance for Nature** **rectangle of the proposed mitigation measures**, there will be no unacceptable impacts and features**, Sites of Importance for Nature** **rectangle of the proposed mitigation measures**, and the proposed mitigation measures

Conservation, Sites of Local Interest and Local Nature Reserves, local priority habitats, habitat networks and species, having taken into account any proposed mitigation measures. The level of protection provided to international, national and locally designated sites are outlined in parts 2) to 8) below.

- 2) A very high level of protection will be afforded to sites designated at an international level, including SPAs, SACs and RAMSAR sites. Development which would have an unacceptable impact on these sites will not be permitted.
- 3) Development, whether inside or outside of a SSSI which would is likely to have an unacceptable impact adverse effect on the notified special interest features of a SSSI or a broader impact on the national network of SSSIs will only be permitted where the benefits of the development at that location clearly outweigh the impact to the SSSI features and the broader SSSI network. or the The loss or deterioration of irreplaceable habitats including ancient woodland or aged or veteran trees, will only be permitted where both the need for, and the benefits of the development at the proposed location would clearly outweigh the impact or loss.
- 4) Where development would be located within an Impact Risk Zone defined by Natural England for a SPA, SAC, RAMSAR site or SSSI, or at any other location at which it could have an adverse impact on the SPA, SAC, RAMSAR site or SSSI, and the development is of a type identified by Natural England as one which could potentially have an adverse impact on the designated site, proposals should be accompanied by a detailed assessment of the potential impacts and include proposals for mitigation and enhancement where relevant.
- 5) Locally important sites and assets include:
 - i. <u>Sites of Importance for Nature Conservation (including candidate sites);</u>
- ii. Local Nature Reserves;
- iii. Local Geological Sites; and
- iv. <u>Habitats and species of principal importance or other sites of geological or geomorphological importance.</u>

Development will not be permitted that will result in an unacceptable impact to locally important sites and assets unless it can be demonstrated that:

			 the benefits of development clearly outweigh the nature conservation value or scientific interest of the site and its contribution to wider biodiversity objectives and connectivity; and the proposed mitigation or compensatory measures are equivalent to the value of the site/asset. 5) Through the design of schemes, including any proposed mitigation and or compensation measures, proposals should seek to contribute positively towards the delivery of agreed biodiversity and/or geodiversity objectives, including those set out in agreed local Biodiversity or Geodiversity Action Plans, or in line with agreed priorities of any relevant Local Nature Partnership, with the aim of achieving net gains for biodiversity or geodiversity and supporting the development of resilient ecological networks. 6) In exceptional circumstances, and where the development site giving rise to the requirement for offsetting is not located within a SPA, SAC, RAMSAR or SSSI, the principle of biodiversity offsetting to fully compensate for any losses will be supported on a site by site basis and as a last resort in accordance with the mitigation hierarchy. These circumstances specifically include where: i) It has been demonstrated that it is not possible to fully avoid or mitigate against adverse impacts; and iii) The provision of compensatory habitat within the site would not be feasible; and iii) The need for and/or the benefits of the development in the proposed location outweigh everride the need to protect the site; and iv) Any compensatory gains would be delivered within the minerals or waste planning authority area in which the loss occurred, unless otherwise agreed by the planning authority. Compensatory gains outside of the planning authority area will only be deemed as acceptable where it is clearly demonstrable that the approach will lead to greater biodiversity and/or geodiversity benefits th
MM100	175	9.56	Insert new text after 2 nd sentence of paragraph 9.56:
			Where development requiring offsetting is proposed, the arrangements for provision of the offsetting biodiversity gain should be set out as part of the proposals, and the location where the offsetting provision is to be made should be within the same minerals or waste planning authority area as the development giving rise to

			the need for offsetting. This is to ensure that biodiversity assets are not displaced out of the local area. Offsetting proposals may only be permitted outside of the plan area with written agreement from the planning authority, and only where sufficient evidence could be provided to demonstrate the biodiversity/geodiversity benefits of undertaking offsetting outside of the Plan area. For example, if a site was on the plan area boundary and sufficient evidence could be provided to demonstrate the biodiversity benefits of undertaking an offset outside of the Plan area. A further consideration is
MM101	187	9.97	Revise last sentence of Para: The emerging City of York Local Plan is proposing to require that new developments are meet the relevant BREEAM or Code for Sustainable Homes standards in line with the 2013 Building Regulations by having a 19% reduction in Dwelling Emission Rate and a reduced water consumption rate.
MM102	188	D11	Add additional text in final paragraph of Part 1 Proposals for substantial new minerals extraction and for the large-scale treatment, recovery or disposal of waste, as well as for hydrocarbon development, should be accompanied by a climate change assessment, as appropriate, showing how the proposals have taken into account impacts from climate change and include appropriate mitigation and adaptation measures where necessary.
MM103	190	D12	Revise 2 nd Para, 2 nd Sentence of the Policy: Development proposals will be required to demonstrate that all practicable steps will be taken to conserve and manage on-site soil resources, including soils with environmental value, in a sustainable way. Development which would disturb or damage soils of high environmental value such as Development which could lead to irreversible damage to blanket intact peat or other soil contributing to ecological connectivity or carbon storage will not be permitted.
MM104	tbc	New Policy D14 – Air Quality Policy	Addition of overarching air quality Policy Policy D14: Air Quality Proposals for mineral and waste development will be permitted provided that:

(a) there are no unacceptable impacts on the intrinsic quality of air; and,

(b) there are no unacceptable impacts on the management and protection of air quality, including any unacceptable impacts on Air Quality Management Areas.

Main responsibility for implementation of policy: NYCC, NYMNPA, CYC, Minerals and Waste industry

Key links to other relevant policies and objectives: M01, M11, M17, M20, W10, W11, I01, I02, D02, D03, D11

Objectives: 1, 5, 7, 8, 10, 11

Monitoring: Monitoring indicator 58 (see Appendix 3)

Policy Justification

The chapter in the PPG on Air Quality provides guiding principles on how planning can take account of the impact of new development on air quality. It states that 'Local Plans can affect air quality in a number of ways, including through what development is proposed and where, and the encouragement given to sustainable transport. Therefore, in plan making, it is important to take into account air quality management areas (AQMAs) and other areas where there could be specific requirements or limitations on new development because of air quality.'

Planning guidance and case law makes clear that just as environmental impacts are material considerations, so too is the existence of regulatory regimes which seek to control such impacts. There exist a number of issues which are covered by other regulatory regimes and mineral planning authorities should assume that these regimes will operate effectively. Whilst these issues may be put before mineral planning authorities, they should not need to carry out their own assessment as they can rely on the assessment of other regulatory bodies. However, before granting planning permission they will need to be satisfied that these issues can or will be adequately addressed by taking the advice from the relevant regulatory body. The Mineral Planning Authorities will therefore carry out consultation with other appropriate regulatory bodies (such as the Environment Agency, Health and Safety Executive and the Oil and Gas Authority in this context.

Where air quality is a particular issue, the Authorities will consider:

- where air pollution arises;
- measures that can be taken to ensure that developments in areas of particular concern with regards air quality do not give rise to additional unacceptable air quality impacts; and,

			the potential for cumulative impacts arising from both smaller developments as well as the effects of
			more substantial developments.
			more substantial developments.
MM105	193	New Policy D15	Add new Policy and Introductory text under the 'Section 106, Community Infrastructure Levy and Planning
		Introductory text and Policy	Performance Agreements' heading:
		wording	9.118 Development of land will, to varying degrees depending on its nature and location, impact on the
			environment, communities, amenities and physical infrastructure of the Plan area. As such the authorities will,
			where there is appropriate justification, expect development to mitigate or compensate for the extent of this
			impact through the use of planning obligations on the granting of planning permissions. Planning obligations also
			known as Section 106 agreements under the Town and Country Planning Act 1990 (as amended), are benefits
			that may be in kind or take the form of financial contributions. Section 106 agreements are legally binding
			undertakings which seek to secure that development is acceptable, by securing contributions to offset negative
			consequences of development.
			9.119 Prior to the submission of relevant applications within the Plan area, developers/applicants are
			encouraged to engage in the pre-application process to determine whether there is likely to be a requirement for
			a Section 106 agreement in respect of a particular proposal.
			Policy D15 – Planning Obligations
			Developer contributions will be sought to eliminate or mitigate the potential adverse effects of new
			development on site or on the surrounding area, and to ensure the provision of any necessary and adequate
			improvements to infrastructure to support the functioning of the development.
			The level of contributions required will be negotiated as part of a Section 106 agreement, or set out in any
			adopted Community Infrastructure Levy Charging Schedule or successor framework.
			Contributions will only be sought where they are necessary to make the development acceptable in planning
			terms and where they are fairly and reasonably related to the development in scale and kind.
			Main responsibility for implementation of policy: NYCC, NYMNPA, CYC, Minerals and Waste industry

Key links to other relevant policies and objectives: D01, D02, D03, D04, D05, D06, D07, D08, D09, D10, D11, D12

Objectives: 9, 10, 12

Monitoring: Monitoring indicator 57 (see Appendix 3)

Policy Justification

9.120 9.118 Section 106 of the Town and Country Planning Act 1990 provides a mechanism for planning obligations, in order to make development acceptable in planning terms which would otherwise not be acceptable. This can include the making of a financial contribution towards measures (which may be off-site in some circumstances) where needed to mitigate against or compensate for the impacts of the development. Such contributions should be proportionate to the scale and nature of the development and the matters which need to be dealt with. The minerals and waste planning authorities will seek such agreements where justified and where they would be in accordance with relevant legislation and guidance.

Community Infrastructure Levy and Planning Performance Agreements

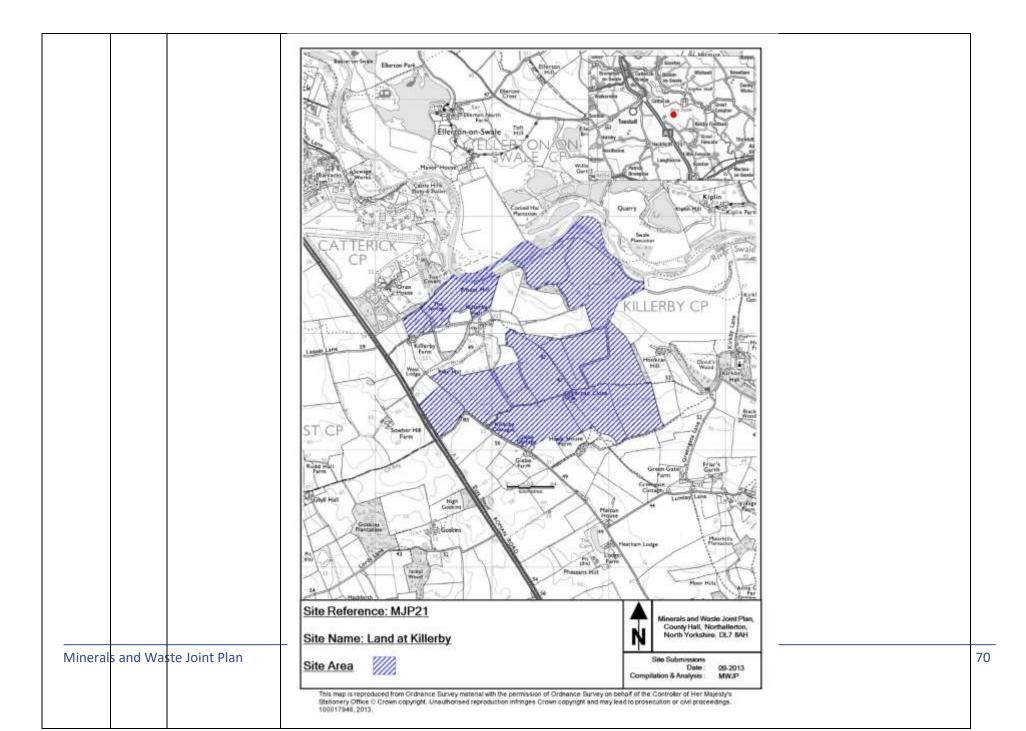
9.121 9.119 The Community Infrastructure Levy (CIL) is a planning charge, introduced by the Planning Act 2008 as a tool for local authorities in England and Wales to deliver infrastructure to support the development of their area. It came into force on 6 April 2010 through the Community Infrastructure Levy Regulations 2010. NYCC is not a CIL-charging authority. City of York Council and the North York Moors National Park Authority have not yet adopted any CIL policy. However, should CIL be introduced in either of these areas any relevant obligations relating to minerals and waste development would need to be met.

9.122 9.120 A Planning Performance Agreement (PPA) is defined as an agreement between the local planning authority (or minerals and waste planning authority in the context of this Joint Plan) and an applicant to provide a project management framework for handling a planning application. A PPA enables the planning authority and the applicant to agree timescales, actions and resources for handling a particular application. It should cover the pre-application stages but may also extend through to the post-application stage. PPAs can be particularly useful in setting out an efficient and transparent process for determining large and/or complex planning applications. They encourage joint working between the applicant and the planning authority and can also help to bring together other parties such as statutory consultees. Their form can vary in type from a detailed legal document

			through to a much simpler memoranda of understanding. Due to the scale and complexity of some minerals and waste developments, it may be appropriate for a planning application to be dealt with through a PPA.
MM106	Appen dix 1 page 11	WJP13	Insert extra bullet point at the end of the Key Sensitivities: • Structures proposed over 50m in height Insert extra bullet point at the end of the Development requirements:
			The Ministry of Defence should be consulted on any structures proposed over 50m in height in connection with this development
MM107	Appen dix 1 page1 4	WJP17	Insert extra bullet point at the end of the Key Sensitivities: • Structures proposed over 50m in height Insert extra bullet point at the end of the Development requirements:
			The Ministry of Defence should be consulted on any structures proposed over 50m in height in connection with this development
MM108	Appen dix 1 page 17	МЈР06	Insert extra bullet point at the end of the Key Sensitivities: • Structures proposed over 91.4m in height Insert extra bullet point at the end of the Development requirements:
			The Ministry of Defence should be consulted on any structures proposed over 91.4m in height in connection with this development
MM109	Appen dix 1 page 21	МЈР07	Insert extra bullet point at the end of the Key Sensitivities: • Structures proposed over 91.4m in height Insert extra bullet point at the end of the Development requirements:
			The Ministry of Defence should be consulted on any structures proposed over 91.4m in height in connection with this development and any development of open water bodies, creation of wetland habitat, refuse or landfill site within the RAF Leeming and RAF Topcliffe birdstrike safeguarding zones

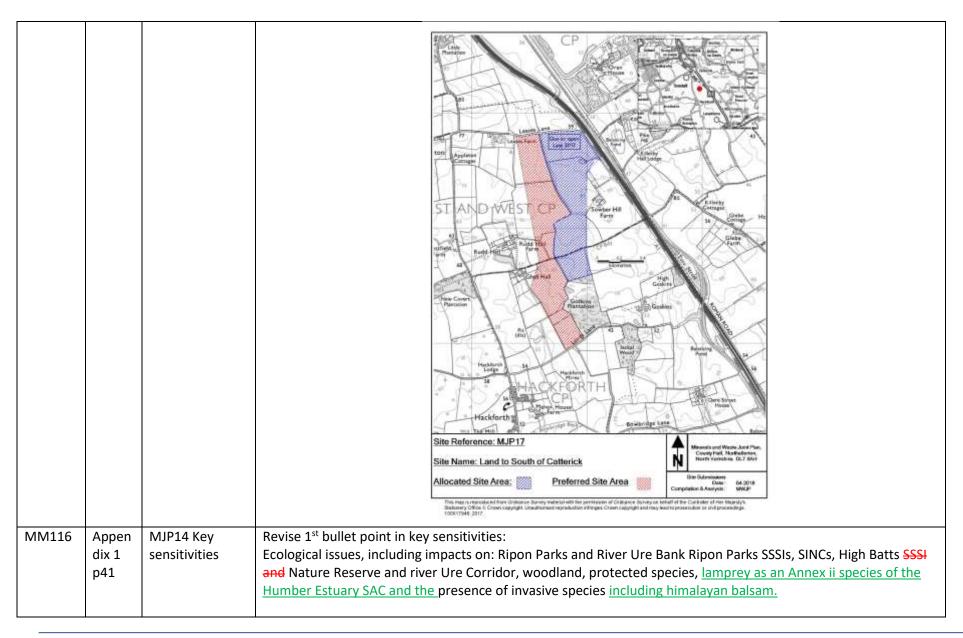
MM110	Appen	MJP33	Insert extra bullet point at the end of the Key Sensitivities:
	dix 1		Structures proposed over 91.4m in height
	page		
	25		Insert extra bullet point at the end of the Development requirements:
			The Ministry of Defence should be consulted on any structures proposed over 91.4m in height in connection with
			this development and any development of open water bodies, creation of wetland habitat, refuse or landfill site
			within the RAF Leeming birdstrike safeguarding zone
MM111	Appen	MJP11	Insert extra bullet point at the end of the Key Sensitivities:
	dix 1		Structures proposed over 15.2m in height
	page		
	29		Insert extra bullet point at the end of the Development requirements:
			The Ministry of Defence should be consulted on any structures proposed over 15.2m in height in connection with
			this development and any development of open water bodies, creation of wetland habitat, refuse or landfill site
			within the RAF Leeming birdstrike safeguarding zone
MM112	Appen dix 1	MJP21	Additional text to be added
	p33		Retain boundary as shown on plan on page 35 of Appendix 1 (CD18) and do not make revision to boundary
			that was proposed in PC102 (CD09).
			• Revise 3 rd bullet point of Key sensitivities on page 33 of Appendix 1 (CD18) as following: 'Heritage asset issues
			as identified by Historic England, including proximity to and Impact on : World War II fighter pens at
			Catterick, Castle Hills Motte & Bailey Castle, Bainesse settlement, archaeological remains, Listed Buildings
			including the potential for harm to the setting of at: Oran House, Killerby Hall, Hook Car Farmhouse, Kirkby
			Hall, Friars Garth, the stable at Kiplin Hall, Kirkby Fleetham Conservation Area, Hornby Park Registered park
			and garden and Killerby Hall unregistered park and garden 2
			Revise 3 rd bullet point of Development requirements on page 33 of Appendix 1 (CD18) as following:
			'Appropriate site design and landscaping of site to mitigate impact on: heritage assets as identified by
			Historic England, (Scheduled Monuments including: World War II fighter pens at Catterick, Castle Hills Motte
			& Bailey Castle, Bainesse settlement, archaeological remains, Listed Buildings including the potential for
			harm to the elements which contribute to the significance of the listed buildings at: Oran House, Killerby
			Hall, Hook Car Farmhouse, Kirkby Hall, Friars Garth, Kiplin Hall, Kirkby Fleetham Conservation Area, Hornby

			Park Registered park and garden and the unregistered park and gardens at Killerby Hall), local landscape features and their respective settings ' Insert extra bullet point at the end of the Key Sensitivities: Structures proposed over 91.4m in height Insert extra bullet point at the end of the Development requirements:
			The Ministry of Defence should be consulted on any structures proposed over 91.4m in height in connection with this development and any development of open water bodies, creation of wetland habitat, refuse or landfill site within the RAF Leeming birdstrike safeguarding zone
MM113	Appen dix 1 p35	MJP21	Revise site boundary from the boundary changed by PC102 of Addendum of Proposed Changes to the boundary submitted in CD18 – Appendix 1 Allocated Sites.



D 4 D 4 4 4 4	Δ	NAIDAZ Kara	Device 2rd built to sint of Verrore in the form
MM114	Appen	MJP17 Key	Revise 3 rd bullet point of Key sensitivities:
	dix 1	Sensitivities and	Heritage asset issues <u>as identified by Historic England</u> , including proximity to and impact on: Scheduled
	p37	Development	Monuments including Bainesse settlement, WWII fighter pens and round barrow, archaeological remains,
		requirements	Listed Buildings including the potential for harm to the settings of both Rudd Hall and Ghyll Hall, Registered
			and unregistered park and gardens, including Hornby Castle Park
			Revise 3 rd bullet point of Development requirements:
			Appropriate site design and landscaping of site to mitigate impact on: heritage assets as identified by Historic
			England, (Scheduled Monuments including: Bainesse settlement, WWII fighter pens and round barrow,
			archaeological remains, Listed Buildings including the potential for harm to the elements which contribute to
			the significance of the listed buildings at both Rudd Hall and Ghyll Hall, Registered and unregistered park and
			gardens including Hornby Castle Park), Hackforth and East Appleton villages, landscape features and their
			respective settings and users of the A1. Part of the MWP17 site has been identified as a preferred area rather
			than a site allocation to reflect the importance of the historic environment constraints in the western part of
			the combined area in particular. It is unlikely that development of the whole of the land identified as a
			preferred area will be acceptable but some development, as part of an integrated scheme of working and
			restoration within the combined site allocation/preferred area, may be acceptable subject to detailed testing
			of impacts on historic assets and their settings via a planning application.
			Insert extra bullet point at the end of the Key Sensitivities:
			Structures proposed over 91.4m in height
			Insert extra bullet point at the end of the Development requirements:
			The Ministry of Defence should be consulted on any structures proposed over 91.4m in height in connection
			with this development and any development of open water bodies, creation of wetland habitat, refuse or
			landfill site within the RAF Leeming birdstrike safeguarding zone
			Amend 1 st paragraph of Reasons for allocating site:

			in this location. No major issues have been raised by statutory consultees in respect of local amenity, landscape, biodiversity, historic and water environments which indicate any significant conflict with other relevant policies in the Plan.
MM115	Appen dix 1 p39	MJP17	Revise site boundary from the boundary changed by PC104 of Addendum of Proposed Changes to show additional preferred area in consultation with Industry in Examination Library as LPA/75.



			Revise 5 th bullet point: Water issues, including: hydrology, dewatering, flood risk (zones 2 and 3), surface water drainage, and potential for flood storage and water quality & geomorphology issues important to the features of the SSSI. Insert extra bullet point at the end of the Key Sensitivities: • Structures proposed over 91.4m in height Revise 1 st bullet point Development management requirements criteria: Mitigation of ecological issues, in particular with regard to avoiding impacts on the Ripon Parks and River Ure Bank Ripon Parks SSSIs and the River Ure to demonstrate that minerals extraction at this site will not destroy or damage the interest features for which the High Batts Nature Reserve, Ripon Parks and River Ure Bank Ripon Parks SSSIs are designated. This includes designing the development (including any bunds and discharge outfalls) to protect the SSSI ecological features from the impact of hall roads and the impacts of flood events and potential erosion by the river that might lead to river encroachment into the quarry and SSSI (to include a buffer zone between the north western part of the development and the River Ure), or alterations to the stability of the hydrology associated with the SSSI and to protect lamprey as an Annex ii species of the Humber Estuary SAC; and, in respect of protected species, including measures to address and control invasive species Revise last bullet point: An appropriate restoration using opportunities for habitat creation, but which is also appropriate to location within a birdstrike safeguarding zone and which includes long term management arrangements to ensure the protection and enhancement of the SSSI. Insert extra bullet point at the end of the Development requirements: • The Ministry of Defence should be consulted on any structures proposed over 91.4m in height in connection with this development and any development of open water bodies, creation of wetland habitat, refuse or landfill site within the RAF Leeming and RAF Topcliffe birdstrike safegu
MM117 A	ppen ix 1	MJP10	Insert extra bullet point at the end of the Key Sensitivities: Structures proposed over 91.4m in height or over 47.5m in height

	page 45		Insert extra bullet point at the end of the Development requirements:				
			The Ministry of Defence should be consulted in respect of RAF Leeming on any structures proposed over 91.4m				
			in height at this development; in respect of RAF Topcliffe on any structures proposed over 47.5m in height and				
			any development of open water bodies, creation of wetland habitat, refuse or landfill site within the RAF				
			Leeming birdstrike safeguardi	· · · · · · · · · · · · · · · · · · ·			
MM118	Appen	MJP15			dix 1 (CD18) between MJP10		
	dix 1 after		Insert MJP15 into Harrogate Borough section of Allocated sites in Appendix 1 (CD18) between MJP10 text on page 4. And beginning of WJP08 text on page 51				
	page 47		BLUBBERHOUSES QUARRY, WEST OF HARROGATE				
			Site reference MJP15				
			Nature of Planning Proposal				
			Extension of time to allow continuation of extraction of silica sand from				
			existing site				
			Location of Land	Blubberhouses Quarry			
				Kex Gill Moor			
				Blubberhouses			
				<u>Harrogate</u>			
			(Grid Reference)	<u>(414582 456437)</u>			
			District	<u>Harrogate</u>			
			Mineral and Waste Planning Authority	North Yorkshire County Council			
			Submitted by	Hanson UK			
			Landowner	Landowners support submission			

Current Use	Mothballed quarry (including areas partly
	excavated and areas of moorland)
Minerals Estima	ated 4,050,000
Reserve (tonnes	
Minerals Annua	250,000
Output (tonnes)	
Waste Annual 7	onnage None proposed
import	
Recycled Mater	ials Not applicable
Annual output (<u>'tonnes)</u>
Size of Site (hea	
	extraction
Estimated date	of Within next 5 – 10 years
commencemen	<u>t</u>
Proposed Life of	of Site 25 years
Proposed Acce	
	onto Kex Gill Road (U2478 unclassified
	road) approximately 155m from junction
	with A59, with the use of the existing
	conveyor tunnel under Kex Gill Road to
	the area north-west of Kex Gill Road.
	Note: the development involves the
	Note: the development involves the proposed movement of Kex Gill Road as
	the quarrying progresses to enable extraction (application details
	NY/2011/0465/73)
	141/2011/0400/10]

Light vehicles (two-way daily movements)	80 (application details NY/2011/0465/73)	
HGVs (two-way daily movements)	80 (Application details NY/2011/0465/73)	
Possible site restoration and aftercare (if applicable)	Moorland and wet bog	
Other information (if applicable)	Existing quarry that is subject to an application (NY/2011/0465/73) to extend the period of time for working the site until 2036. That application is awaiting	
Key Sensitivities identifi	determination.	
Ecological issues inclu Yorkshire Wildlife Trus Moors SPA and SAC a	ding as identified by the RSPB and the st, including impacts on: North Pennine areas, protected species, potential habitats and in combination effects	
 Heritage asset issues proximity to and impact archaeological remain 	as identified by Historic England, including et on: Listed Buildings at Redshaw Hall,	
the Nidderdale AONB, Park	intrusion issues, including: location within proximity to the Yorkshire Dales National g: hydrology, flood risk (Zone 1) and surface	
water drainage	ay and PROW access land within and	
Traffic impact, including	g: access and potential road diversions posed quarry and with the realignment of area	

• Amenity issues, including: noise, dust

<u>Development requirements identified through Site Assessment and Consultation processes</u>

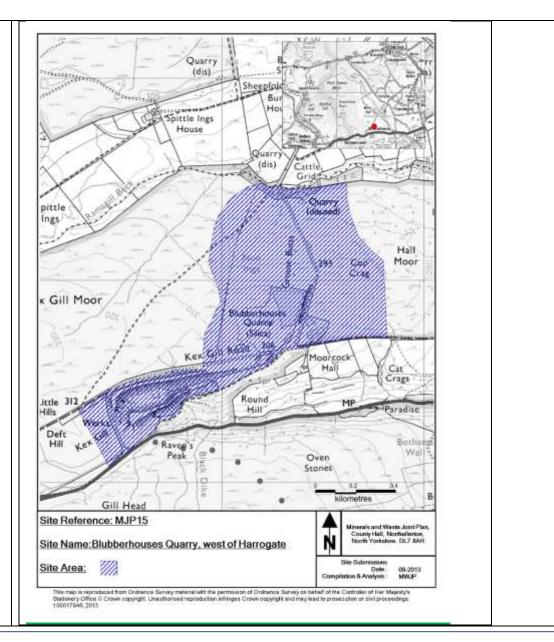
- An Appropriate Assessment under the Habitats Regulations and mitigation of ecological issues including as identified by the RSPB and Yorkshire Wildlife Trust, in particular with regard to avoiding impacts on the North Pennine Moors SPA and SAC areas and protected species
- Mitigation to minimise the irreversible loss of high quality soil resources (peat)
- An archaeological field evaluation and suitable mitigation strategy
- A suitable landscape assessment and appropriate site design and landscaping of site to mitigate potential impacts on heritage assets as identified by Historic England (Redshaw Hall, archaeological remains), the Nidderdale AONB, the Yorkshire Dales National Park and local landscape features and their respective settings and users of the A59 and rights of way in area
- A hydrological assessment
- A suitable flood risk assessment, which to be satisfactory will need to include any necessary mitigation such as attenuation and SuDS as appropriate
- An appropriate transport assessment to ensure suitable arrangements for access and local roads, including an appropriate traffic management plan
- Suitable arrangements for public rights of way (diversion or retention, and associated mitigation as appropriate)
- Appropriate arrangements for assessment, control of and mitigation of effects such as noise and dust
- Appropriate restoration scheme using opportunities for habitat creation.

 And any other mitigation measures referenced in the Information to Inform Appropriate Assessment – Blubberhouses Quarry prepared for the Minerals and Waste Joint Plan July 2021

Reasons for allocating site:

The site could contribute over the Plan period to the supply of silica sand suitable for glass manufacture, which is a nationally scarce resource (Policy M12). No major issues have been raised by statutory consultees in respect of local amenity, landscape, biodiversity, historic and water environment which indicate any significant conflict with other relevant policies in the Plan. Although there are development requirements which have been identified through the Site Assessment process, such as Appropriate Assessment, which would need to form part of the development proposals for any subsequent planning application, no overriding constraints have been identified at this stage through the site assessment process to indicate that the site could not be developed and operated in an appropriate manner.

Therefore this is an allocated site.



MM119	Appen	WJP08	Insert extra bullet point	at the end of the Key Sensitivities:		
	dix 1		 Structures proposed 	d over 91.4m in height		
	page					
	49		Insert extra bullet point	at the end of the Development requirements:		
			-	should be consulted on any structures proposed over 91.4m in height in connecti		
			•	ny development of open water bodies, creation of wetland habitat, refuse or land	fill site	
				n Ouse birdstrike safeguarding zone		
MM120	Appen	WJP24	· ·	at the end of the Key Sensitivities:		
	dix 1		Structures proposed	d over 91.4m in height or over 47.5m in height		
	page 53		Insert extra bullet point at the end of the Development requirements:			
			The Ministry of Defence	should be consulted in respect of RAF Leeming on any structures proposed over	91.4m	
			in height at this develop	ment and in respect of RAF Topcliffe on any structures proposed over 47.5m in he	eight	
MM121	Appen dix 1 after p57	WJP01	HILLCREST, HARN	nondshire District section of Allocated sites in Appendix 1 before WJP18 text on pa	.SC 01.	
			Site reference	WJP01		
			Nature of Submitted	d Proposal		
				on (including recycling) for commercial and ding construction and demolition waste		
			Location of Land	Hillcrest Harmby Main Road Harmby DL8 5PE		
			(Grid Reference)	(412700 489800)		

District	Richmondshire	
Waste Planning Authority	North Yorkshire County Council	
Submitted by	R and I Heugh	
Landowner	Landowner supports submission	
Current Use	Scrap Yard including end of life vehicle dismantling	
Minerals Estimated Reserve (tonnes)	Not applicable	
Minerals Annual Output (tonnes)	Not applicable	
Waste Annual Tonnage import	10,000 – 15,000	
Recycled Materials Annual output (tonnes)	10,000 – 15,000	
Size of Site (hectares)	0.64	
Estimated date of commencement	2017	-
Proposed Life of Site	Permanent	

Light vehicle (two-way da movements)	approximately 205m east of the junction with the C42 road to Spennithorne 1 – 2 (estimate agreed with submitter)
HGVs (two-way da movements)	Up to 10 (submitter information)
Possible site restoration a aftercare (if applicable)	and proposed the providence of
Other inform (if applicable	
Key Sensitiv	and an office facility near the site entrance ities identified by Site Assessment
 Ecologica protected of the site Landscap village, the features 	I issues, including impacts on: Harmby Beck, species and TPO trees along the southern boundary e and visual intrusion issues, including: Harmby e approach along the A684 and local landscape
	ues, including: hydrology, flood risk (Zone 1) and ater drainage

- Traffic impact, including: access and HGV use of local roads
- Amenity issues, including: noise, dust, effects on users of rights of way to west and south of site, quality of life

Development requirements identified through Site Assessment and Consultation processes

- Mitigation of ecological issues, in particular with regard to avoiding impacts on the TPO trees by the site, Harmby Beck and protected species
- Design of development to be of a scale commensurate with the physical constraints of the site and its location adjacent to an important access route into the Yorkshire Dales National Park with landscaping of site to mitigate impact on Harmby village, users of rights of way and users of the A684 and local landscape features
- Surface water runoff should be managed using SUDs where appropriate
- An appropriate transport assessment to ensure suitable arrangements for access onto the A684 and local roads
- Mitigation of impact on right of way users and other recreation activities in the vicinity
- Appropriate arrangements for assessment, control of and mitigation of effects such as noise, dust, odour, spillages on local residences, businesses, tourism and the community

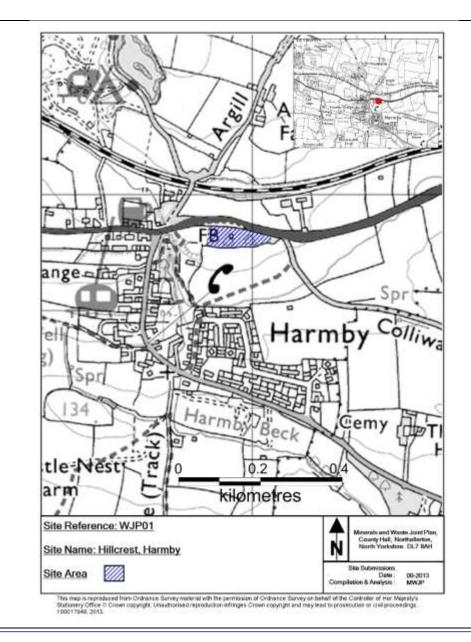
Reasons for allocating site:

The site could contribute to the provision of infrastructure which could help move waste up the waste hierarchy (Policy W01) and meet capacity requirements for C & I waste (Policy W04) in this part of the Plan area. No major issues have been raised by statutory consultees in respect of local amenity, landscape, biodiversity, historic and water environment which indicate any significant conflict with other relevant policies in the Plan including

Policy W10 meeting overall requirements for the provision of waste capacity and Policy W11 waste site identification principles.

Although there are development requirements which have been identified through the Site Assessment process which would need to form part of the development proposals for any subsequent planning application, no overriding constraints have been identified at this stage through the site assessment process to indicate that the site could not be developed and operated in an appropriate matter.

Therefore this site is an allocated site



MM122	Appen	WJP18	Insert extra bullet point a	at the end of the Key Sensitivities:	
	dix 1		 Structures proposed 	·	
	page				
56			Insert extra bullet point a	at the end of the Development requirements:	
				should be consulted in respect of RAF Leeming on any structures proposed over 91.4n	<u>m</u>
N 4 N 4 4 2 2	A	MAIDOO	in height at this development.		
MM123	Appen	МЈР08	•	at the end of the Key Sensitivities:	
	dix 1		Structures proposed	over 50m in neight	
	page 59		Insert extra hullet point a	at the end of the Development requirements:	
			moere extra bance point a	at the end of the Development requirements.	
			The Ministry of Defence s	should be consulted on any structures proposed over 50m in height in connection with	<u>:h</u>
			this development		
MM124	Appen	MJP12	Insert MJP12 into Ryedale District section of Allocated sites in Appendix 1 between end of MJP08 text on page 64		
	dix 1		and beginning of MJP30 text on page 62.		
	after		WILLIE WALL OLLAD	DV NEAD NODTON	
	page 64		WHITEWALL QUAR	RY, NEAR NORTON	
			Site reference	MJP12	
			Nature of Planning P	Proposal	
			Extraction of Jurassic	limestone as proposed extension to existing	
			quarry		
			Location of Land	Whitewall Quarry	
				Welham Road Norton	
				YO17 9EH	
			(Grid Reference)	(479108 468996)	
			District	Ryedale	
1	1				

 T		
Mineral and Waste Planning Authority	North Yorkshire County Council	
Submitted by	W. Clifford Watts Ltd	
Landowner	Landowner supports submission	
Current Use	Agriculture and woodland	
Minerals Estimated Reserve (tonnes)	2,000,000	
Minerals Annual Output (tonnes)	250,000	
Waste Annual Tonnage import	None proposed to MJP12 site area	
Recycled Materials Annual output (tonnes)	Not applicable	
Size of Site (hectares)	9.0	
Estimated date of commencement	Prior to 2023	
Proposed Life of Site	2031	
Proposed Access	The existing quarry access approximately 330m south of the edge of Norton onto Whitewall Corner Hill road (C177), with no access to MJP12 site direct from public highway	

Light vehicles (two-	46 (based on details in application
way daily movements)	NY/2013/0058/FUL)
HGVs (two-way daily movements)	50 (submitter information)
Possible site	No detailed design for proposed
restoration and aftercare (if	extension yet, but would be compatible with the approved scheme for the
applicable)	existing quarry, which is undulating
арриоавтоу	grassland with tree and shrub planting
Other information (if	Southern half of MJP12 site would be not
applicable)	be extracted, but would be used for
	landscape screening purposes only
Key Sensitivities iden	ntified by Site Assessment
	ncluding impacts on: River Derwent SAC, s SINC, protected species, potential
 Impact on best and 	l most versatile agricultural land
	es as identified by Historic England,
.	to and impact on: archaeological remains,
	ents at The Three Dykes and West Wold
	nservation Area, Listed Buildings including Whitewall Cottages & associated stable and
•	ual intrusion issues, including: on the town tures including the ridgeline, and cumulative
 Impact on economy 	y of the Malton, Norton and local area,
including the horse	racing industry

- Water issues, including: hydrology, flood risk (Zone 1), water main and surface water drainage
- Geodiversity issues
- Traffic impact, including: access, HGV use of local roads, the Yorkshire Wolds Way cycle route, Malton and Norton
- Amenity issues, including: noise, dust, air quality in Malton and Norton, vibration, quality of life and cumulative impact in relation to residential amenity and proximity of the adjacent stables

Development requirements identified through Site Assessment and Consultation processes

- Mitigation of ecological issues, including impact on designated sites (such as the River Derwent SAC and Welham Hill verges SINC), protected species and habitats
- Mitigation to minimise the irreversible loss of best and most versatile agricultural land and to protect high quality soil resources
- An appropriate site design and landscaping of site to mitigate potential impacts on heritage assets <u>as identified by Historic</u> <u>England</u>, (archaeological remains, Scheduled Monuments at The Three Dykes and West Wold Farm, Langton Conservation Area, Listed Buildings including Whitewall House, Whitewall Cottages & associated stable) and their respective settings including appropriate archaeological investigation and mitigation
- A suitable flood risk assessment, which to be satisfactory will need to include any necessary mitigation such as compensatory storage, attenuation and SuDS as appropriate and mitigation of any impacts groundwater quality and groundwater supplies
- An appropriate transport assessment to ensure suitable arrangements for access onto Whitewall Corner Hill road and

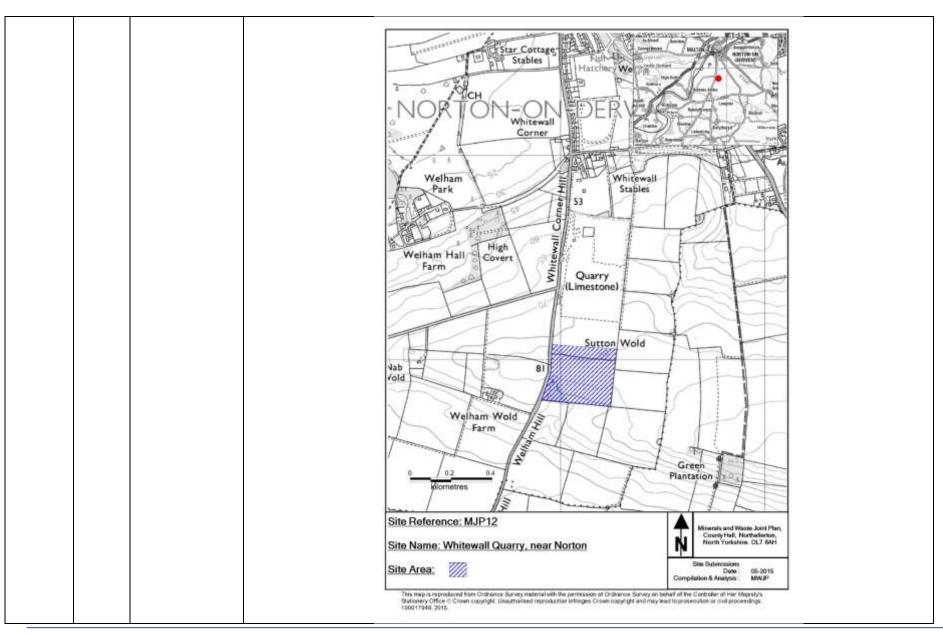
- on local roads, including an appropriate traffic management plan that reflects the volume of traffic using the site in connection with the development and other activities taking place within the guarry site.
- Mitigation of impact on right of way users and other recreation activities in the vicinity including the route of the Yorkshire Wolds cycle route
- Appropriate arrangements for assessment, control of and mitigation of effects such as ancillary development noise, blasting, and dust and including a cumulative impact assessment which demonstrates the relationship of any proposed development on the allocated site with existing operations; the potential for consolidated mitigation of the operation and control at the quarry and ancillary infrastructure; measures to ensure adequate protection against potential impacts on residential amenity and use of the stables; and monitoring (and where appropriate reporting) of potential impacts.
- Appropriate restoration scheme using opportunities for habitat creation and which relates to the whole of the quarry site.

Reasons for allocating site:

The site is consistent with the broad geographical approach to the supply of aggregates (Policy M01) and could contribute to maintaining the landbank of crushed rock (Policy M06) and a local source of supply of Jurassic Limestone as evidence, including from the adjacent existing quarry, indicates that there is a suitable resource in this location. No major issues have been raised by statutory consultees in respect of local amenity, landscape, biodiversity, historic and water environments which indicate any significant conflict with other strategic policies in the Plan.

There are development requirements which have been identified through the Site Assessment process which would need to form part of the development proposals for any subsequent planning application, when particular scrutiny will be required of potential impacts on traffic, residential amenity and the adjacent stables. No overriding constraints have been identified at this stage through the site assessment process to indicate that the site could not be developed and operated in an appropriate manner

Therefore this site is an allocated site



MM125	Appen dix 1 before page	Insert MJP13 into Ryedale I WHITEWALL QUARR	District section of Allocated sites in Appendix 1 af Y, NEAR NORTON	fter MJP63 plan on page 68.
	69	Site reference N	IJP13	
		Nature of Planning Pro	oposal	
			Expansion to area used for recycling of construction, demolition and soil waste for secondary aggregates within existing quarry void	
		Location of Land	Whitewall Quarry Welham Road Norton YO17 9EH	
		(Grid Reference)	(479163 469527)	
		District	Ryedale	
		Mineral and Waste Planning Authority	North Yorkshire County Council	
		Submitted by	W. Clifford Watts Ltd	
		Landowner	Landowner supports submission	
		Current Use	Part quarry, part existing recycling area	
		Minerals Estimated Reserve (tonnes)	Not applicable	

 1.	_	,
Minerals Annual	Not applicable	
Output (tonnes)		
. ` '		
Waste Annual Tonnage	20,000	
	20,000	
import		
Recycled Materials	20,000	
Annual output (tonnes)		
Size of Site (hectares)	2.25	
Size of Site (flectales)	2.23	
Francisco I I I I I I I I I I I I I I I I I I I	D: 4 0000	
Estimated date of	Prior to 2023	
commencement		
Proposed Life of Site	Until 2023 (permitted lifespan of	
i repossa ziio di dita	existing quarry)	
Duamagad Access		
Proposed Access	Existing quarry access, approximately	
	330m south of edge of Norton onto	
	Whitewall Corner Hill road (C177)	
Light vehicles (two-way	No additional vehicles (to those of	
daily movements)	MJP12)	
daily illovements)	IVIOF 12)	
1101/	05 500/ 1 1 1 1 1 1 1 1 1	
HGVs	25, based on 50% being backhauled	
(two-way daily	using MJP12 vehicles	
movements)		
Describle elle	December of markets (c. 1)	
Possible site	Proposed restoration to the approved	
restoration and	scheme for the existing quarry, which is	
aftercare (if applicable)	undulating grassland with tree and	
	shrub planting	
	J	

Other information (if applicable)

Key Sensitivities identified by Site Assessment

- Ecological issues, including impacts on: River Derwent SAC, potential habitats
- Heritage asset issues <u>as identified by Historic England</u>, including: proximity to and impact on Scheduled Monuments (The Three Dykes and the barrow at West Wold Farm, Langton Conservation Area, Listed Buildings (Whitewall House and Whitewall Cottages and stable and buildings in Langton and their settings)
- Landscape impact if retained in long-term
- Water issues, including: hydrology, flood risk (Zone 1) and surface water drainage
- Traffic impact, including: access, HGV use of local roads, the Yorkshire Wolds Way cycle route, Malton and Norton and the economy
- Amenity issues, including: noise, dust <u>and cumulative impact in</u> relation to residential amenity and the proximity of the adjacent stable.

Development requirements identified through Site Assessment and Consultation processes

- Mitigation of ecological issues, including impact on designated sites (such as the River Derwent SAC and Welham Hill verges SINC), protected species and habitats
- Appropriate site design and landscaping of site to mitigate
 potential impacts on heritage assets as identified by Historic
 England (archaeological remains, Scheduled Monuments at
 The Three Dykes and West Wold Farm, Langton Conservation
 Area, Listed Buildings including Whitewall House, Whitewall
 Cottages & associated stable) and their respective settings

- including appropriate archaeological investigation and mitigation.
- Mitigation to minimise the irreversible loss of best and most versatile agricultural land and to protect high quality soil resources
- A suitable flood risk assessment, which to be satisfactory will need to include any necessary mitigation such as compensatory storage, attenuation and SuDS as appropriate and mitigation of any impacts groundwater quality and groundwater supplies
- An appropriate transport assessment to ensure suitable arrangements for access onto Whitewall Corner Hill road and on local roads, including an appropriate traffic management plan that reflects the volume of traffic using the site in connection with the development and other activities taking place within the guarry site.
- Mitigation of impact on right of way users and other recreation activities in the vicinity including the route of the Yorkshire Wolds cycle route
- Appropriate arrangements for assessment, control of and mitigation of effects such as <u>ancillary development</u> noise, and dust <u>and including a cumulative impact assessment which</u> demonstrates the relationship of any proposed development on the allocated site with existing operations; the potential for consolidated mitigation of the operation and control at the quarry and ancillary infrastructure and the measures to ensure adequate protection against potential impacts on residential amenity and use of stables; monitoring and reporting as appropriate, of potential impacts of the recycling operation to the MPA.
- Appropriate restoration scheme using opportunities for habitat creation and which relates to the whole of the quarry area.

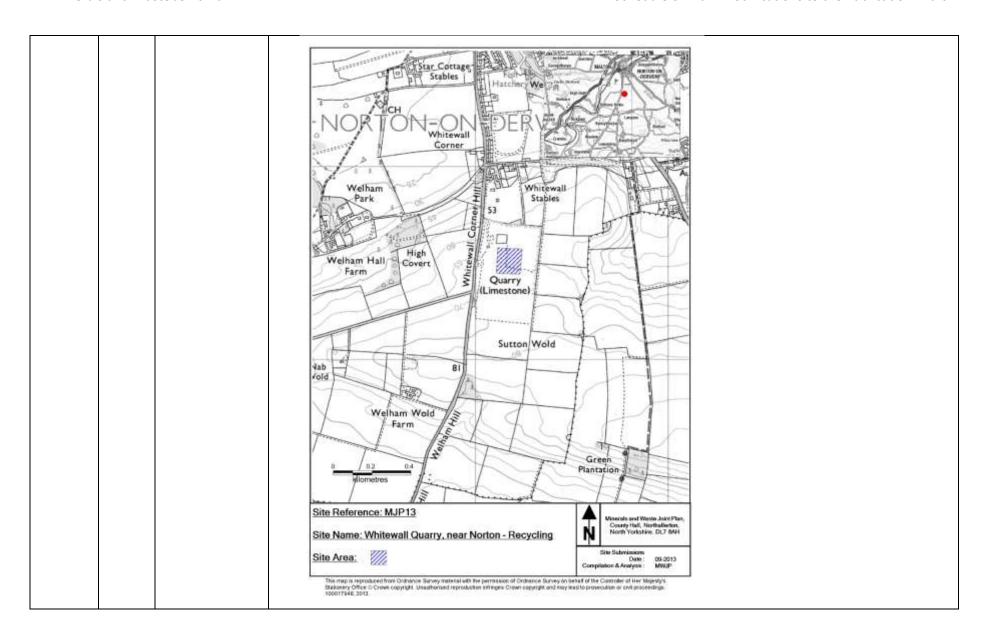
Reasons for allocating site:

The site is located within the existing Whitewall Quarry operational area where, and is adjacent to an area where recycling currently takes place.

The site could contribute to the provision of infrastructure which could help move waste up the waste hierarchy (Policy W01), facilitate net self-sufficiency in the management of waste (Policy W02) and to meeting capacity requirements for CD & E waste (Policy W05). Subject to it being linked to the life of Whitewall Quarry it would not conflict with Policy W11 waste site identification principles. No major issues have been raised by statutory consultees in respect of local amenity, landscape, biodiversity, historic and water environments which indicate any significant conflict with other strategic policies in the Plan.

There are development requirements which have been identified through the site assessment process which would need to form part of the development proposals for any subsequent planning application and consideration will need to be given to potential impacts on residential amenity and the adjacent stables. No overriding constraints have been identified at this stage through the site assessment process to indicate that the site could not be developed and operated in an appropriate manner

Therefore this site is an allocated site



MM126	Appen dix 1	МЈР30	Insert extra bullet point at the end of the Key Sensitivities: • Structures proposed over 50m in height							
	page 63		Insert extra bullet point at the end of the Development requirements:							
			The Ministry of Defence should be consulted on any structures proposed over 50m in height in connection with this development							
MM127	Appen	MJP63	Insert extra bullet point at the end of the Key Sensitivities:							
IVIIVIIZ7	dix 1 page	IVIJFOS	Structures proposed over 50m in height							
	66		Insert extra bullet point at the end of the Development requirements:							
			The Ministry of Defence should be consulted on any structures proposed over 50m in height in connection with this development							
MM128	Appen	WJP15	Insert extra bullet point at the end of the Key Sensitivities:							
	dix 1		Structures proposed over 15.2m in height							
	page									
	70		Insert extra bullet point at the end of the Development requirements:							
			The Ministry of Defence should be consulted in respect of Staxton Wold Radar on any structures proposed over							
		141545	15.2m in height							
MM129	Appen	MJP45	Insert extra bullet point at the end of the Key Sensitivities:							
	dix 1		Structures proposed over 50m in height							
	page 74		Insert extra bullet point at the end of the Development requirements:							
			The Ministry of Defence should be consulted on any structures proposed over 50m in height in connection with							
			this development							
MM130	Appen	MJP55	Insert extra bullet point at the end of the Key Sensitivities:							
	dix 1		Structures proposed over 50m in height							
	page 78		Insert extra bullet point at the end of the Development requirements:							

			The Ministry of Defence should be consulted on any structures proposed over 50m in height in connection with								
			this development								
MM131	Appen	MJP28	Insert extra bullet point at the end of the Key Sensitivities:								
	dix 1		Structures proposed over 50m in height								
	page		Structures proposed over som minergine								
	82		Insert extra bullet point at the end of the Development requirements:								
			The Ministry of Defence should be consulted on any structures proposed over 50m in height in connection with								
			<u>this development</u>								
MM132	Appen	MJP29	Insert extra bullet point at the end of the Key Sensitivities:								
	dix 1		<u>Structures proposed over 50m in height</u>								
	page 85		Insert extra bullet point at the end of the Development requirements:								
			The Ministry of Defence should be consulted on any structures proposed over 50m in height in connection with								
			this development								
MM133	Appen	MJP23 Key									
	dix 1	Sensitivities and	Insert extra bullet point at the end of the Key Sensitivities:								
	page	Development	Structures proposed over 50m in height								
	89	requirements									
			Insert extra bullet point at the end of the Development requirements:								
			The Ministry of Defence should be consulted on any structures proposed over 50m in height in connection								
			with this development								
MM134	Appen	MJP22	Insert extra bullet point at the end of the Key Sensitivities:								
	dix 1		Structures proposed over 50m in height								
	page										
	93		Insert extra bullet point at the end of the Development requirements:								
1			<u> </u>								

			The Ministry of Defence should be consulted on any structures proposed over 50m in height in connection with
			this development
MM135	Appen	MJP54	Insert extra bullet point at the end of the Key Sensitivities:
	dix 1		Structures proposed over 50m in height
	page		
	99		Insert extra bullet point at the end of the Development requirements:
			The Ministry of Defence should be consulted on any structures proposed over 50m in height in connection with
			<u>this development</u>
MM136	Appen	MJP09	Insert extra bullet point at the end of the Key Sensitivities:
	dix 1		Structures proposed over 50m in height
	page 102		Insert extra bullet point at the end of the Development requirements:
			The Ministry of Defence should be consulted on any structures proposed over 50m in height in connection with
			<u>this development</u>
MM137	Appen	MJP24	Insert extra bullet point at the end of the Key Sensitivities:
	dix 1		Structures proposed over 50m in height
	page 105		Insert extra bullet point at the end of the Development requirements:
			The Ministry of Defence should be consulted on any structures proposed over 50m in height in connection with
			this development
MM138	Appen	MJP27	Insert extra bullet point at the end of the Key Sensitivities:
	dix 1		<u>Structures proposed over 50m in height</u>
	page		
	108		Insert extra bullet point at the end of the Development requirements:
			The Ministry of Defence should be consulted on any structures proposed over 50m in height in connection with
			<u>this development</u>
MM139	Appen	MJP26	Insert extra bullet point at the end of the Key Sensitivities:
	dix 1		<u>Structures proposed over 50m in height</u>

	1	I	
	page 111		Insert extra bullet point at the end of the Development requirements:
			The Ministry of Defence should be consulted on any structures proposed over 50m in height in connection with
			this development
MM140	Appen	WJP10	Insert extra bullet point at the end of the Key Sensitivities:
	dix 1 page		<u>Structures proposed over 50m in height</u>
	114		Insert extra bullet point at the end of the Development requirements:
			The Ministry of Defence should be consulted on any structures proposed over 50m in height in connection with
D 4 D 4 4 4 4	A	NAME OF THE PARTY	this development
MM141	Appen	WJP16	Insert extra bullet point at the end of the Key Sensitivities:
	dix 1		<u>Structures proposed over 50m in height</u>
	page		
	120		Insert extra bullet point at the end of the Development requirements:
			The Ministry of Defence should be consulted on any structures proposed over 50m in height in connection with
			<u>this development</u>
MM142	Appen	WJP06	Insert extra bullet point at the end of the Key Sensitivities:
	dix 1		Structures proposed over 50m in height
	page 120		Insert extra bullet point at the end of the Development requirements:
			The Ministry of Defence should be consulted on any structures proposed over 50m in height in connection with
			this development
MM143	Appen	WJP22	Insert extra bullet point at the end of the Key Sensitivities:
	dix 1		<u>Structures proposed over 50m in height</u>
	page 126		Insert extra bullet point at the end of the Development requirements:
	1	l	

			The Ministry of Defence should be consulted on any structures proposed over 50m in height in connection with
			this development
MM144	Appen	WJP03	Insert extra bullet point at the end of the Key Sensitivities:
	dix 1		Structures proposed over 50m in height
	page		
	129		Insert extra bullet point at the end of the Development requirements:
			The Ministry of Defence should be consulted on any structures proposed over 50m in height in connection with
			<u>this development</u>
MM145	Appen	WJP25	Insert extra bullet point at the end of the Key Sensitivities:
	dix 1		Structures proposed over 50m in height
	page		
	132		Insert extra bullet point at the end of the Development requirements:
			The Ministry of Defence should be consulted on any structures proposed over 50m in height in connection with
			this development
MM146	Appen	WJP19	Insert extra bullet point at the end of the Key Sensitivities:
	dix 1		Structures proposed over 50m in height
	page		
	135		Insert extra bullet point at the end of the Development requirements:
			The Ministry of Defence should be consulted on any structures proposed over 50m in height in connection with
			this development
MM147	Appen	MJP52	Insert extra bullet point at the end of the Key Sensitivities:
	dix 1		Structures proposed over 91.4m in height
	page		
	138		Insert extra bullet point at the end of the Development requirements:
			The Ministry of Defence should be consulted on any structures proposed over 91.4m in height in connection with
			this development and any development of open water bodies, creation of wetland habitat, refuse or landfill site
			within the RAF Linton on Ouse birdstrike safeguarding zone

MM148	Appen	WJP02	Insert extra bullet point at the end of the Key Sensitivities:						
	dix 1		Structures proposed over 50m in height						
	page								
	141		Insert extra bullet point at the end of the Development requirements:						
			The Ministry of Defence should be consulted on any structures proposed over 50m in height in connection with						
			<u>this development</u>						
MM149	Appen	WJP05	Insert extra bullet point at the end of the Key Sensitivities:						
	dix 1		Structures proposed over 91.4m in height						
	page								
	145		Insert extra bullet point at the end of the Development requirements:						
			The Ministry of Defence should be consulted on any structures proposed over 91.4m in height in connection with						
			this development and any development of open water bodies, creation of wetland habitat, refuse or landfill site						
			within the RAF Linton on Ouse birdstrike safeguarding zone						
MM150	Appen	WJP11	Insert extra bullet point at the end of the Key Sensitivities:						
	dix 1		Structures proposed over 91.4m in height						
	page								
	148		Insert extra bullet point at the end of the Development requirements:						
			The Minister of Defence should be consulted an any structures are need over 01 (as in beingt in connection with						
			The Ministry of Defence should be consulted on any structures proposed over 91.4m in height in connection with this development and any development of open water bodies, creation of wetland habitat, refuse or landfill site						
MM151	Annon	Area of Search A	within the RAF Linton on Ouse birdstrike safeguarding zone Insert extra bullet point at the end of the Key Sensitivities:						
INIINITET	Appen dix 1	Area or Search A	·						
			• Structures proposed over 91.4m, 45.7 and 15.2 in height within this area						
	page 153		Insert extra bullet point at the end of the Development requirements:						
			moder extra pance point at the cha of the perclophicity requirements.						
			The Ministry of Defence should be consulted on any structures proposed over 91.4m, 45.7m and 15.2m in height						
			in connection with development within this area and any development as it lies within the RAF Topcliffe						
			<u>birdstrike safeguarding zone</u>						

			the Area of S aerodrome o potential to d	earch to peration attract lo	enable an ass as, and also the arge, and, or fl	essment o e Ministry ocking bir	of the poto of Defend d species	ential fo ce should hazardo	r any such struct	.2 metres in height proposed within tures to infringe or inhibit n any development which has the fety.				
MM152	Appen dix 1 page 155	Area of Search C	Insert extra bullet point at the end of the Key Sensitivities: Structures proposed over 91.4m, 45.7 and 15.2 in height within this area Insert extra bullet point at the end of the Development requirements:											
			in connection birdstrike saf The Ministry the Area of Staerodrome o	The Ministry of Defence should be consulted on any structures proposed over 91.4m, 45.7m and 15.2m in height in connection with development within this area and any development as it lies within the RAF Dishforth birdstrike safeguarding zone The Ministry of Defence should be consulted on any structures greater than 15.2 metres in height proposed within the Area of Search to enable an assessment of the potential for any such structures to infringe or inhibit aerodrome operations, and also the Ministry of Defence should be consulted on any development which has the potential to attract large, and, or flocking bird species hazardous to aircraft safety.										
MM153	Appen dix 3 – Monit oring p275		Insert new monitoring mechanism into Table titled 'Monitoring of implementation of policies in Minerals and Waste Joint Plan': for Policy S03 – Policy (inc.											
			S03: Safeguarde d Deep Mineral	S03: 57 Percentage 100% Monito If Consider need Safeguarde of approved of ring of more for review of d Deep applications relevan plannin than relevant policy										

			Resource areas Linked to Objective 3 SA Objective 8		effect on the Mineral Safeguardin g Areas for sand and gravel as identified on the policies map	ent with polid	<u>1</u>	decisio ns, annual monito ring	approved in any one year go again st this policy	review if appropriate	
MM154	Appen dix 3 – Monit oring p279	waste Join onit ing 279 Policy (inc link to objectives) D14: Planning Obligation Linked to	Waste Joint F		-	licy D14 – Planning (Action Required if Trigger Point hit	ation of policies in Minerals and
			Planning Obligations Linked to Objectives	<u>57</u>	Approved applications are consistent with this policy (where appropriate)	<u>N</u> <u>A</u>	of p app deci	nitoring lanning lication isions, ual nitoring	<u>NA</u>	<u>NA</u>	
MM155	Appen dix 3 -				ng mechanism r Policy D15 – <i>i</i>				onitorin	g of implementa	ation of policies in Minerals and

Monit oring	Policy (link to objecti	umb	Indicat	<u>larget</u>	Target	<u>Method</u>	Trigger Point	Action Required if Trigger Point hit		
	D15: Ai Quality Linked Objecti 1, 5, 7, 10, 11	to ves	Approvation application are consists with the policy (where approp	ent is	<u> </u>	Monitoring of planning application decisions, annual monitoring	NA	<u>NA</u>		