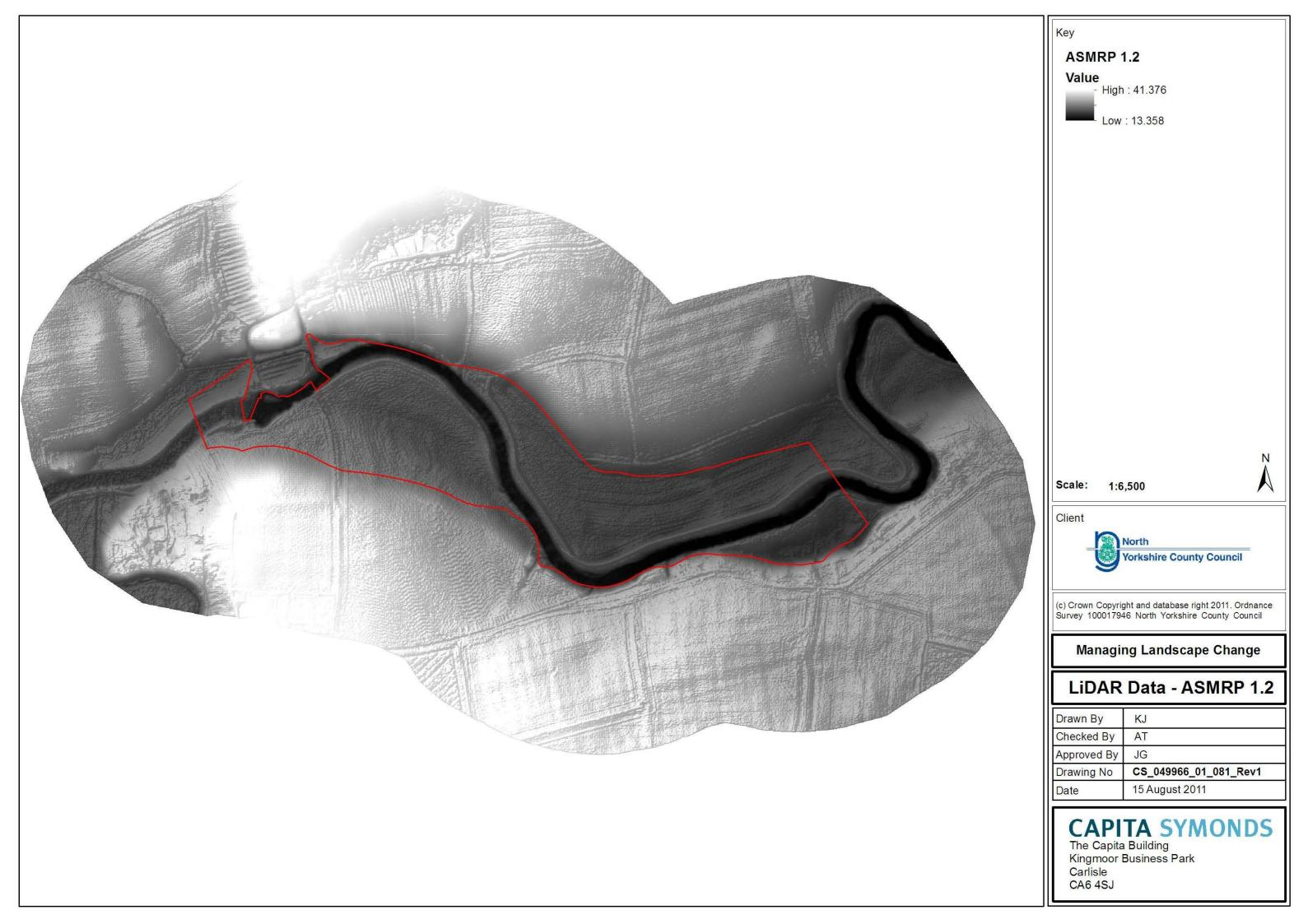
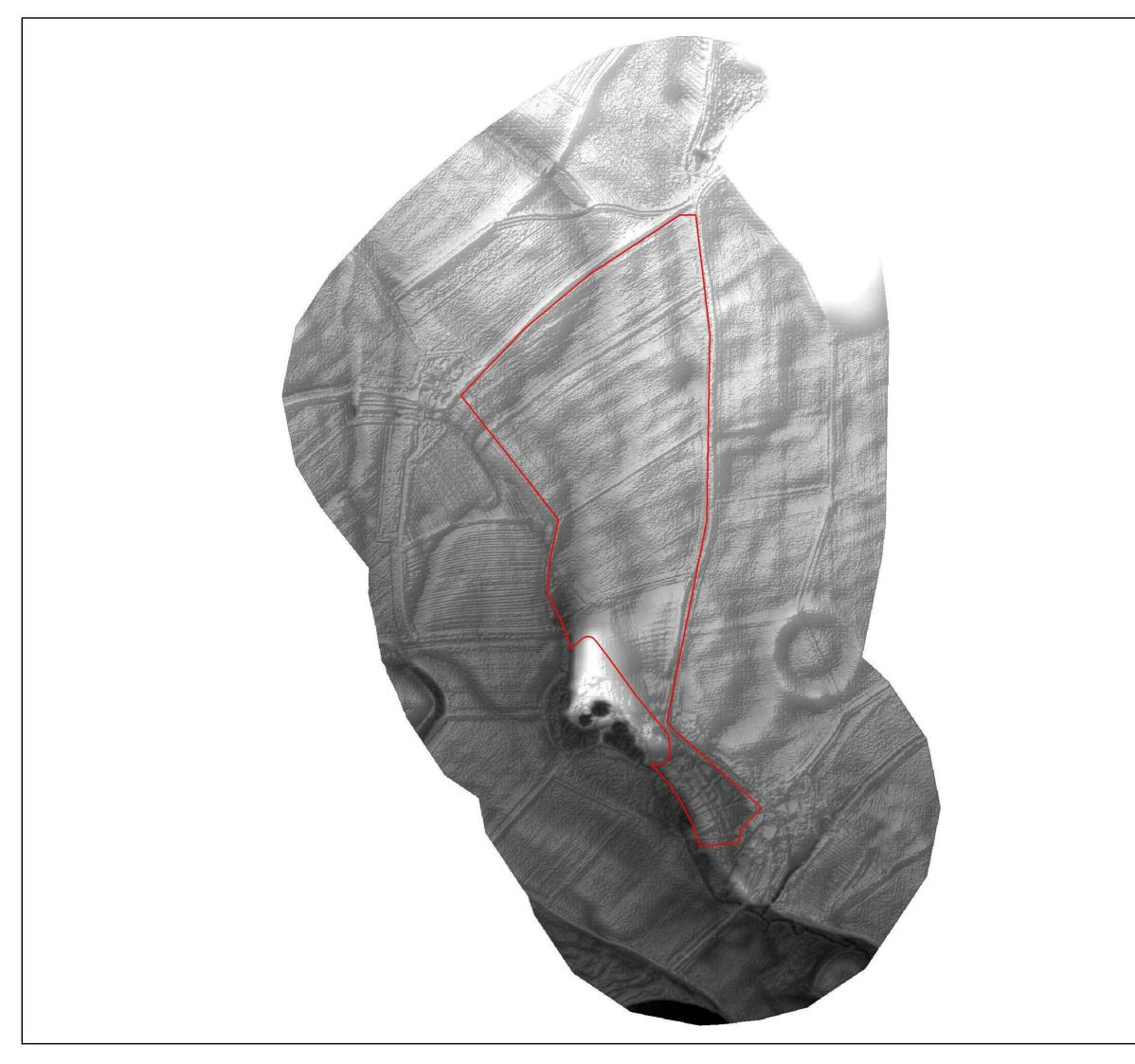
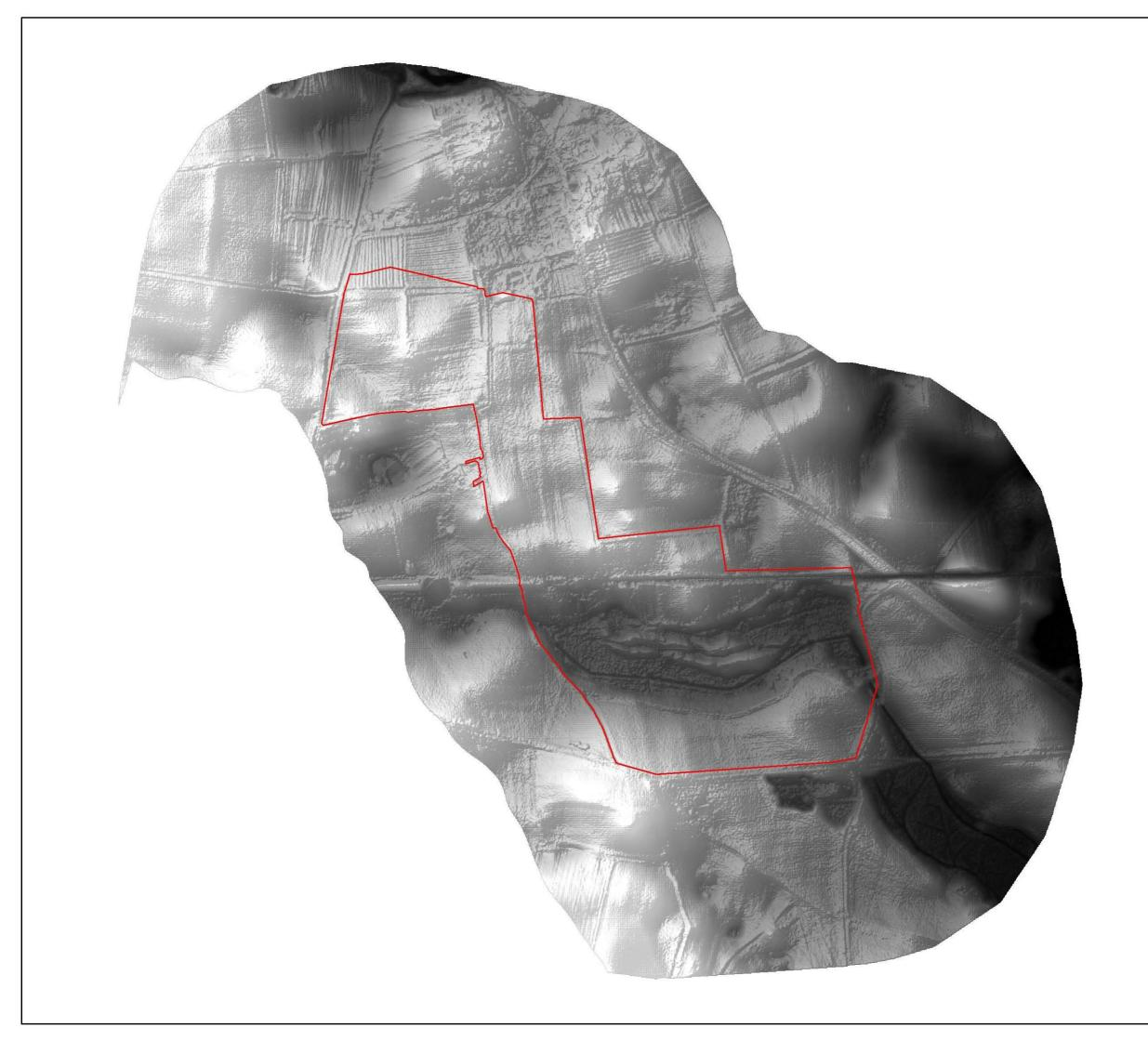


_	·			
	Кеу			
	ASMRP 1.1 Value			
	- High : 48.99			
	Low : 26.089			
	Scale: 1:5,500			
	Client			
	North Yorkshire County Council			
	(c) Crown Copyright and database right 2011. Ordnance Survey 100017946 North Yorkshire County Council			
	Managing Landscape Change			
	LiDAR Data - ASMRP 1.1			
	Drawn By KJ			
	Checked By AT Approved By JG			
	Drawing No CS_049966_01_080_Rev1			
	Date 15 August 2011			
	CAPITA SYMONDS The Capita Building Kingmoor Business Park Carlisle CA6 4SJ			

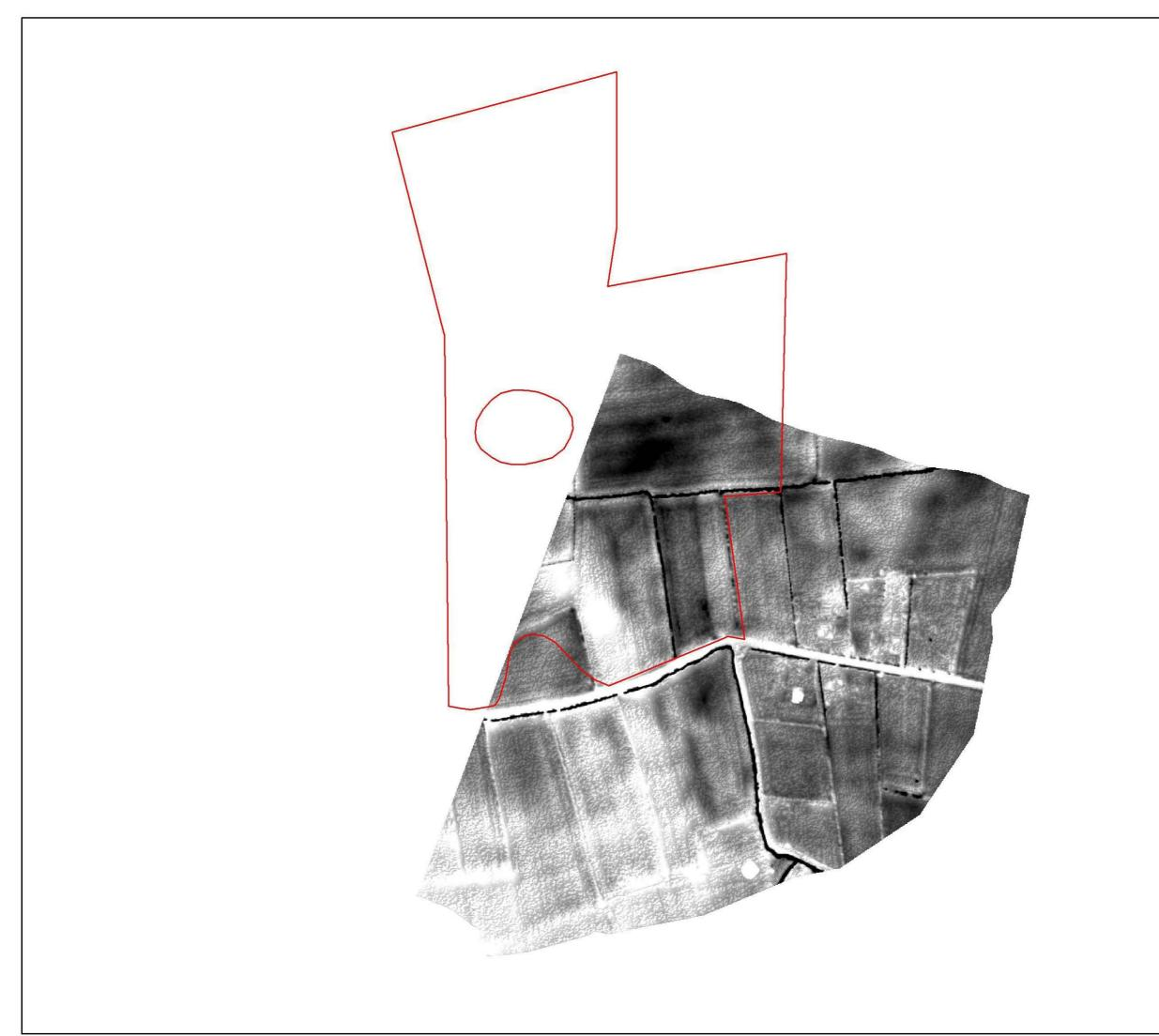




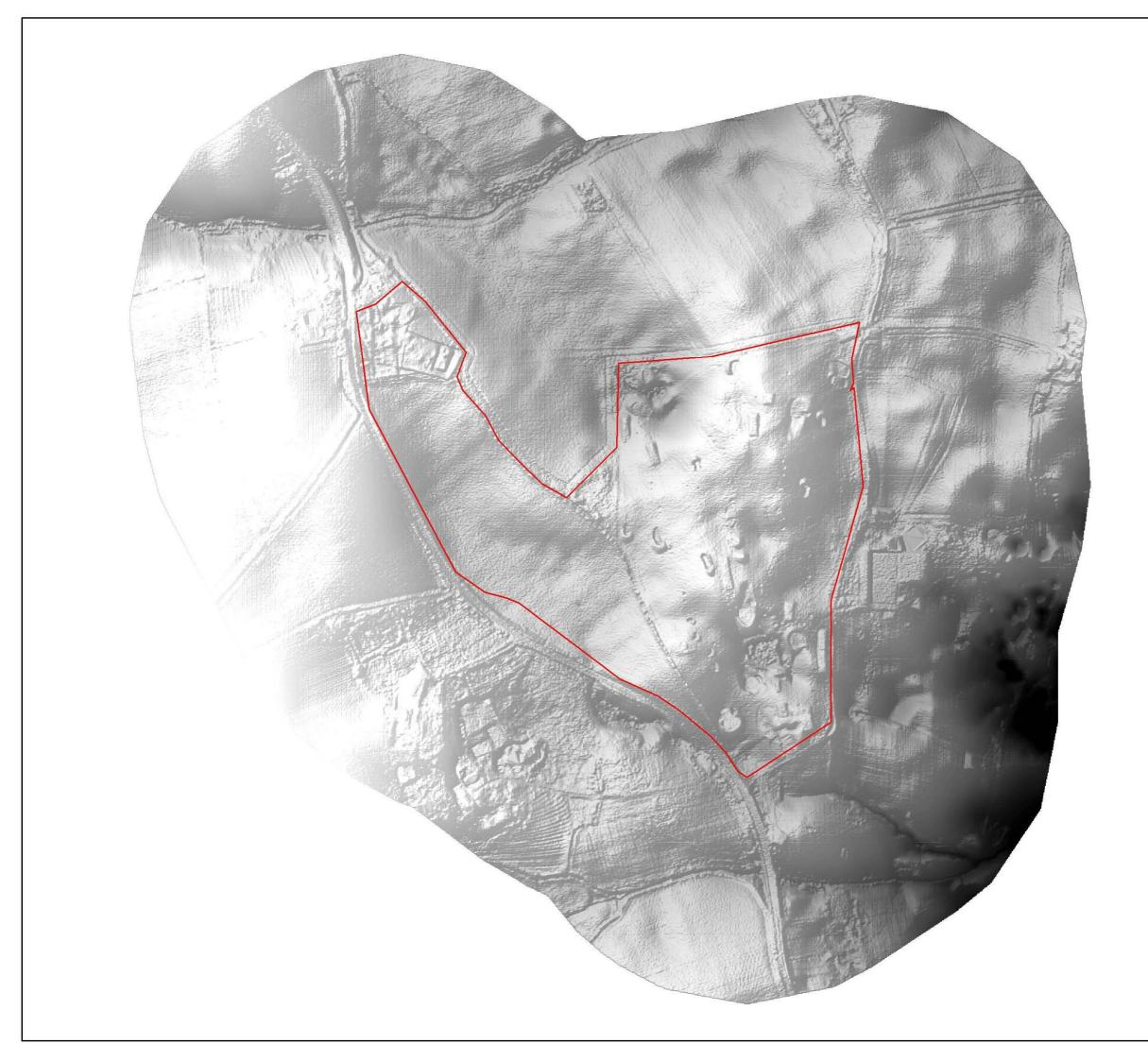
Key					
ASMRP 2					
Value - High	: 36.759				
Low	: 20.963				
Scale: 1:7	,000 N				
Client					
	North				
	Yorkshire County Council				
S					
	(c) Crown Copyright and database right 2011. Ordnance Survey 100017946 North Yorkshire County Council				
Managir	ng Landscape Change				
Lidar	Data - ASMRP 2				
Drawn By	KJ				
Checked By	AT				
Approved By	JG				
Drawing No	CS_049966_01_082_Rev1				
Date	15 August 2011				
CAPITA SYMONDS The Capita Building Kingmoor Business Park Carlisle CA6 4SJ					



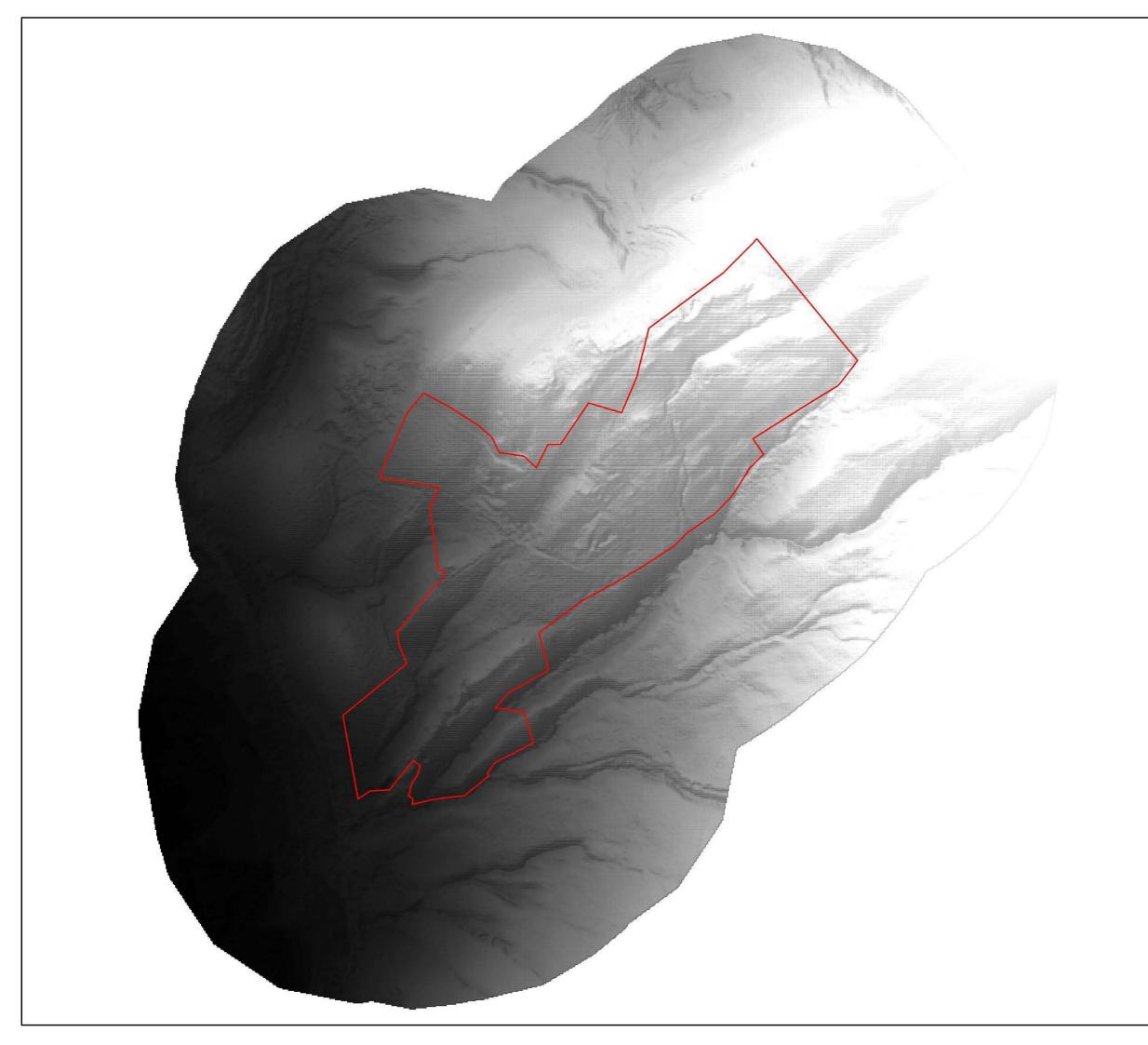
Kan					
Key					
ASMRP 3					
Value - High :	73 102				
-	0.102				
Low : 4	2.853				
	N				
	N				
Scale: 1:6,00	00 🔨				
Client					
No You					
Yorkshire County Council					
	and database right 2011. Ordnance North Yorkshire County Council				
	-				
Managing	Landscape Change				
	Data - ASMRP 3				
Drawn By K	IJ				
	T				
Approved By J	G				
Drawing No C	CS_04966_01_083_Rev1				
Date 1	5 August 2011				
<b>CAPITA SYMONDS</b> The Capita Building Kingmoor Business Park Carlisle CA6 4SJ					



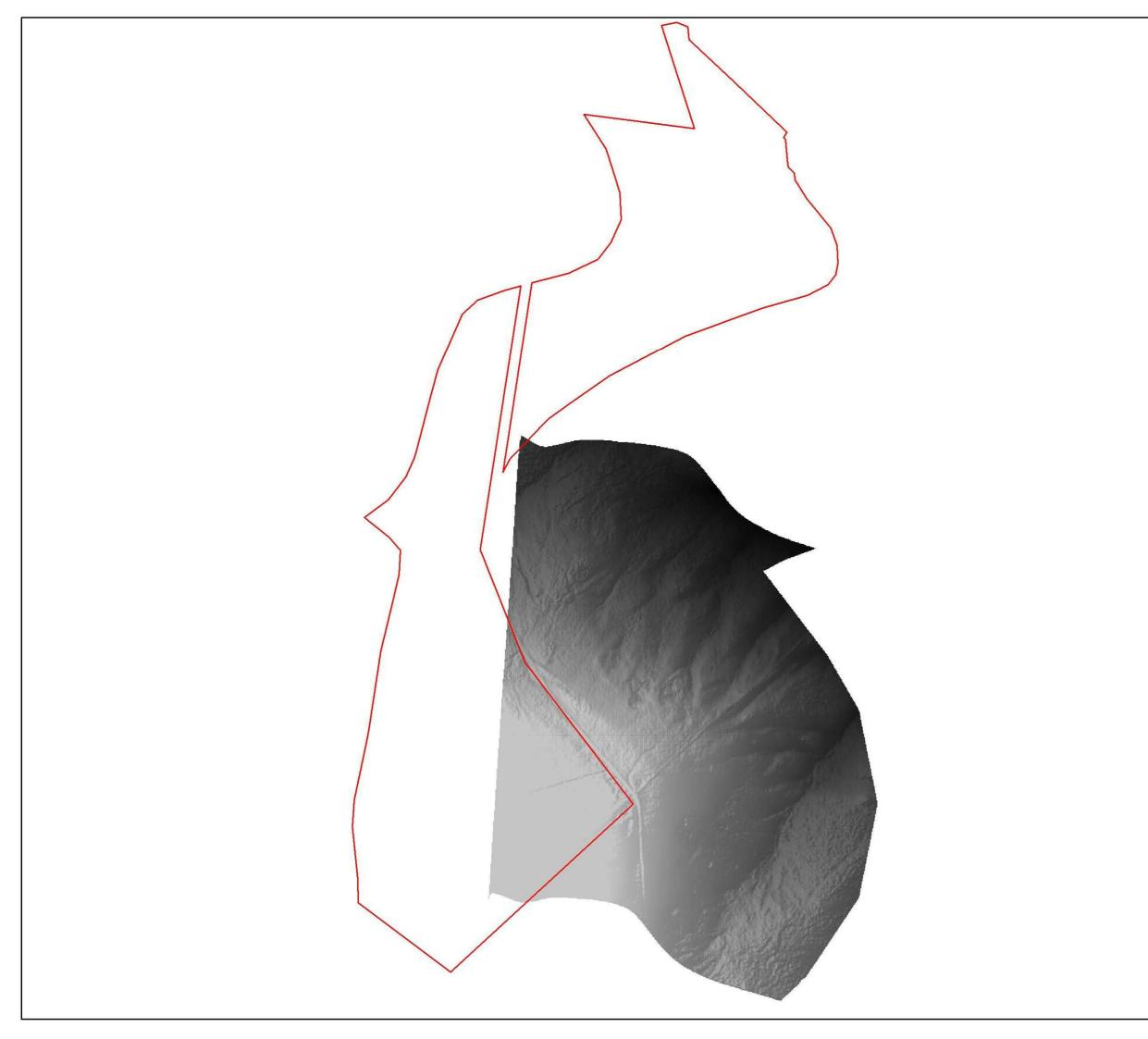
Key ASMRP 6 Value High : 8.824 Low : 5.713				
Scale: 1:5,000				
Client   North   Yorkshire County Council				
(c) Crown Copyright and database right 2011. Ordnance Survey 100017946 North Yorkshire County Council				
Managing Landscape Change				
LiDAR Data - ASMRP 6				
Drawn ByKJChecked ByATApproved ByJGDrawing NoCS_049966_01_084_Rev1Date15 August 2011				
<b>CAPITA SYMONDS</b> The Capita Building Kingmoor Business Park Carlisle CA6 4SJ				



Key					
ASMRP 9					
Value	· 68 74				
-					
Low :	23.523				
	N				
Scale: 1:5,500					
Client					
	lorth				
	orkshire County Council				
	ht and database right 2011. Ordnance 6 North Yorkshire County Council				
Managin	g Landscape Change				
LiDAR	Data - ASMRP 9				
Drawn By	KJ				
Checked By	AT				
Approved By	JG				
Drawing No	CS_049966_01_085_Rev1				
Date	15 August 2011				
CAPITA SYMONDS The Capita Building Kingmoor Business Park Carlisle CA6 4SJ					



Кеу				
ASMRP 12 (2m)				
Value				
- High : 286.899				
Low : 93.396				
Scale: 1:6,000				
Client				
North				
Yorkshire County Council				
(c) Crown Copyright and database right 2011. Ordnance Survey 100017946 North Yorkshire County Council				
Managing Landscape Change				
LiDAR Data - ASMRP 12				
Drawn By KJ				
Checked By AT				
Approved By JG				
Drawing No CS_049966_01_086_Rev1   Date 15 August 2011				
CAPITA SYMONDS The Capita Building Kingmoor Business Park Carlisle CA6 4SJ				



Key ASMRP 14 Value High : 414.856 Low : 357.63
Scale: 1:5,000
(c) Crown Copyright and database right 2011. Ordnance Survey 100017946 North Yorkshire County Council
Managing Landscape Change
LiDAR Data - ASMRP 14
Drawn ByKJChecked ByATApproved ByJGDrawing NoCS_049966_01_087_Rev1Date15 August 2011
CAPITA SYMONDS The Capita Building Kingmoor Business Park Carlisle CA6 4SJ