

and database rights 2014 Ordnance Survey, Selby District Council 100000000 2014

STATUS:

REVISION

DRAWN BY:

CHECKED BY:

Engagement

AMS

APS

SELBY MARKET TOWNS

CLIENT: Selby District Council

June 2015

SCALE: not to scale

DATE:

TECHNICAL ISSUES : TOWN CENTRE, SELBY

FILE NAME:

PSD NAME

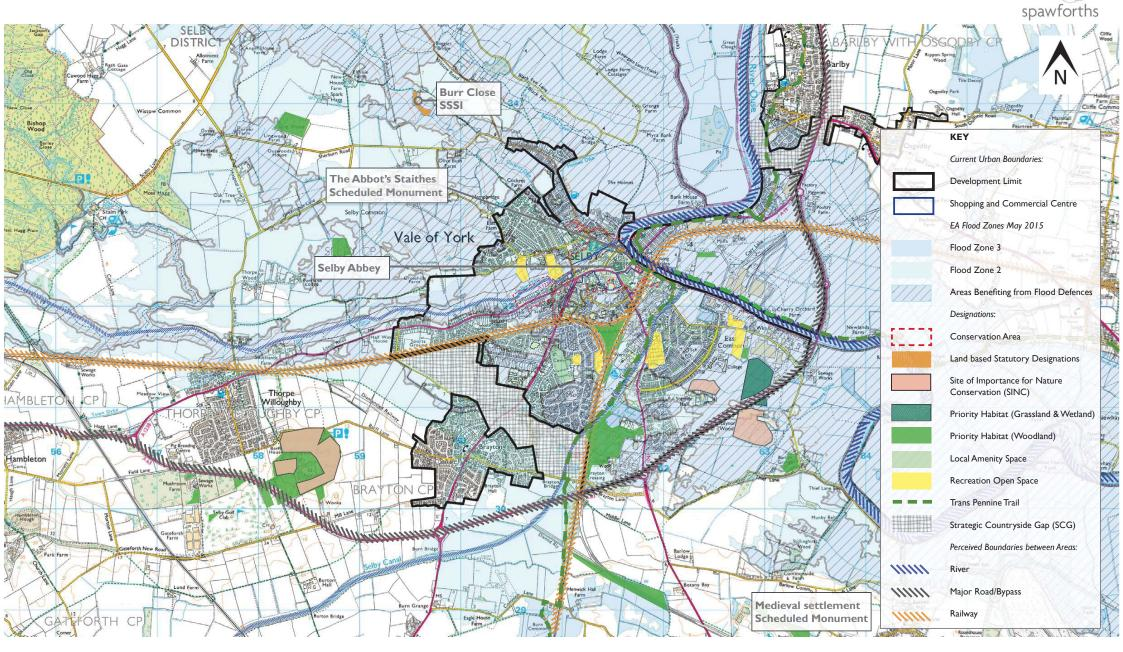
NOTES:

PRODUCED USING: Adobe Photoshop

P0-MP-SPA-P3899-5IL-1000-0005-A EX-TADCASTER BASE

ENGAGEMENT PLAN REFERENCE: SMII





SELBY MARKET TOWNS

CLIENT: Selby District Council SCALE: not to scale DATE: June 2015

STATUS: REVISION: DRAWN BY: AMS CHECKED BY: APS

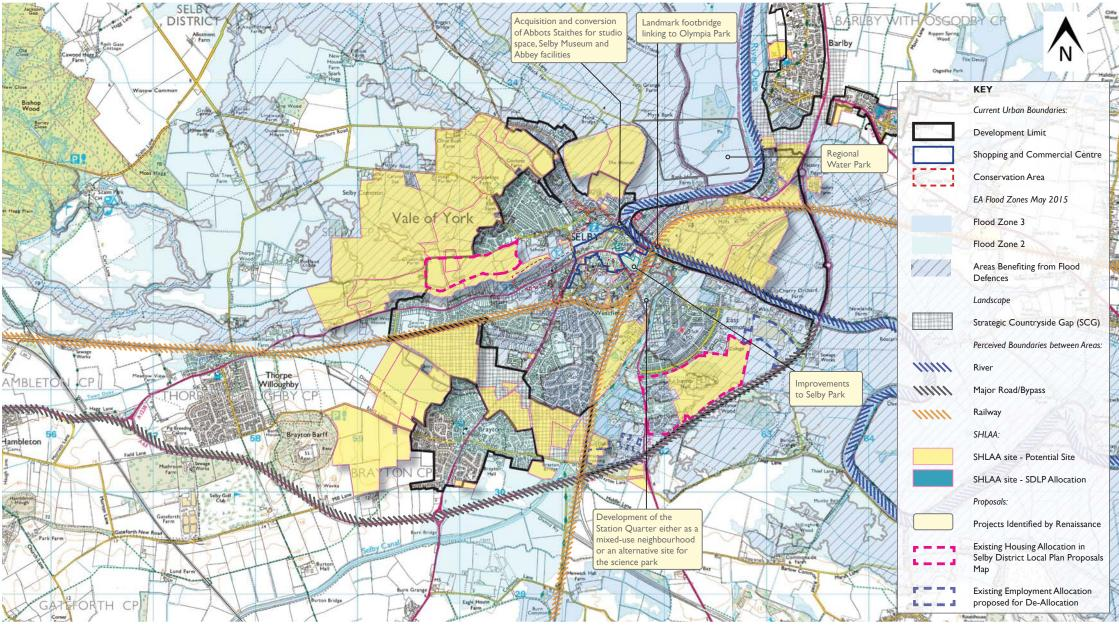
Engagemer

FILE NAME: P0-MP-SPA-P3899-5IL-1000-0008-A PSD NAME: EX-TADCASTER BASE PRODUCED USING: Adobe Photoshop NOTES:

ENGAGEMENT PLAN REFERENCE: SM14



spawforths



SELBY MARKET TOWNS | OPTIONS : SPATIAL, SELBY

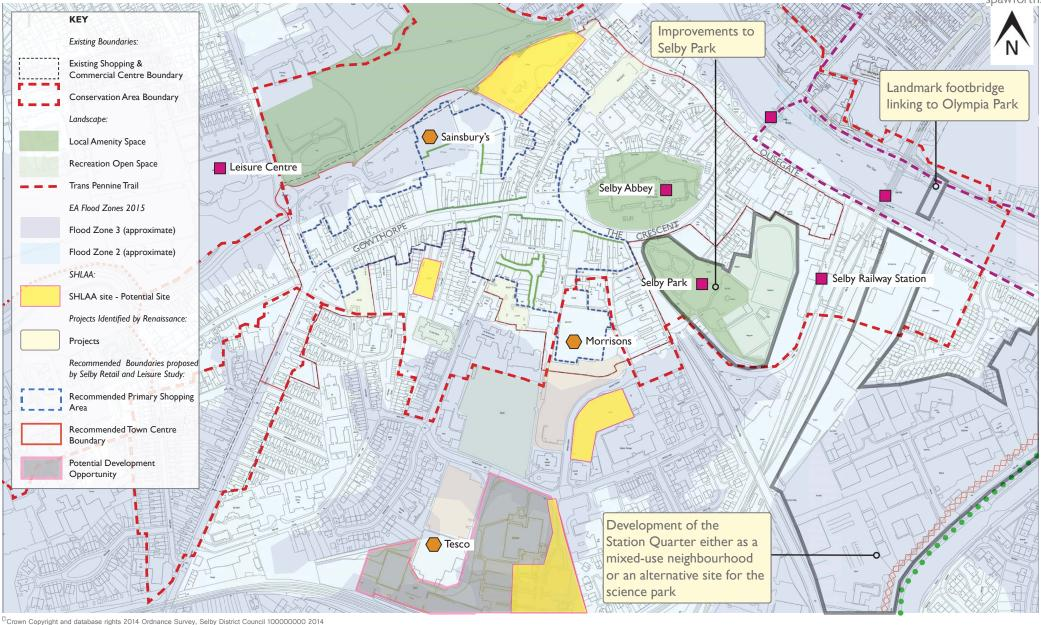
CLIENT: Selby District Council SCALE: not to scale DATE: June 2015 STATUS: REVISION: DRAWN BY: CHECKED BY: Engagement

AMS

APS

FILE NAME: P0-MP-SPA-P3899-5IL-1000-0011-A PSD NAME: EX-TADCASTER BASE PRODUCED USING: Adobe Photoshop NOTES: ENGAGEMENT PLAN REFERENCE: SMI7





SELBY MARKET TOWNS

CLIENT: Selby District Council SCALE: not to scale DATE: June 2015 STATUS: REVISION: DRAWN BY: CHECKED BY: Engagement

AMS APS OPTIONS :TOWN CENTRE, SELBY FILE NAME: PO-MP-SPA-P3899-51L-1000-0014-A PSD NAME: EX-TADCASTER BASE PRODUCED USING: Adobe Photoshop NOTES:

ENGAGEMENT PLAN REFERENCE: SM20



spawforth

spawforths KEY **Current Boundaries** Close Development Limit **Burr Close** SSSI Shopping and Commercial Centre Bish EA Flood Zones May 2015 Flood Zone 3 Flood Zone 2 **The Abbot's Staithes Scheduled Monument** Areas Benefiting from Flood Defences Bridge Farm Selby Comm Designations: Vale of York Conservation Area Land based Statutory Designations Selby Abbey Site of Importance for Nature Conservation (SINC) Priority Habitat (Grassland & Wetland) Priority Habitat (Woodland) annin the Local Amenity Space **Recreation Open Space** Thorpe Willoughby IAMBI **Trans Pennine Trail** Strategic Countryside Gap (SCG) D. Hamble Perceived Boundaries between Areas: BRA 111111 River 111111 Major Road/Bypass Railway 11111 Barlow Belly Croft Bell Medieval settlement **Scheduled Monument**

SELBY MARKET TOWNS

OPTIONS : NATURAL ENVIRONMENT & HERITAGE, SELBY

CLIENT: Selby District Council SCALE: not to scale DATE: June 2015

Ane



Engagemen AMS

APS

FILE NAME: P0-MP-SPA-P3899-5IL-1000-0008-A PSD NAME: EX-TADCASTER BASE PRODUCED USING: Adobe Photoshop NOTES:

ENGAGEMENT PLAN REFERENCE: SM23

