



Let's Talk PLANSELBY

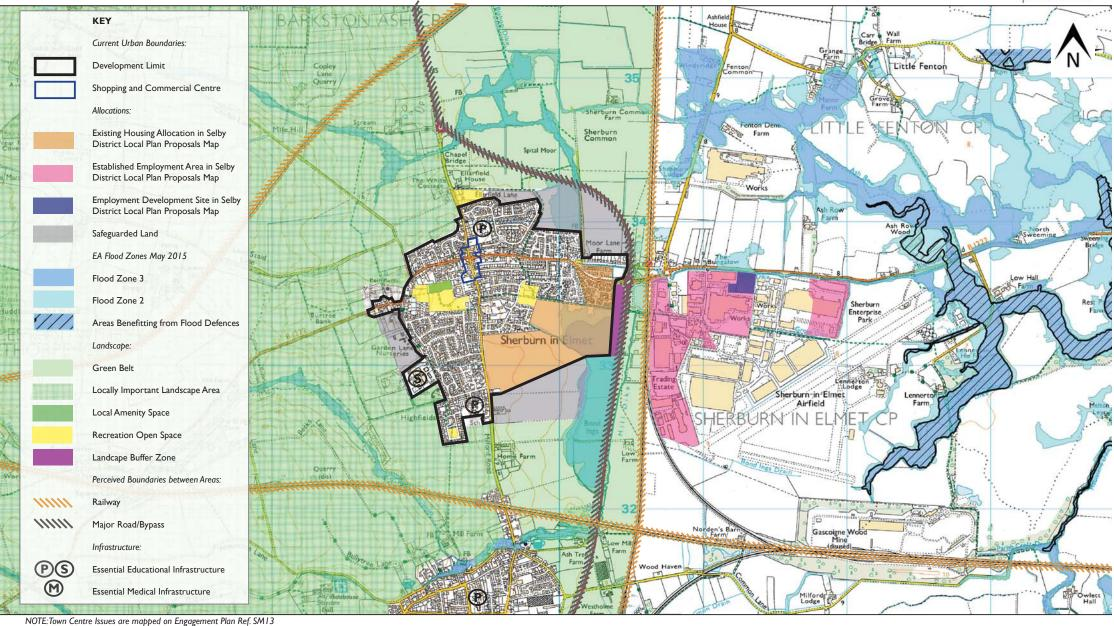
CONSTRAINTS MAPPING





SHERBURN IN ELMET





TECHNICAL ISSUES: SPATIAL, SHERBURN-IN-ELMET

CLIENT: Selby District Council SCALE: not to scale DATE: June 2015

STATUS: REVISION: DRAWN BY: CHECKED BY:

Engagement A AMS

FILE NAME: P0-MP-SPA-P3899-5IL-1000-0001-A
PSD NAME: EX-TADCASTER BASE
PRODUCED USING: Adobe Photoshop NOTES:

ENGAGEMENT PLAN REFERENCE: SMIO





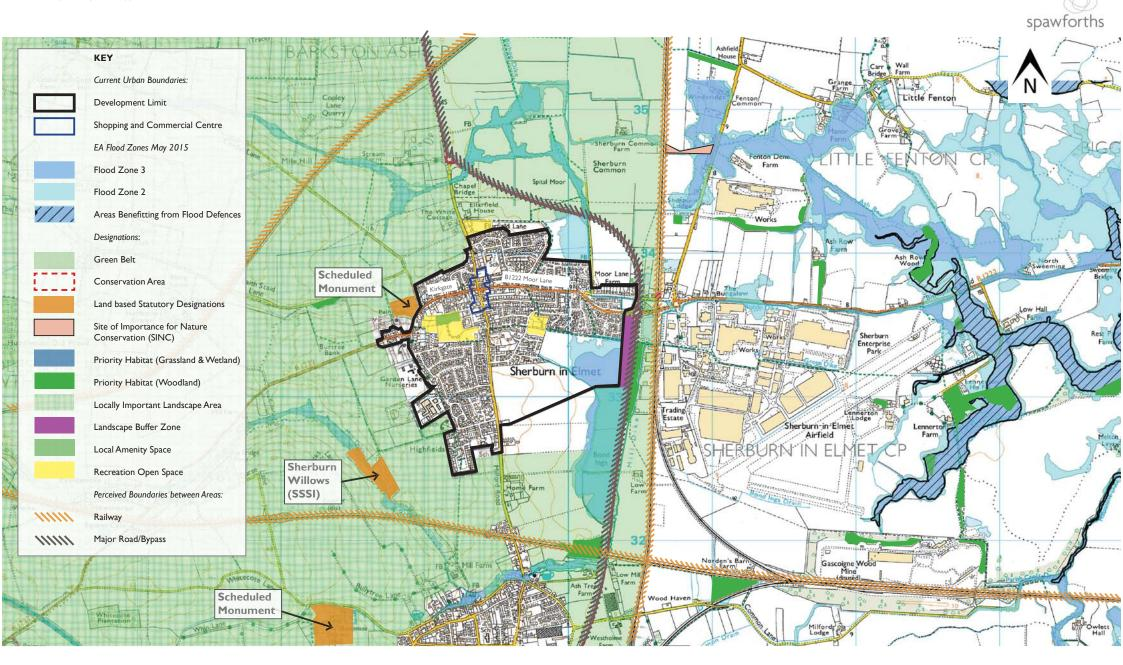


Base mapping taken from GVA Report Appendix 9 - Recommended Town Centre Boundaries

SELBY MARKET TOWNS

TECHNICAL ISSUES : TOWN CENTRE, SHERBURN-IN-ELMET





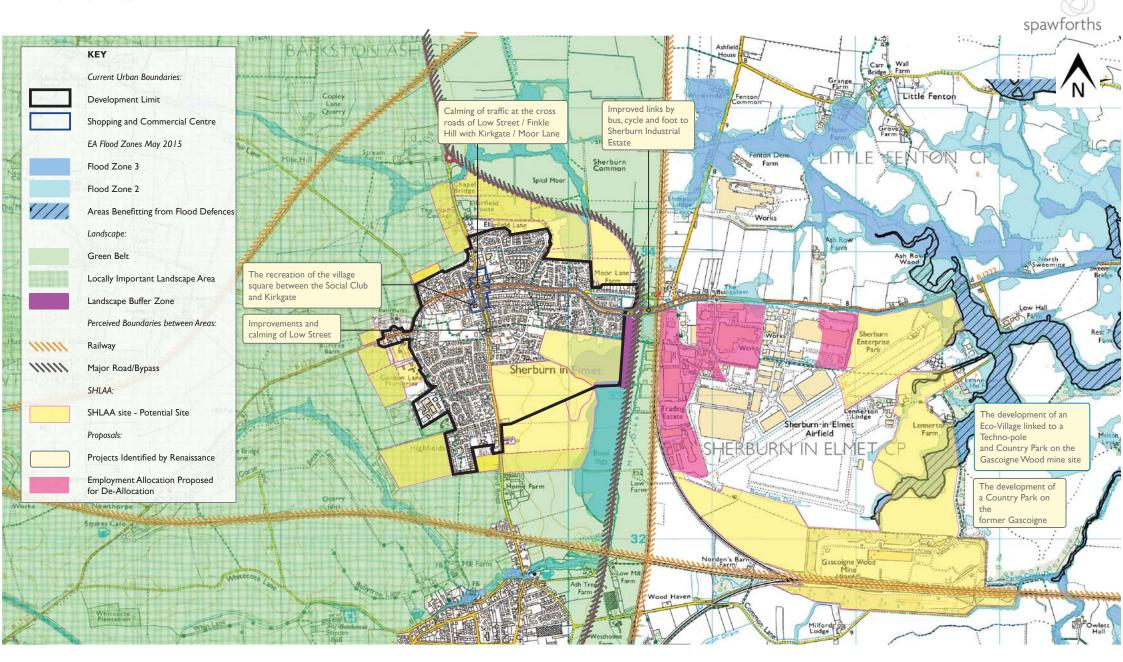
TECH. ISSUES: NATURAL ENVIRONMENT & HERITAGE, SHERBURN-IN-

CLIENT: Selby District Council SCALE: not to scale DATE: June 2015 STATUS: REVISION: DRAWN BY: CHECKED BY:

Engagement A AMS APS FILE NAME: P0-MP-SPA-P3899-5IL-1000-0007-A
PSD NAME: EX-TADCASTER BASE
PRODUCED USING: Adobe Photoshop
NOTES:







OPTIONS: SPATIAL, SHERBURN-IN-ELMET

CLIENT: Selby District Council SCALE: not to scale DATE: June 2015

STATUS: REVISION: DRAWN BY: CHECKED BY:

Engagement A AMS

FILE NAME: P0-MP-SPA-P3899-5IL-1000-0010-A
PSD NAME: EX-TADCASTER BASE
PRODUCED USING: Adobe Photoshop

ENGAGEMENT PLAN REFERENCE: SM19



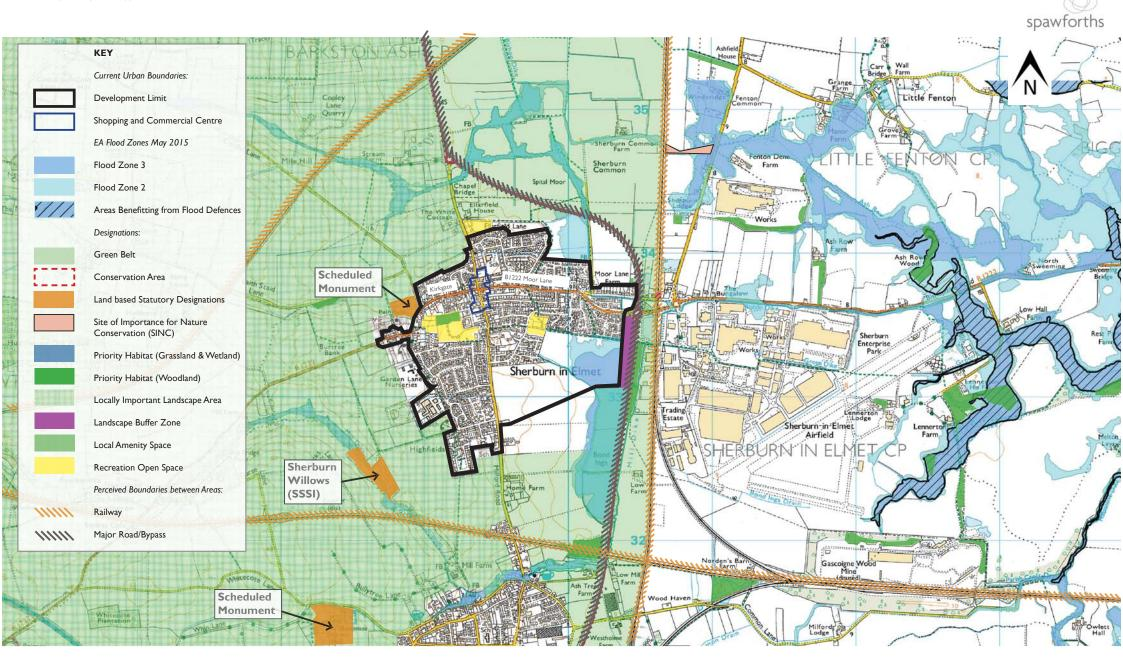


Base mapping taken from GVA Report Appendix 9 - Recommended Town Centre Boundaries

SELBY MARKET TOWNS

OPTIONS: TOWN CENTRE, SHERBURN-IN-ELMET





OPTIONS: NATURAL ENVIRONMENT & HERITAGE, SHERBURN-IN-

