

1 of 57

## Craven Local Plan Examination Schedule of Policy Map Changes

19<sup>th</sup> February 2019

Policies Map Modification Ref No.	Associated Main Modification Ref. No.	Associated Policy/Site	Description of Suggested Change and Justification	Policies Map No.
PM01	N/A	N/A	Up to date Ordnance Survey base mapping has been used for all policies maps for greater clarity.	All Policies Maps
PM02	MM7 and MM8	SP4	Amend the full plan area policies map to include red inset boxes around the additional tier five settlements of Coniston Cold, Bell Busk, Halton East, Lower Westhouse and Tosside (Inset maps 30 – 34). Include these settlements in list. To align with changes made to policy SP4 to include these settlements in tier 5 of the settlement strategy.	Full Plan Area Policies Map
PM03	N/A	ENV8	Amend the full plan area policies map to include a Source Protection Zone to the south-west of Cowling, which was omitted from the Publication Draft Policies Map in error, and include in key.	Full Plan Area Policies Map
PM04	N/A	EC4	Amend all relevant inset maps to include the notation for Key Locations for Tourism Development identified in EC4, and include in all relevant keys. This notation is to be changed from a blue 'T' in a black circle to a red triangle, in order to improve the clarity of inset maps.	All relevant Inset Maps
PM05	N/A	EC4	Amend the full plan area policies map to reflect changes to the notation for Key Locations for Tourism Development, which is to be changed from a blue 'T' in a black circle to a red triangle. Include this notation at Skipton, Gargrave and Embsay. Alter key.	Full Plan Area Policies Map
PM06	ММЗ	SP1 / EC2	Amend all relevant inset maps to update housing commitments, i.e. take completions off and add new commitments, in accordance with the latest Housing Trajectory.	All relevant Inset Maps
PM07	N/A	ENV2	Amend all relevant inset maps to include Listed Buildings, and include in all relevant keys, for greater clarity to users.	All relevant Inset Maps

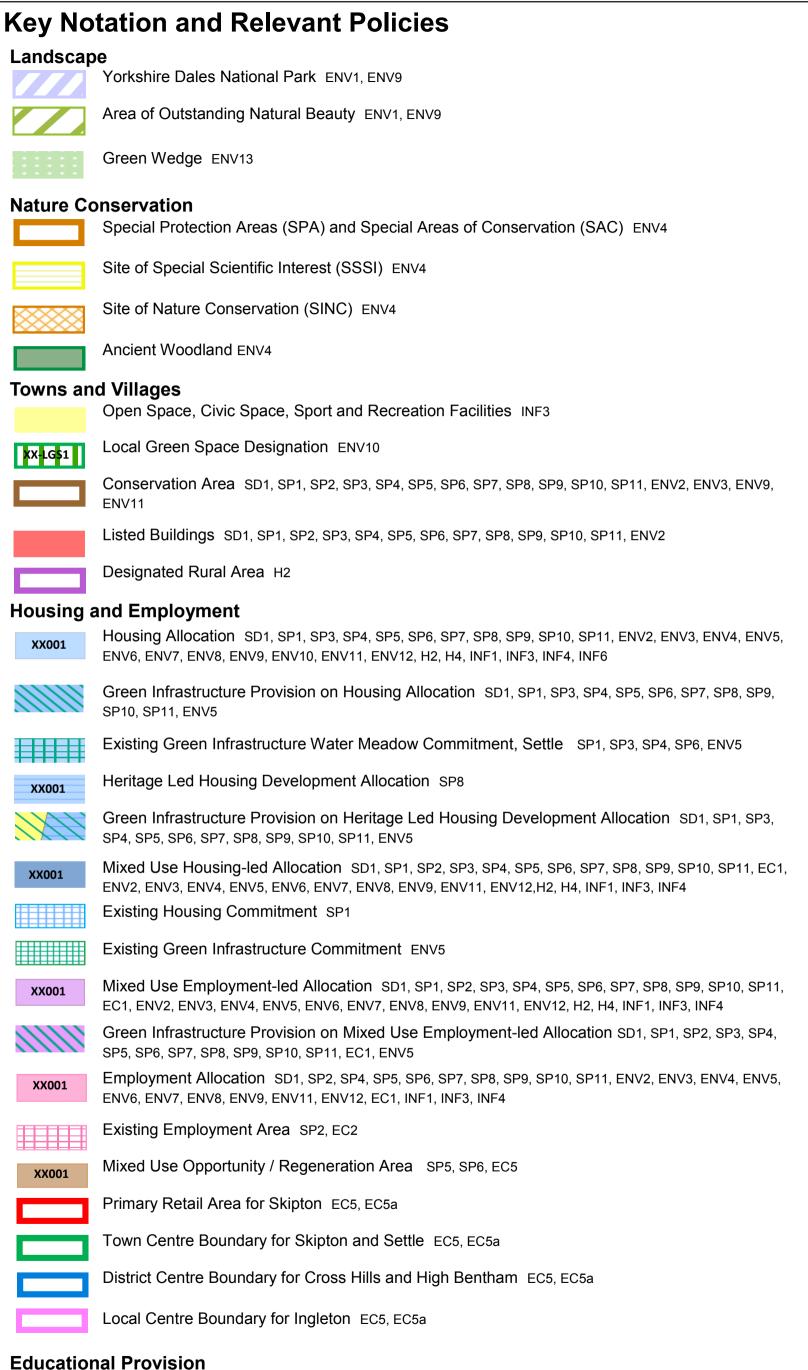
Policies Map Modification Ref No.	Associated Main Modification Ref. No.	Associated Policy/Site	Description of Suggested Change and Justification	Policies Map No.
PM08	MM81	ENV5	Alter green infrastructure on all relevant allocated sites from green hatching to more indicative thin green diagonal lines over whole site, as recommended by Inspector at the examination hearing sessions, and alter all relevant keys.	All relevant Inset Maps
PM09	N/A	ENV10	Alter all Local Green Space Designations from green wash to green vertical stripes, for greater clarity where differing colour washes overlap. Alter all relevant keys.	All relevant Inset Maps
PM10	MM14	SP5 Site SK058	Amend inset map to reflect the modified site allocation area for SK058, as indicated by the site owner prior to the examination hearing sessions.	Inset Maps 1 & 3
PM11	N/A	EC5	Key: alter the title 'Primary Shopping Area' to 'Primary Retail Area' to align with wording in policy EC5.	Inset Maps 1 & 3
PM12	MM87	ENV10 Site SK- LGS64	Amend inset map to exclude SK-LGS64, as recommended by Inspector following the examination hearing sessions.	Inset Maps 1 & 3
PM13	MM52	SP8 Site SC085	Amend inset map to add green infrastructure thin green diagonal lines over blue and yellow (INF3) areas of the site. Amend key to read "Heritage-Led Housing Development". All changes are to ensure greater clarity for the site allocation.	Inset Map 2
PM14	N/A	ENV13	Alter all Green Wedges from horizontal green stripes to green wash with white dots, for clarity against overlapping LGS sites at Kildwick. Alter all relevant keys. Re-draw Green Wedge boundary to exclude committed site at Land at Ling Haw Hill, Brow Top, Cononley Road, Glusburn.	Inset Maps 2 & 5

Policies Map Modification Ref No.	Associated Main Modification Ref. No.	Associated Policy/Site	Description of Suggested Change and Justification	Policies Map No.
PM15	MM109	EC5	Amend inset maps to include 'District Centre' boundaries for Cross Hills and High Bentham, and include in keys (dark blue boundary), to align with wording in policy EC5.	Inset Maps 2 & 5
PM16	MM30	SP6 Site SG021,66,80	Amend site boundary to exclude access road to B6480 and green infrastructure surrounding access road, as recommended by Inspector at the examination hearing sessions.	Inset Map 4
PM17	MM39	SP6 Site SG064	Amend site to include indicative green infrastructure thin green diagonal lines over whole site, and alter key to include green infrastructure lines on mixed use employment-led allocation, as recommended by Inspector at the examination hearing sessions.	Inset Map 4
PM18	N/A	INF3	Amend INF3 site (ref. AS43) at Lord's Playing Field, Giggleswick, to exclude the area covering Lord's Close housing estate, as noted in a representation to the Publication Draft Local Plan as an error on the draft Policies Map.	Inset Map 4
PM19	N/A	INF3	Amend INF3 site (ref. AS43) at Lord's Playing Field, Giggleswick, to exclude the northern strip of the site, as per representation from site owner to the Publication Draft Local Plan.	Inset Map 4
PM20	MM46	SP7 Site HB036	Amend inset map to exclude HB036, as site was withdrawn by the owner immediately prior to the examination hearing sessions.	Inset Map 5
PM21	MM109	EC5	Amend inset map to include 'Local Centre' boundary for Ingleton, and include in key (pink boundary), to align with wording in policy EC5.	Inset Map 6
PM22	N/A	ENV4	Amend inset map to include symbol for Scheduled Ancient Monument, which was omitted from the Publication Draft Policies Map in error.	Inset Map 7

Policies Map Modification Ref No.	Associated Main Modification Ref. No.	Associated Policy/Site	Description of Suggested Change and Justification	Policies Map No.
PM23	MM87	ENV10 Site HE- LGS1	Amend inset map to exclude HE-LGS1, as recommended by Inspector following the examination hearing sessions.	Inset Map 13
PM24	MM87	ENV10 Sites HE-LGS7	Amend inset map to include HE-LGS7, as a potential replacement for HE-LGS1.	Inset Map 13
PM25	MM105	EC4B	Amend inset map to show the Tourism Development Commitment as a red dotted line corresponding to the boundary of the outline planning permission. Replace the grey wash with grey hatch and rename 'Approved Operational Development'. Alter key. To align with changes made to policy EC4B.	Inset Map 13
PM26	N/A	INF3	Amend INF3 site (ref. OS12) at Beech House, Thornton in Craven to exclude land in private ownership, as per representation from site owner to the Publication Draft Local Plan.	Inset Map 18
PM27	N/A	ENV8	Amend inset map to include the Source Protection Zone at Broughton, which was omitted from the Publication Draft Policies Map in error, and include in key.	Inset Map 19
PM28	MM7	SP4	Amend inset map to include Broughton Village. To align with changes made to policy SP4 to include this settlement in tier 5 of the settlement strategy.	Inset Map 19
PM29	N/A	ENV4	Amend inset map to include symbol for Scheduled Ancient Monument, which was omitted from the Publication Draft Policies Map in error.	Inset Map 26

Policies Map Modification Ref No.	Associated Main Modification Ref. No.	Associated Policy/Site	Description of Suggested Change and Justification	Policies Map No.
PM30	MM7	SP4	Amend inset map to include Kildwick Grange, to align with changes made to policy SP4 to include this settlement in tier 5 of the settlement strategy.	Inset Map 26
PM31	N/A	ENV4	Amend inset map to include symbol for Scheduled Ancient Monument, which was omitted from the Publication Draft Policies Map in error.	Inset Map 28
PM32	MM7	SP4	Add new inset maps for additional tier 5 settlements, i.e. Coniston Cold, Bell Busk, Halton East, Lower Westhouse, and Tosside. To align with changes made to policy SP4 to include these settlements in tier 5 of the settlement strategy.	New Inset Maps 30 - 34

#### Craven Local Plan Policies Map Master Key (After Proposed Modifications)





Primary School Provision INF6



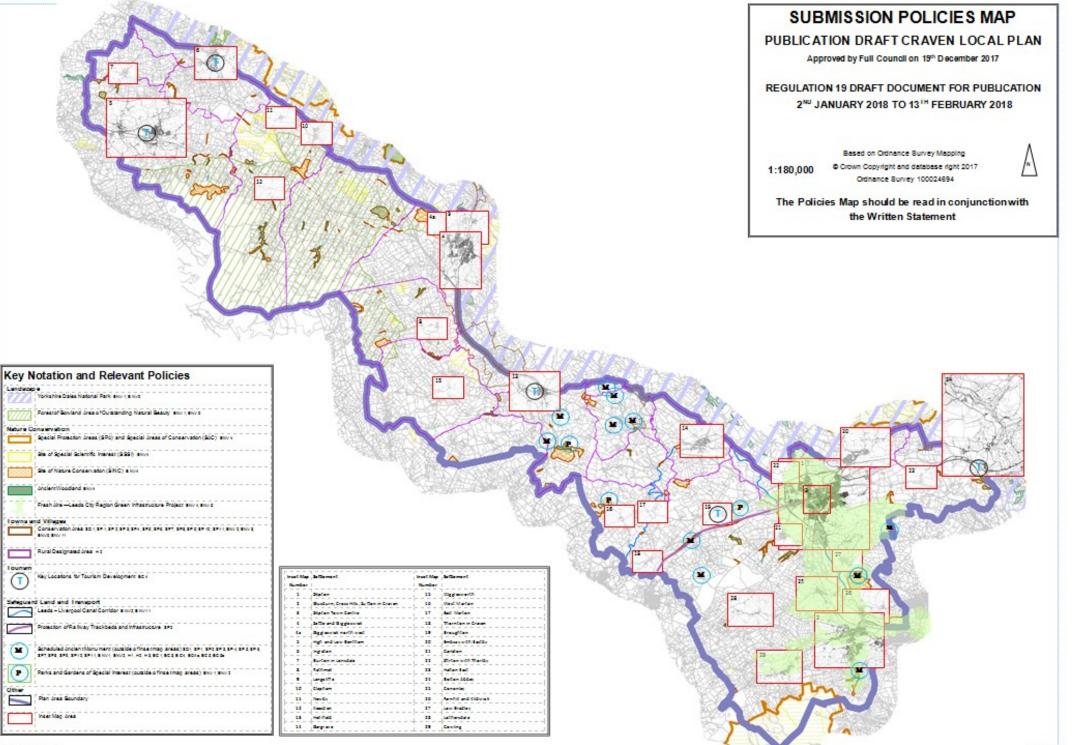
Primary School Provision (new primary school to be provided on 1.8ha of the total site area, SK089, SK090) & (extension to school to be provided on 0.3 ha on the eastern part of the site, HB038) INF6

Key Notation and Relevant Policies (Continued)				
Tourism				
$\nabla$	Key Locations for Tourism Development EC4			
1771	Tourism Development Commitment EC4			
	Approved Operational Development EC4			
	Core Visitor Area (Tourism-Led, Mixed-Use Development Opportunity Site at Bolton Abbey) EC4a			
	General locations for development within the Core Visitor Area at Bolton Abbey EC4a			
Safeguar	d Land and Transport			
	Leeds – Liverpool Canal Corridor ENV2, ENV11			
	Protection of Railway Trackbeds and Infrastructure SP2			
	Site of Cross Hills Railway Station SP2			
M	Scheduled Ancient Monument SD1, SP1, SP2, SP3, SP4, SP5, SP6, SP7, SP8, SP9, SP10, SP11, ENV1, ENV2, H1, H2, H3, EC1, EC3, EC4, EC4a, EC5, EC5a			
Р	Parks and Gardens of Special Interest ENV1, ENV2			
	Source Protection Zone ENV8			
Other				
	Plan Area Boundary			
	Inset Map Area			



# Craven Local Plan Examination Changes to the Policies Map Before and After Maps

19th February 2019



Landscep e

Nature Conservation

I owns and Villages

lound

T

Salegue

0

-

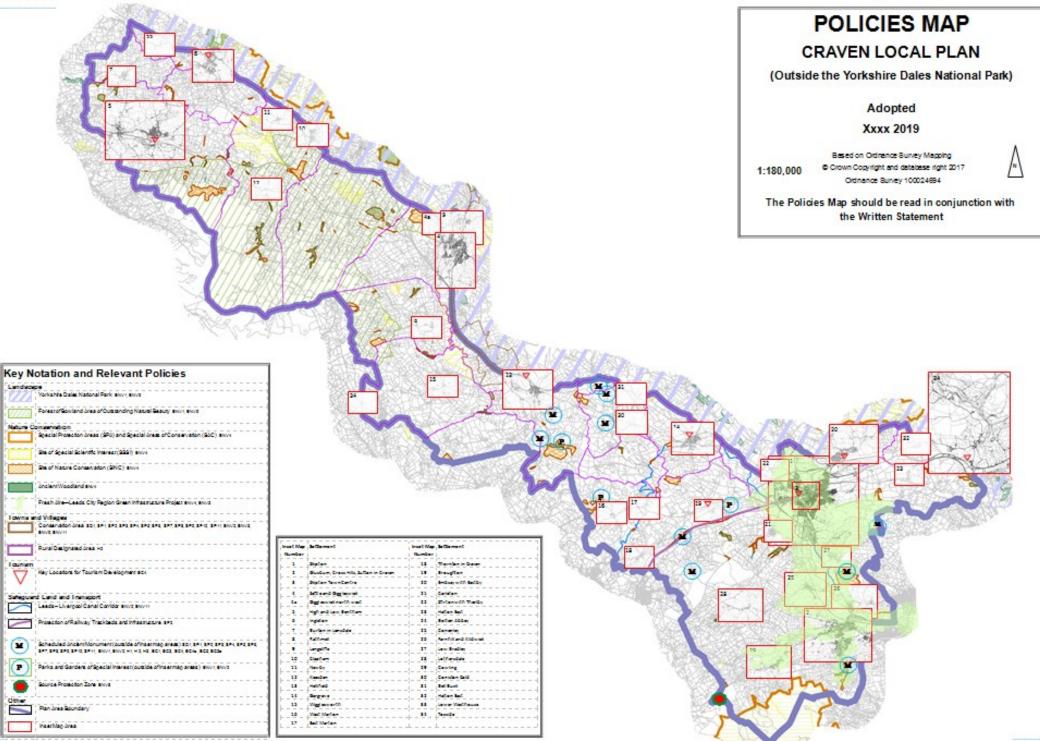
1

P

Plan área Boundary

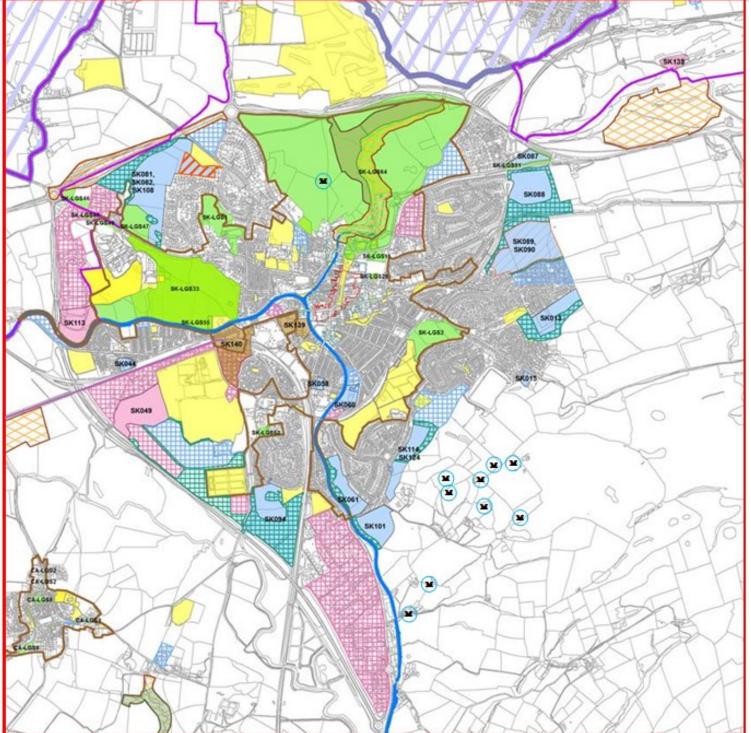
Inser Map öres

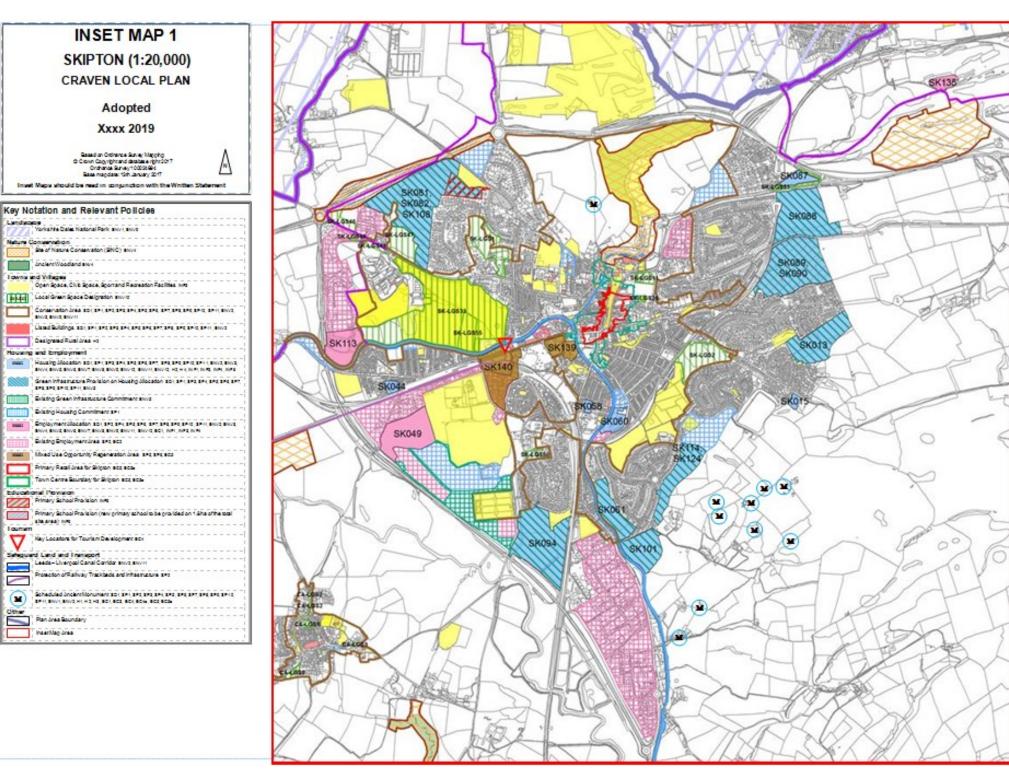
C14haa



F







204202

304841

///

I cunam

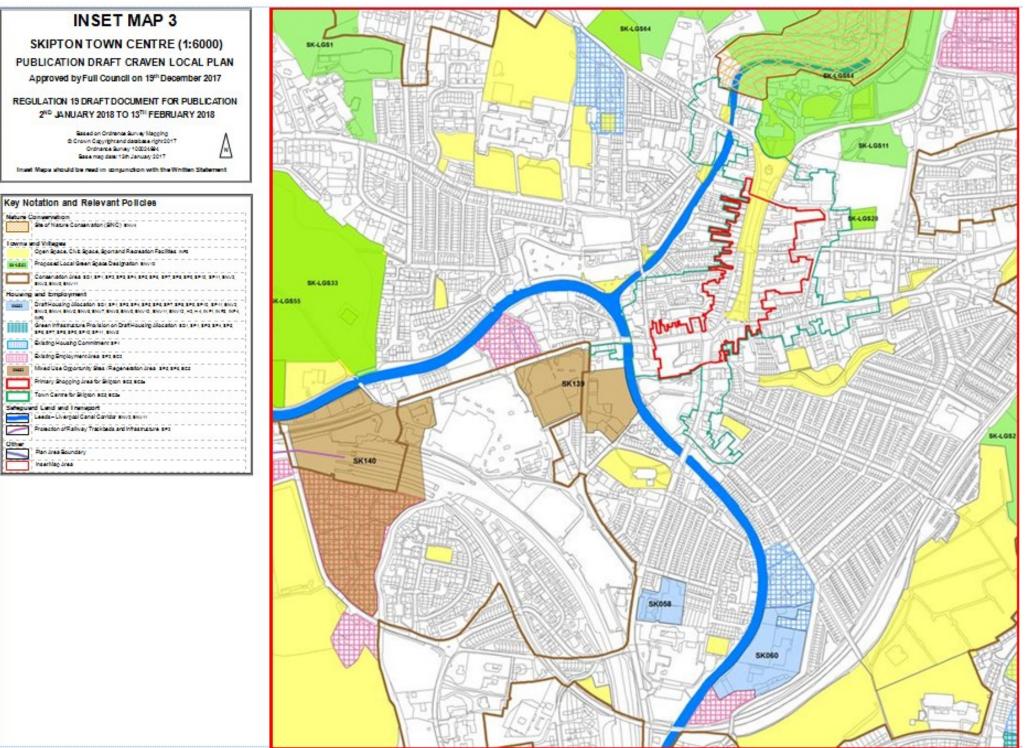
Δ

-

()

Other

-

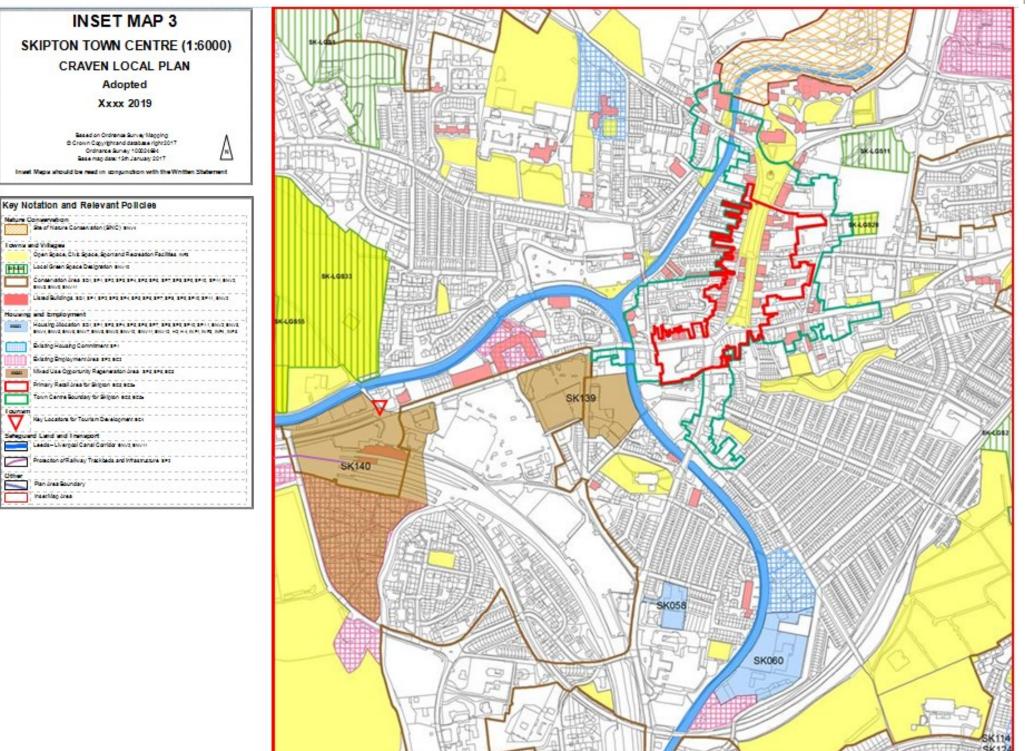


MARKET.

\_

Other

-



Adopted

Nature Conservation

Lowns and Villages

Housing and Employment

- 100221

-

Othe

Sec.

She of Nature Conservation (SNC) anve

Local Green Space Designation and re

Existing Housing Commitment set Existing Employment dres and acc

Primary Real breator Skipton accases Town Centre Boundary for Skipton act acta-

Key Locators for Tourism Development act

Leeds-Livergool Canal Carridor axvo axvor

d Land and Insupport

Plan área Soundary

insertilap ones

#### SK058: Whittaker's Chocolate Factory Site, Skipton Submission Draft Local Plan March 2018



#### SK058: Whittaker's Chocolate Factory Site, Skipton Proposed Amendment to the Policies Map for Adoption



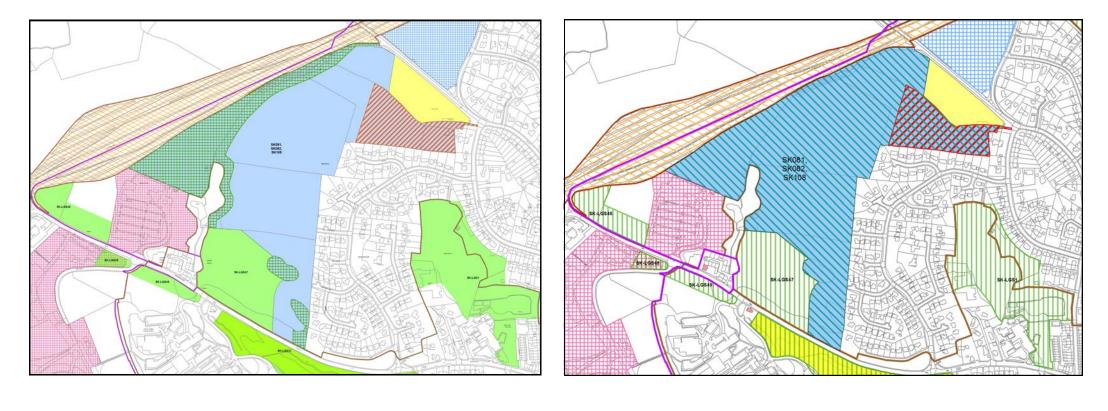
SK081, SK0892, SK108: Land north of Gargrave Road and west of Park Wood Drive and Stirtonber, Skipton

Submission Draft Local Plan March 2018

SK081, SK0892, SK108: Land north of Gargrave Road and west of Park Wood Drive and Stirtonber, Skipton

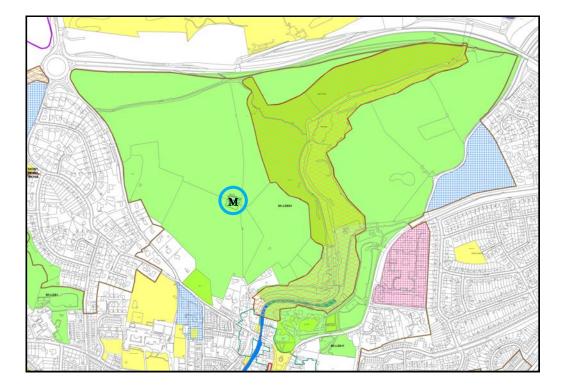
Proposed Amendment to the Policies Map for Adoption

9



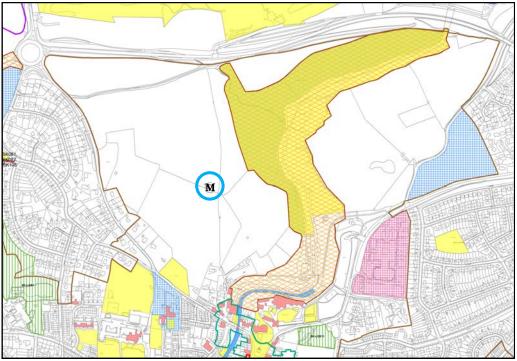
SK-LGS64: Land to north of Skipton, bounded to the north by Skipton Bypass, to the east by Embsay Road and The Bailey and to the west by Grassington Road, Skipton

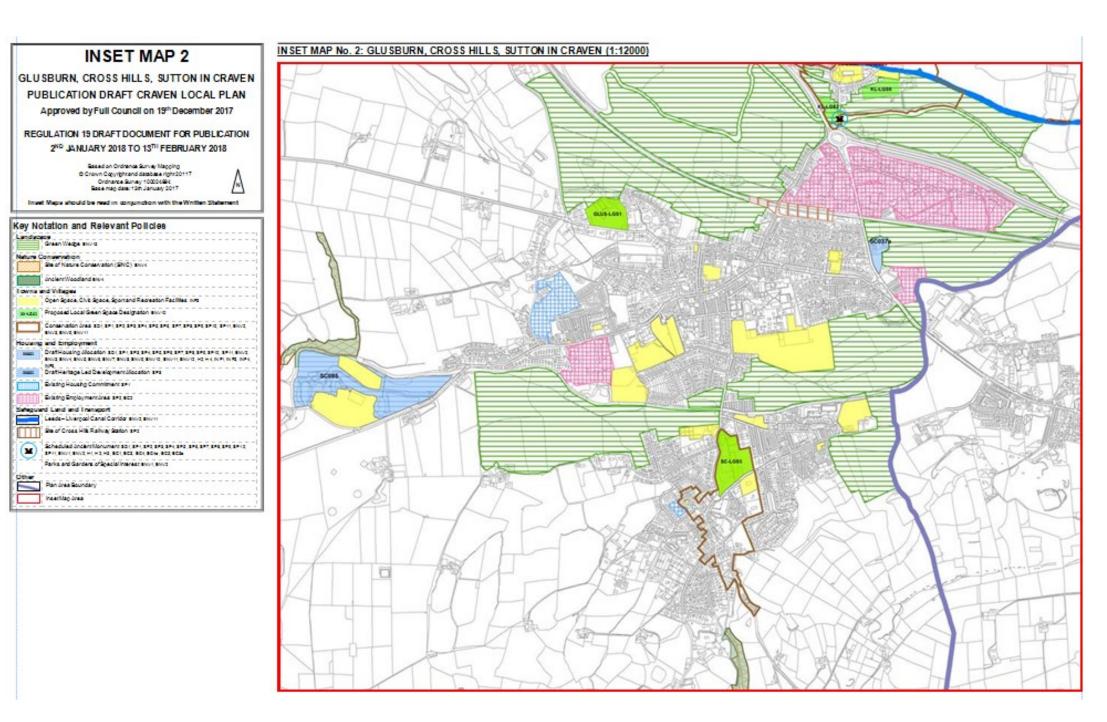
Submission Draft Local Plan March 2018

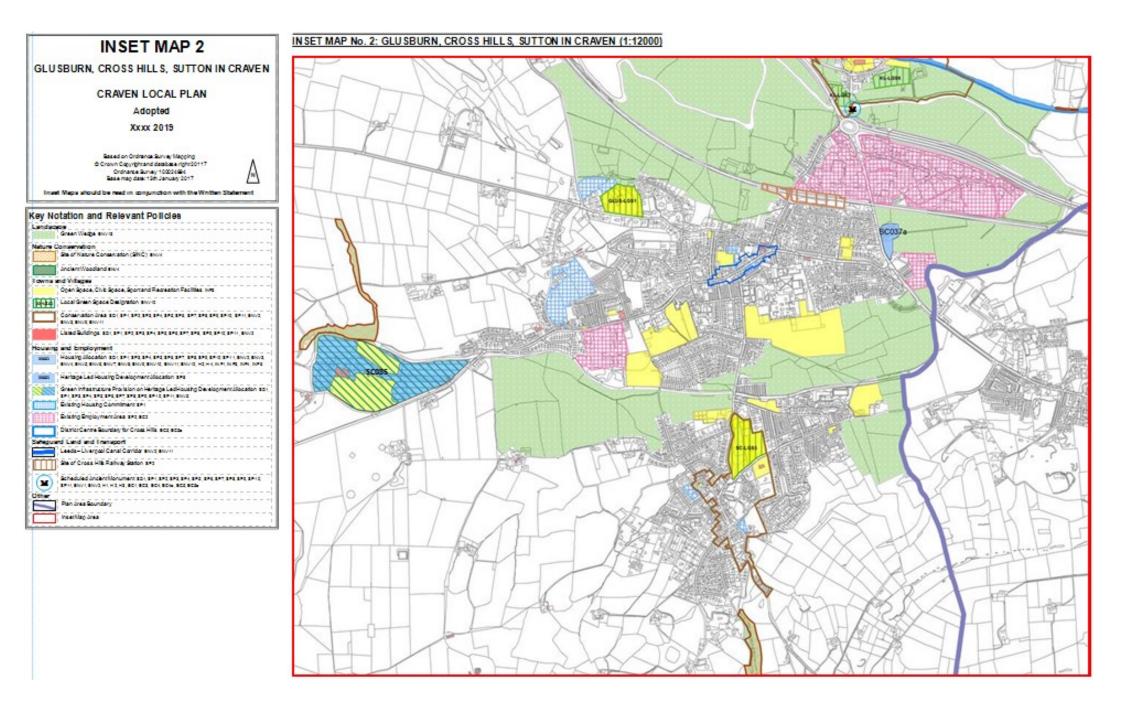


Deletion of SK-LGS64: Land to north of Skipton, bounded to the north by Skipton Bypass, to the east by Embsay Road and The Bailey and to the west by Grassington Road, Skipton

Proposed Amendment to the Policies Map for Adoption







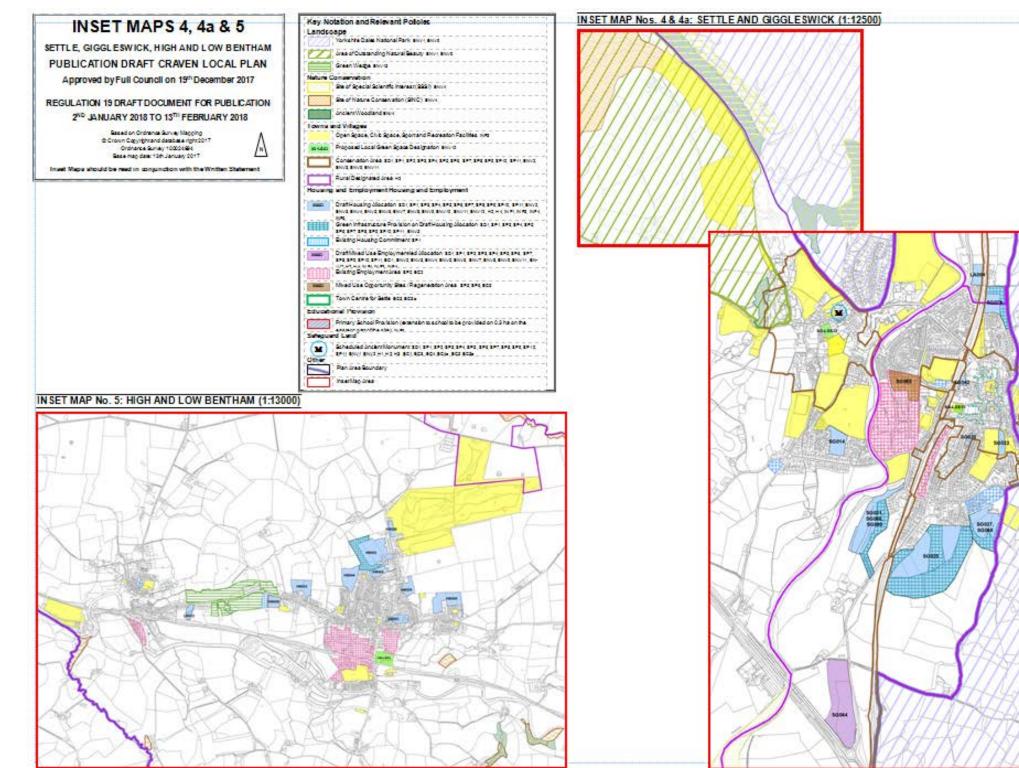
12

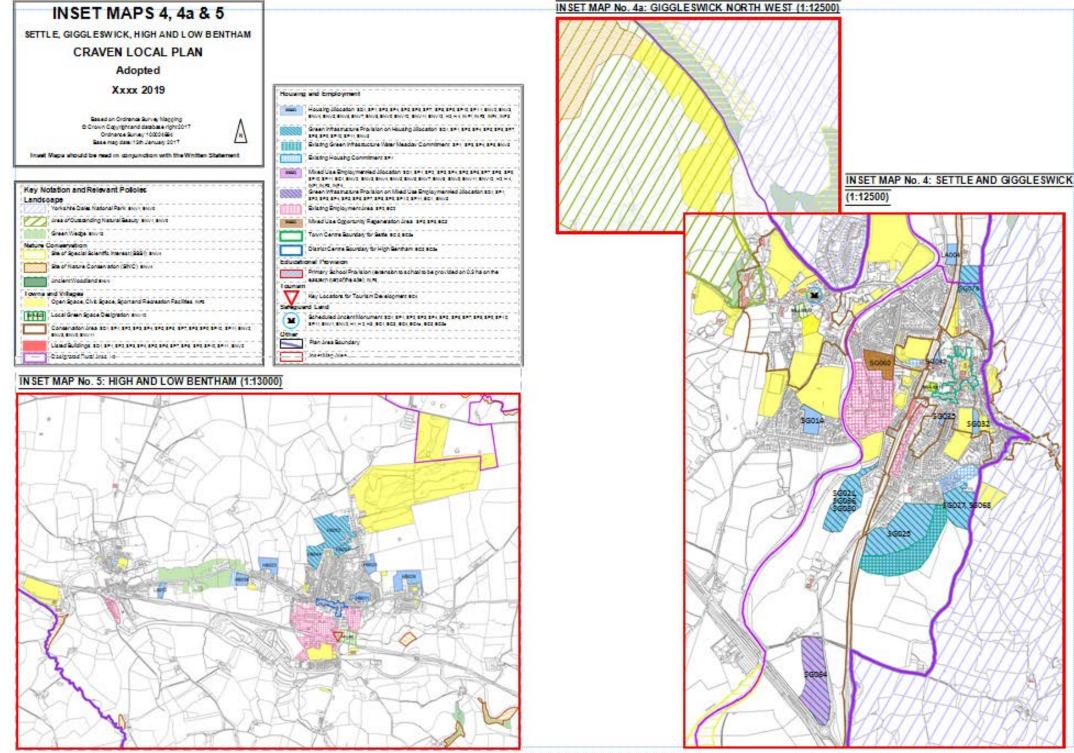
#### SC085: Land at Malsis, Glusburn Submission Draft Local Plan March 2018



#### SC085: Land at Malsis, Glusburn

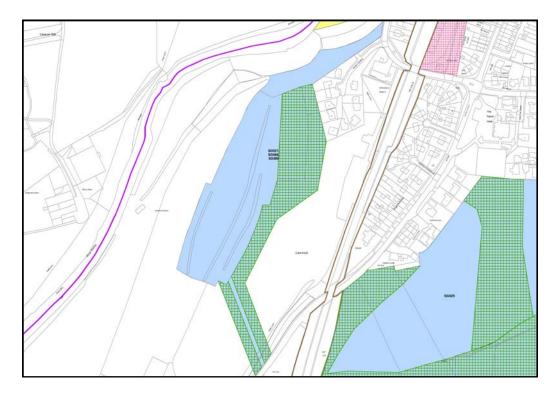
Proposed Amendment to the Policies Map for Adoption





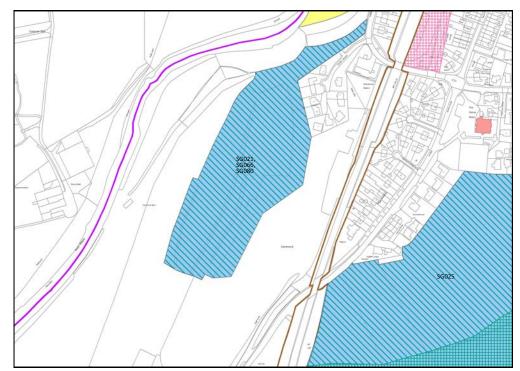
SG021, SG066, SG080: Land to the north-west and south-west of Penny Green, Settle

Submission Draft Local Plan March 2018



SG021, SG066, SG080: Land to the north-west and south-west of Penny Green, Settle

Proposed Amendment to the Policies Map for Adoption



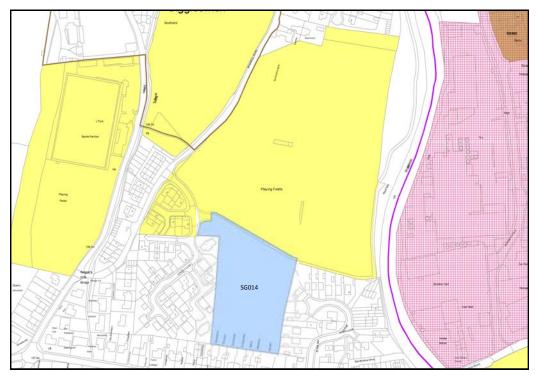
SG064: Land south of Runley Bridge Farm and west of B6480, Settle Submission Draft Local Plan March 2018



SG064: Land south of Runley Bridge Farm and west of B6480, Settle Proposed Amendment to the Policies Map for Adoption

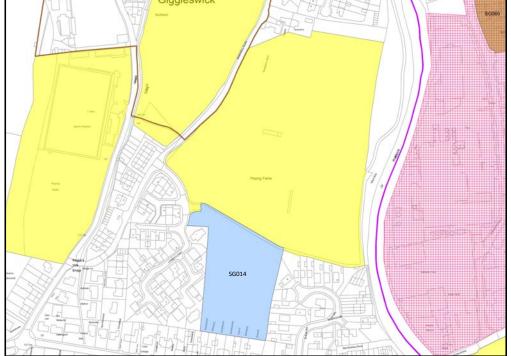


#### INF3: Lord's Playing Field, Giggleswick Submission Draft Local Plan March 2018



#### INF3: Lord's Playing Field, Giggleswick

Proposed Amendment to the Policies Map for Adoption



#### HB036:Land to the east of Robin Lane, High Bentham Submission Draft Local Plan March 2018



Deletion of HB036:Land to the east of Robin Lane, High Bentham Proposed Amendment to the Policies Map for Adoption

Mast

FI Sub Sta

125.5m

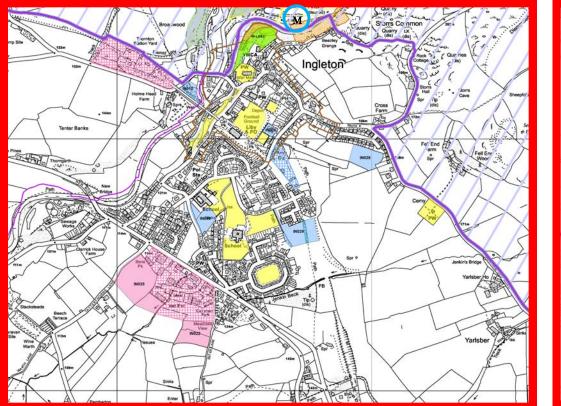
HEAD BROW

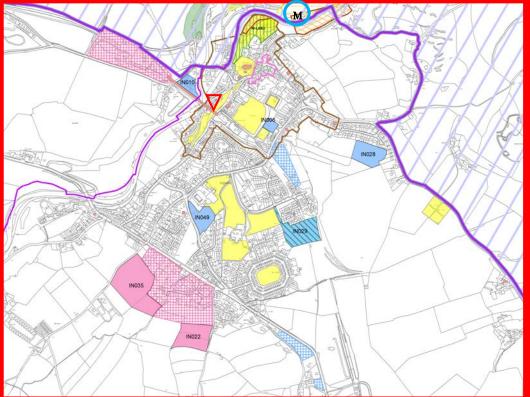
8

18



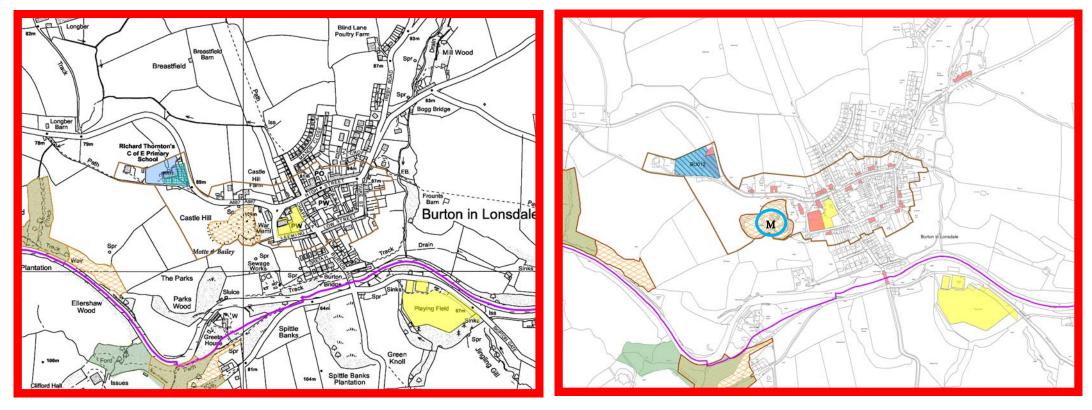
## **INSET MAP No. 6: INGLETON (1:7500)**





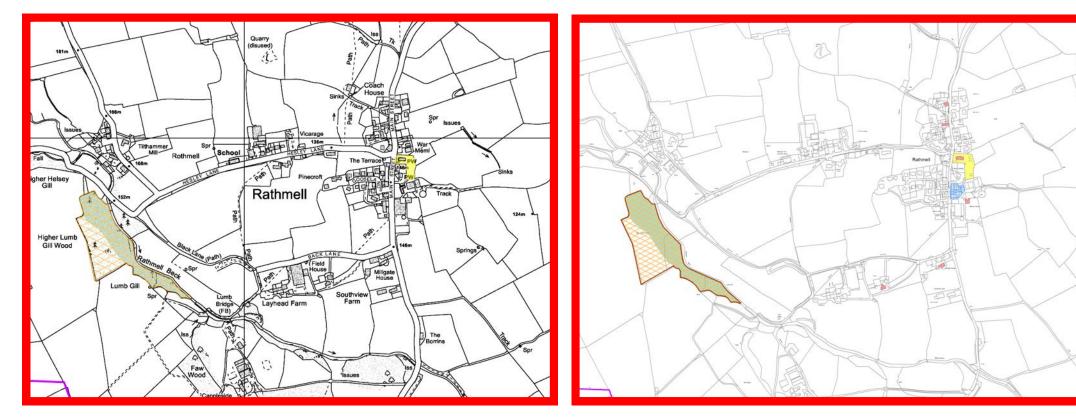
Proposed Amendments to the Policies Map for Adoption

## **INSET MAP No. 7: BURTON IN LONSDALE (1:5000)**



Proposed Amendments to the Policies Map for Adoption

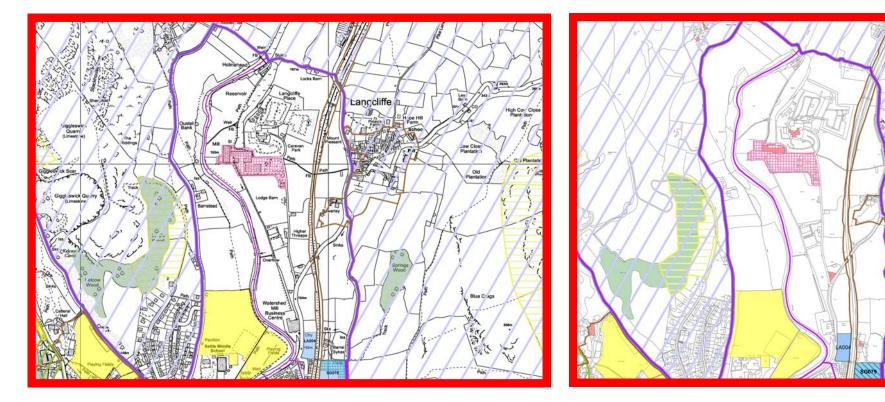
## **INSET MAP No. 8: RATHMELL (1:5000)**



Submission Draft Local Plan 2018

Proposed Amendments to the Policies Map for Adoption

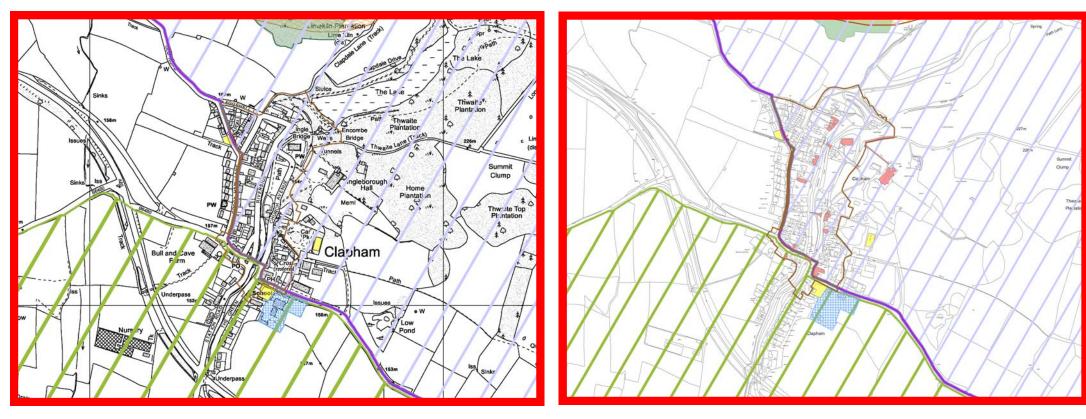
### **INSET MAP No. 9: LANGCLIFFE (1:7500)**



Submission Draft Local Plan 2018

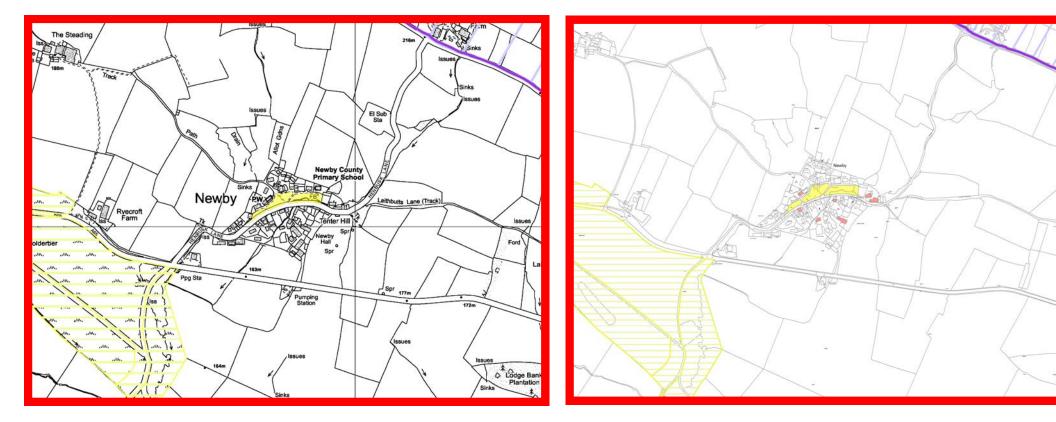
Proposed Amendments to the Policies Map for Adoption

## INSET MAP No. 10: CLAPHAM (1:5000)



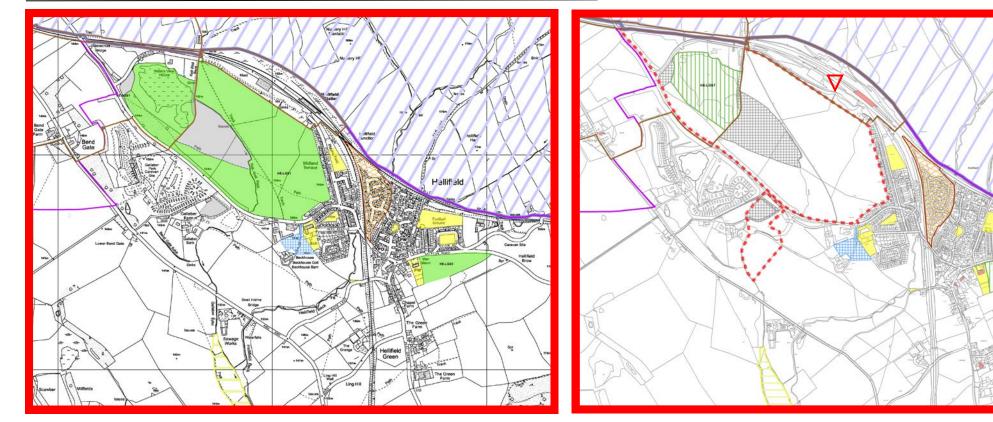
Proposed Amendments to the Policies Map for Adoption

## **INSET MAP No. 11: NEWBY (1:5000)**



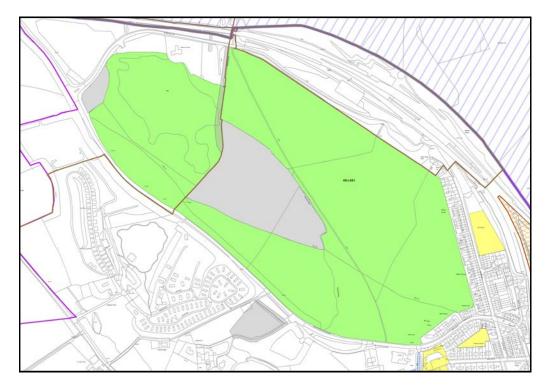
Proposed Amendments to the Policies Map for Adoption

## INSET MAP No. 13: HELLIFIELD (1:8500)

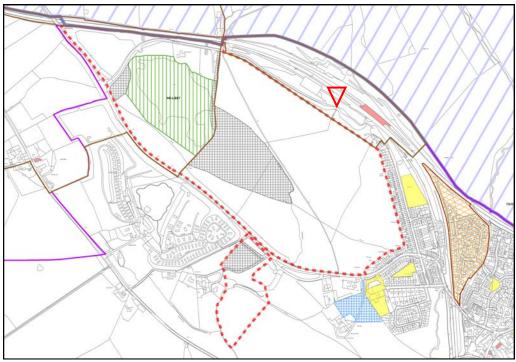


Proposed Amendments to the Policies Map for Adoption

HE-LGS1: Hellifield Flashes EC4: Tourism Development Commitment Submission Draft Local Plan March 2018

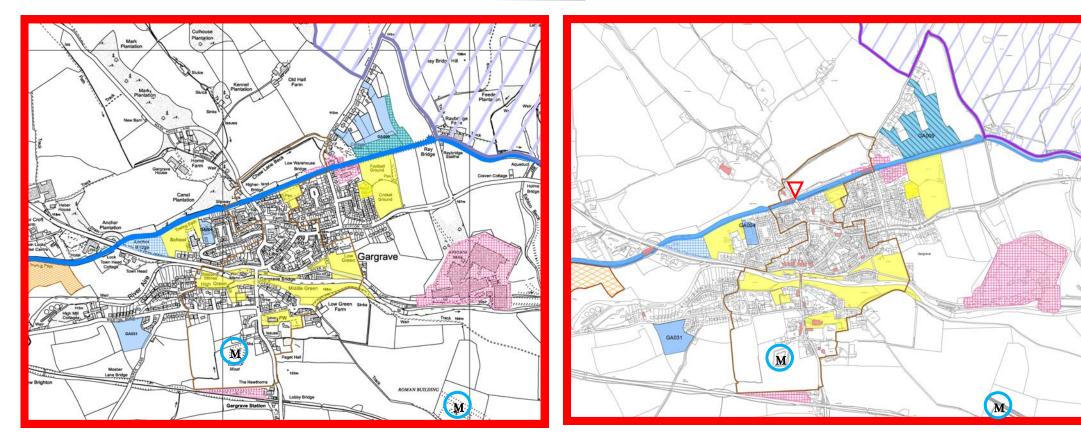


HE-LGS7: Gallaber Pond, Hellifield EC4: Tourism Development Commitment Proposed Amendment to the Policies Map for Adoption



27

## **INSET MAP No. 14: GARGRAVE (1:7500)**



Proposed Amendments to the Policies Map for Adoption

### **INSET MAP No. 15: WIGGLESWORTH (1:5000)**



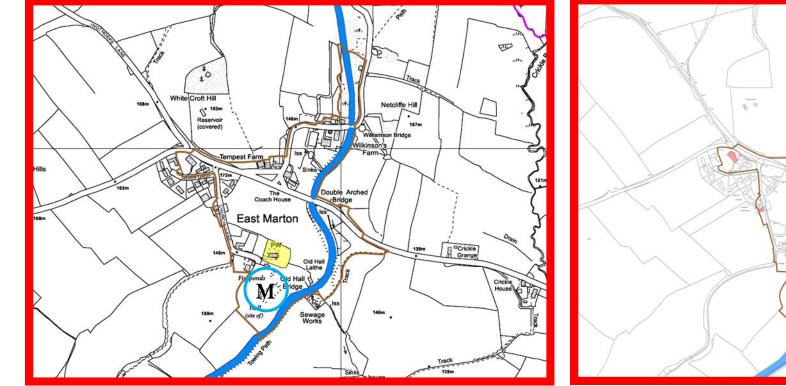
Proposed Amendments to the Policies Map for Adoption

## **INSET MAP No. 16: WEST MARTON (1:5000)**



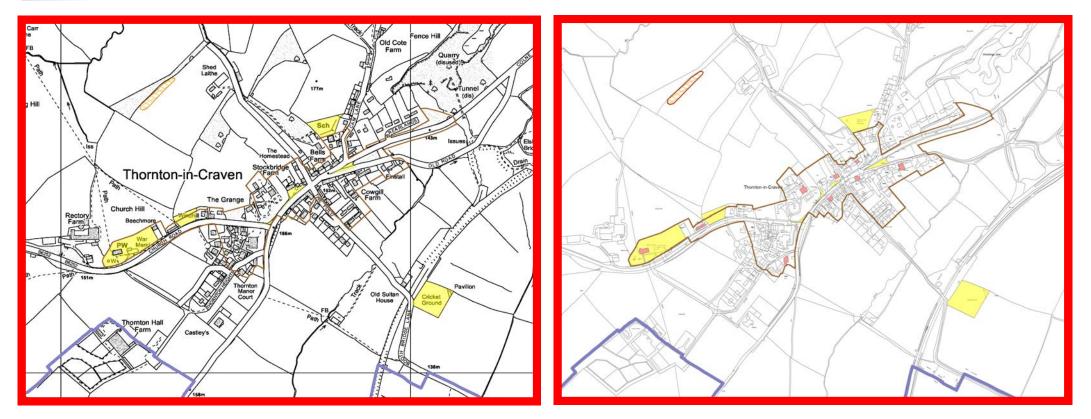
Proposed Amendments to the Policies Map for Adoption

# **INSET MAP No. 17: EAST MARTON (1:5000)**



Proposed Amendments to the Policies Map for Adoption

# **INSET MAP No. 18: THORNTON IN CRAVEN (1:5000)**

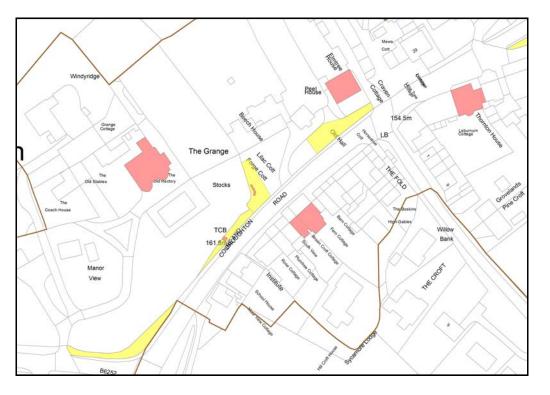


Proposed Amendments to the Policies Map for Adoption

#### INF3: Land to the south of Beech House, Thornton in Craven Submission Draft Local Plan March 2018

Windyindge Windyi

INF3: Land to the south of Beech House, Thornton in Craven Proposed Amendment to the Policies Map for Adoption

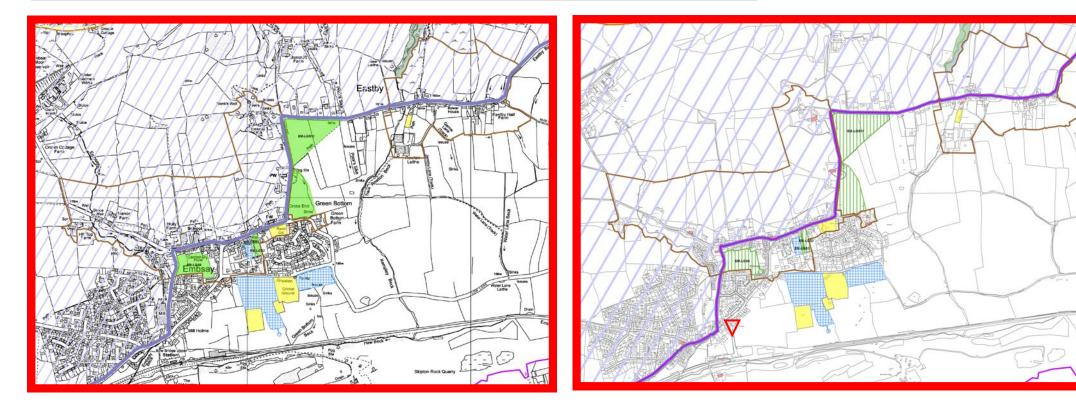


## **INSET MAP No. 19: BROUGHTON (1:5000)**



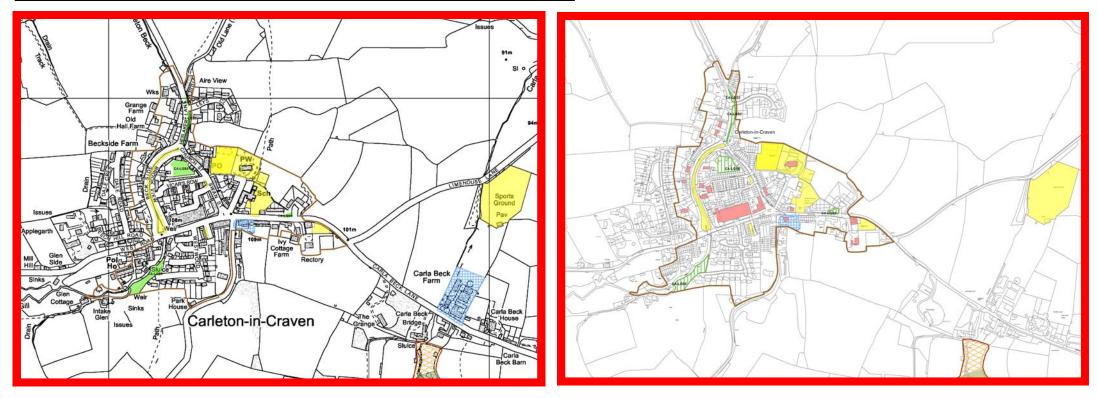
Proposed Amendments to the Policies Map for Adoption

# **INSET MAP No. 20: EMBSAY WITH EASTBY (1:8500)**



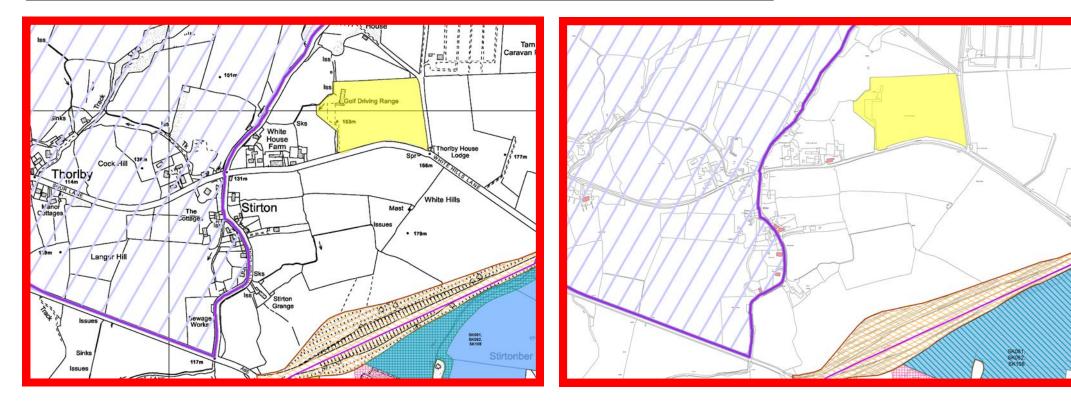
Proposed Amendments to the Policies Map for Adoption

# INSET MAP No. 21: CARLETON (1:5000)



Proposed Amendments to the Policies Map for Adoption

### **INSET MAP No. 22: STIRTON WITH THORLBY (1:5000)**



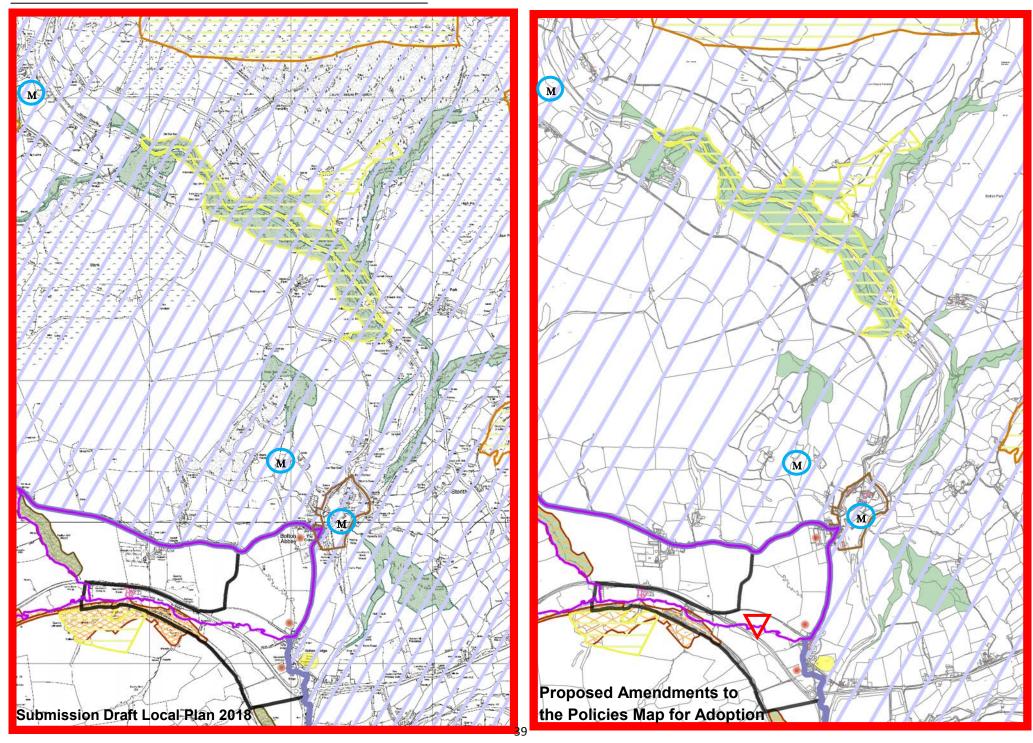
Proposed Amendments to the Policies Map for Adoption

### **INSET MAP No. 23: DRAUGHTON (1:5000)**

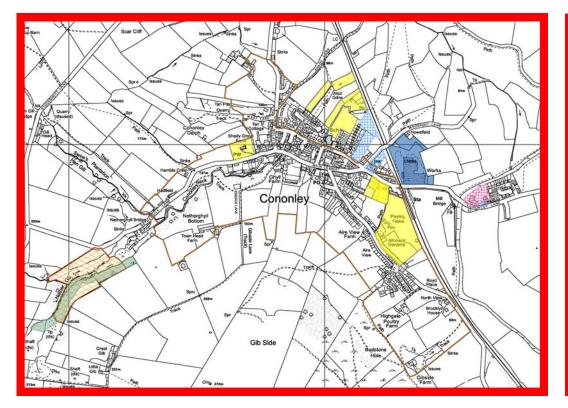


Proposed Amendments to the Policies Map for Adoption

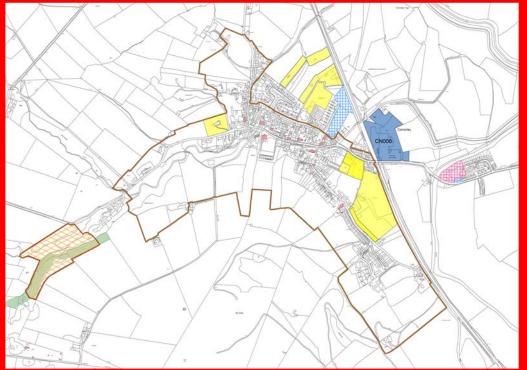
#### INSET MAP No. 24: BOLTON ABBEY (1:23,000)



# **INSET MAP No. 25: CONONLEY (1:7500)**

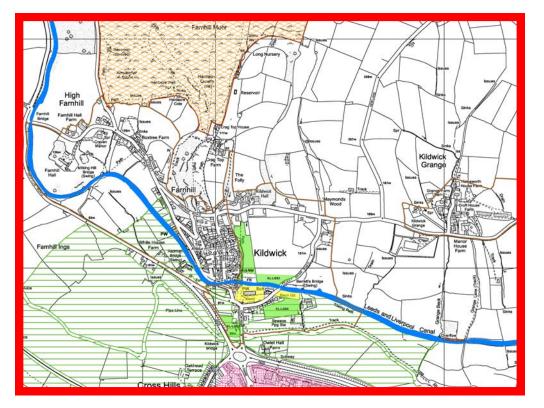


Submission Draft Local Plan 2018



Proposed Amendments to the Policies Map for Adoption

# **INSET MAP No. 26: FARNHILL & KILDWICK (1:7500)**



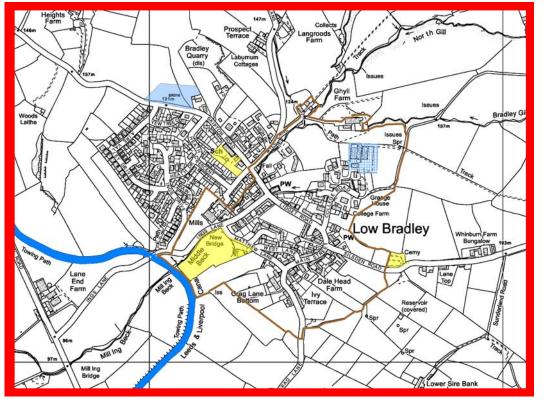


Submission Draft Local Plan 2018

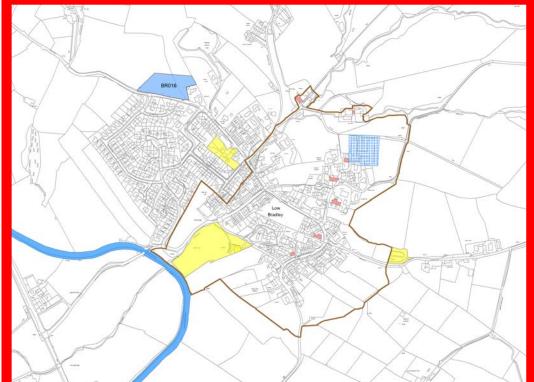
Proposed Amendments to the Policies Map for Adoption

49 of 57

# **INSET MAP No.27: LOW BRADLEY (1:5000)**



Submission Draft Local Plan 2018



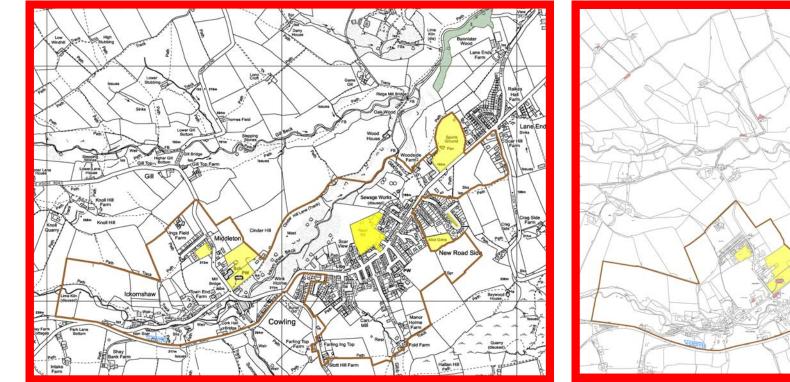
Proposed Amendments to the Policies Map for Adoption

# **INSET MAP No. 28: LOTHERSDALE (1:7500)**

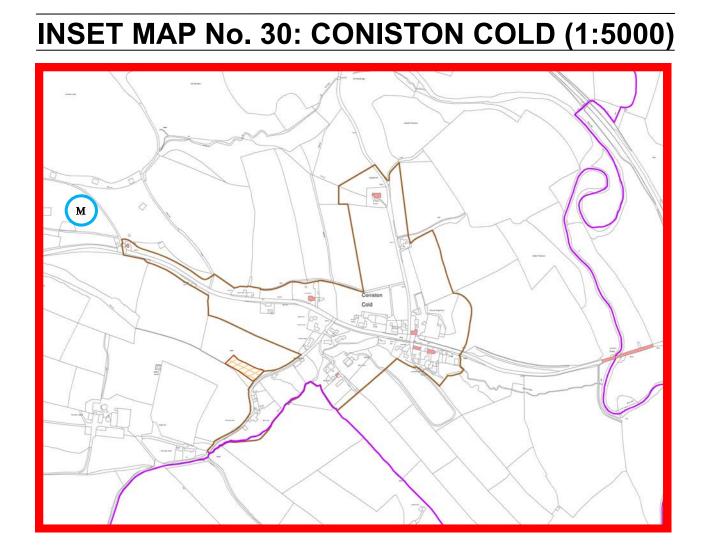


Proposed Amendments to the Policies Map for Adoption

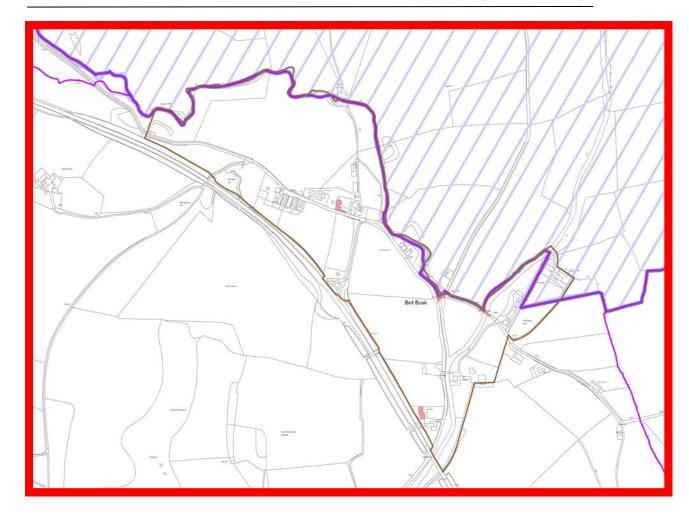
# **INSET MAP No. 29: COWLING (1:7500)**

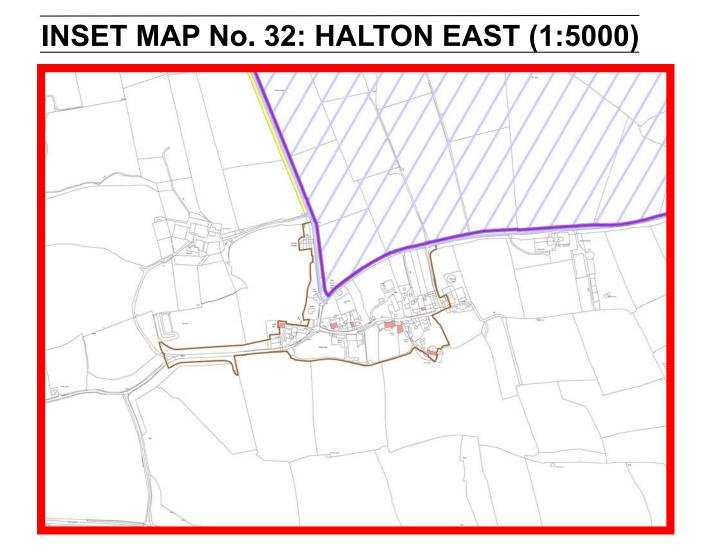


Proposed Amendments to the Policies Map for Adoption



# INSET MAP No. 31: BELL BUSK (1:5000)





### **INSET MAP No. 33: LOWER WESTHOUSE (1:5000)**



48

### **INSET MAP No. 34: TOSSIDE (1:5000)**

